Public Hearing

August 5, 2014

Wood Street/Ashland Avenue
South of US Route 6 (159th Street) to 138th Street
Harvey, Dixmoor & Riverdale

Hosted by: Ingalls Memorial Hospital





Welcome

- Sign in
- Format of Public Hearing
 - Open House Format
 - Question & Answer Forum
 - Present Preferred Alternative
 - Solicit Public Comments







Question & Answer Forum

- Write your questions on the index card provided.
- Index cards will be collected after the presentation.
- Questions will be read by the Moderator and be answered by the Study Team.





Open House

- Preferred Alternative
 - Exhibits
 - Study Documents
- Ask Study Team Members Questions
- Submit an official comment
 - Fill out comment form and place in comment box or,
 - Give a verbal statement to court reporter



Introductions





How are IDOT Projects Organized?

Phase I

Preliminary
Engineering &
Environmental
Studies

Phase II
Contract Plans
and Land
Acquisition

Phase III

Construction

Current Phase

Illinois Jobs Now! Funding







Project Study Limits

- Approximately 3 miles
- South of US 6 (159th St) to 138th St.
- Harvey, Dixmoor and Riverdale
- Mixture of Land Uses (residential, commercial, industrial)





Phase I Study Schedule

PROJECT MILESTONES

Data Collection

Purpose & Need

Alternative Analysis Preferred Alternative



PUBLIC INVOLVEMENT

Design Approval

2012

2013

2014

Public Meeting 1 (April 25, 2012)

CAG 1 (May 23, 2012) CAG 2 (July 10, 2012) Public Meeting 2 (June 19, 2013)

CAG 3 (October 8, 2013) Public Hearing (August 5, 2014)



www.woodstreetstudy.org



Purpose of the Project



Poor Drainage and Limited Curb and Gutter



Mostly 4-lane Road with No Left Turn Lane



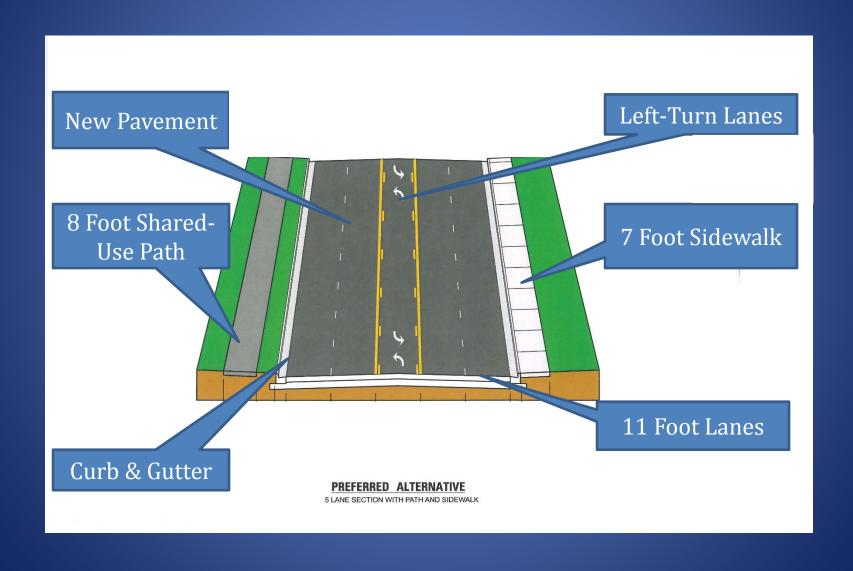
80 Year Old Pavement



Intermittent Sidewalks

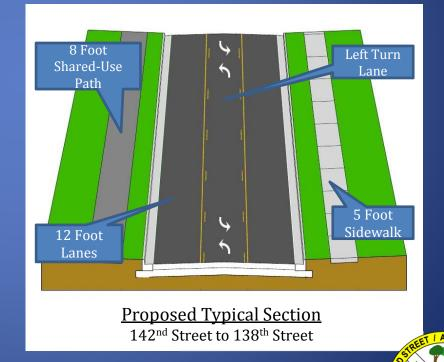








 Realignment of Thornton Road & Bridge Deck Improvements 3-lane Section from 142st Street to 138th Street



www.woodstreetstudy.org

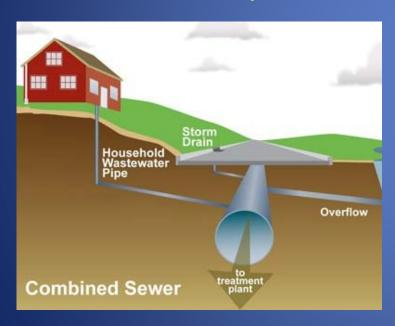


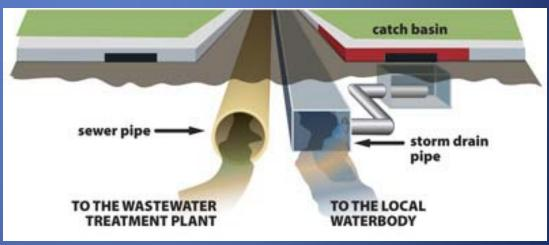
INTERSECTION	EXISTING (YEAR 2011)	NO-BUILD (YEAR 2040)	PREFERRED ALTNERATIVE (YEAR 2040)
US Route 6 (159 th Street)	*	*	*
158 th Street	Α	Α	А
156 th Street	В	В	А
155 th Street	В	В	A
154 th Street	В	В	В
150 th Street	В	В	А
IL 83 (147 th /Sibley Blvd.)	С	С	С
Thornton Road	D	D	С
138 th Street	С	С	В

^{*}No Intersection Improvements are proposed at US Route 6 and Wood Street. The intersection was reconstructed as part of the US 6 improvements in 2011



- Drainage
 - Construct new separate storm sewer
 - Convert the existing combined storm/sanitary sewer to only a sanitary sewer.





Existing





Impacts

- Total ROW
 - ROW 3.655 acres
 - Temporary Easement 2.621 acres
- 48 Parking Spaces
- 174 Trees

No Impacts

- Residential or Commercial Buildings
- Wetlands
- Floodplains
- Threatened or Endangered Species
- Historic Properties
- Forest Preserve District
- Dixmoor Playfield





Land Acquisition

Fee Simple

Acquisition of all rights and interest

Permanent Easement

- Ownership retained by property owner
- IDOT allowed use of property for maintenance

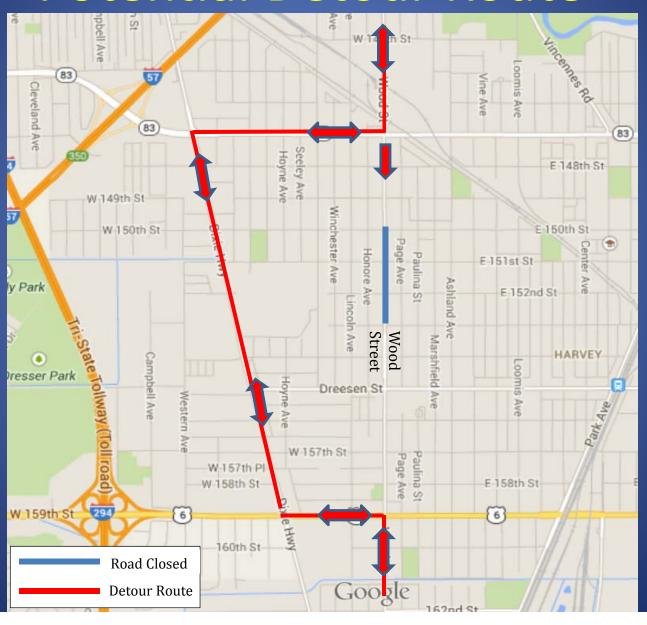
Temporary Easement

- Ownership retained by property owner
- Used for grading only during construction





Potential Detour Route



Project Summary

- Total Construction Cost: \$45 Million, includes \$10 Million Storm Sewer
- Improvements are included in the FY 2015-2020 Proposed Multi-Modal Transportation Program as an Illinois Jobs Now! Project
- Phase I complete by end of 2014, Phase II beginning Early 2015
- Community Support





Question & Answer Forum



- Write your questions on your index card
- Pass index card to center aisle
- Index cards will be read by the moderator and answered by the Study Team



Next Steps

- Submit comments through a comment form or verbal statement to the court reporter tonight or submit online through the website by August 26th or mail to address at bottom of form.
- Address comments
- Finalize Study Report/Environmental Documents
- Complete Phase I design plans
- Phase I Design Approval
- Contract plan preparation and land acquisition (Phase II)
- Construction (Phase III)



