

# **Alternatives Carried** Forward

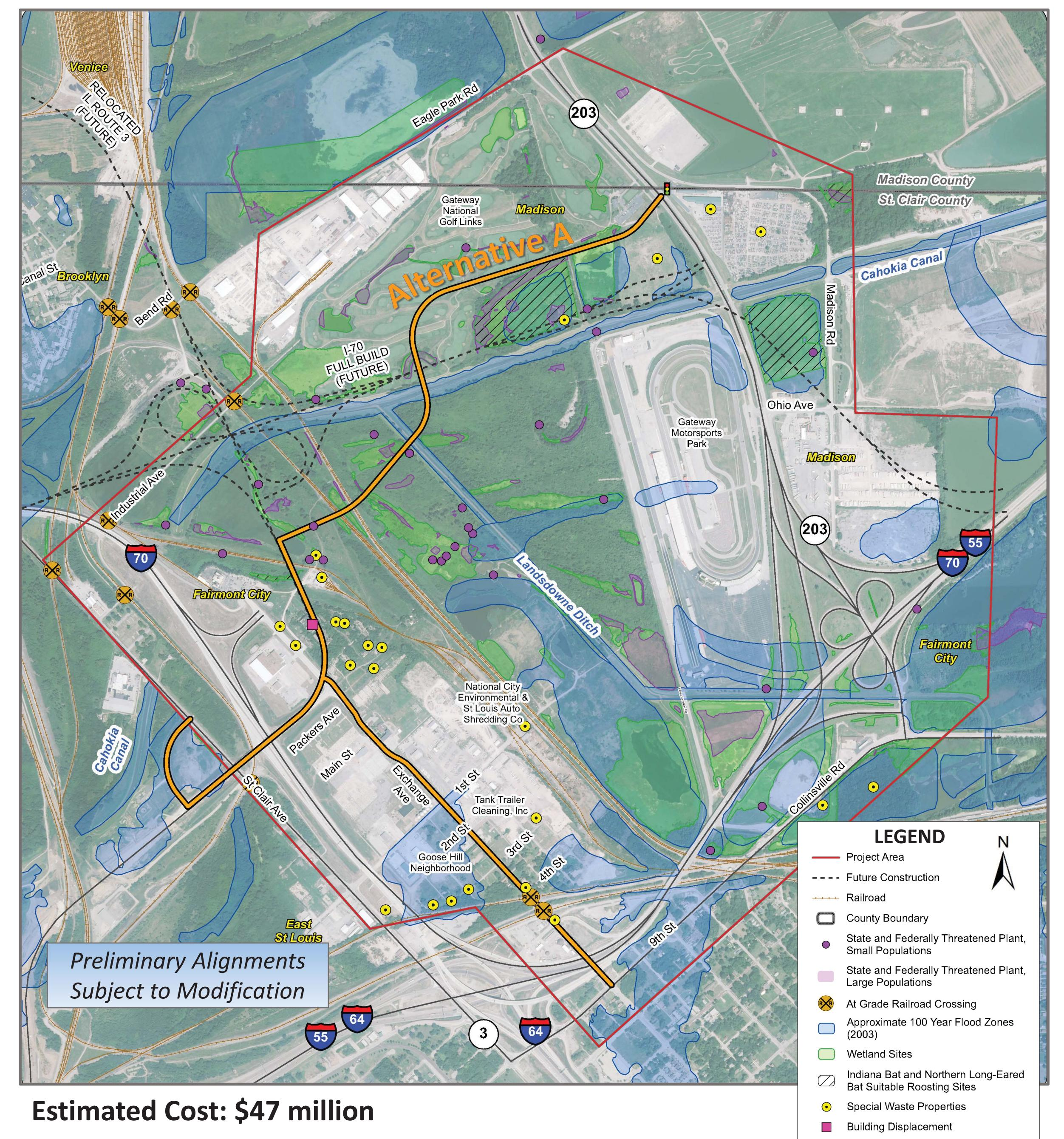
The following Alternatives (A, C, E, and G) have been carried forward for further study since the last public meeting because each has been found to meet the project's Purpose and Need and have passed Environmental and Engineering screenings which considered whether alternatives had disproportionate impacts to key environmental resources or estimated costs. As this study progresses, these alternatives will be further studied and refined. More detailed analysis of their benefits, costs and potential impacts to the natural environment (e.g. wetlands, floodplains) and human environment (e.g. business, residents) will be determined and compared to the No-Build Alternative; and a potential Preferred Alternative will be determined.

# Illinois Route 3 Connector Project





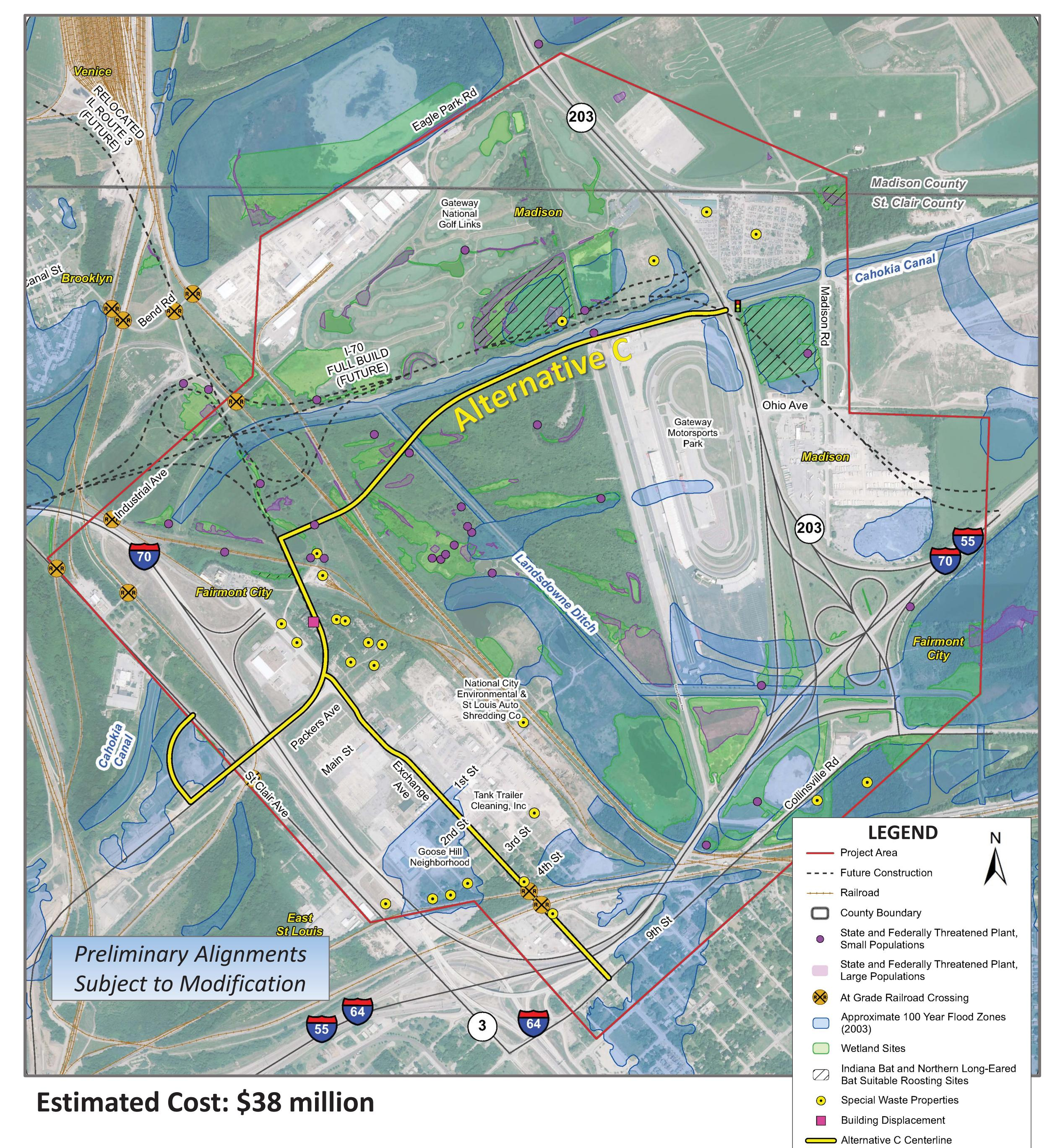
#### **Alternative A** Environmental Resources and Alternative Centerline



- Alternative A Centerline
- Proposed Traffic Signal



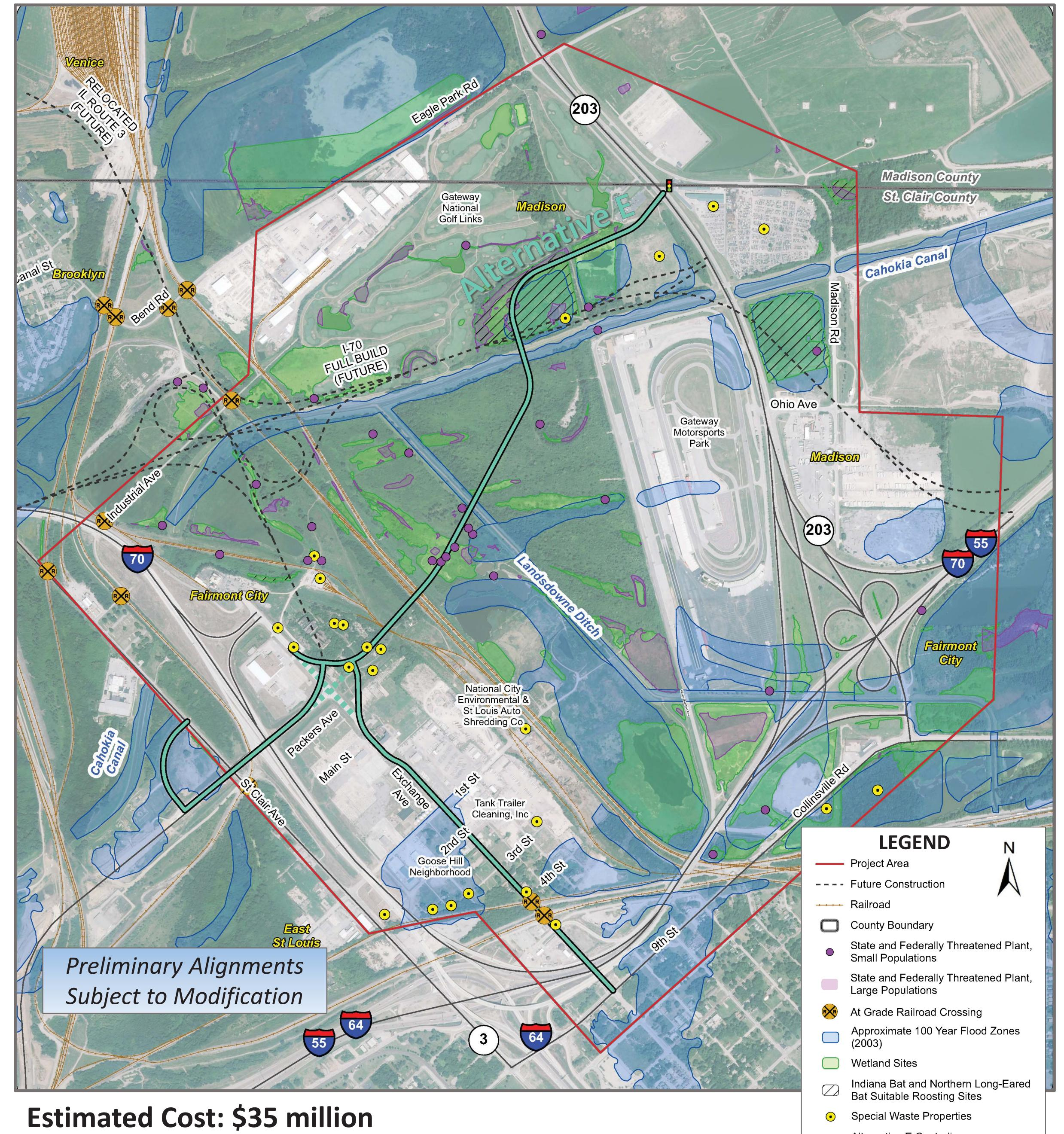
#### **Alternative C** Environmental Resources and Alternative Centerline



Proposed Traffic Signal



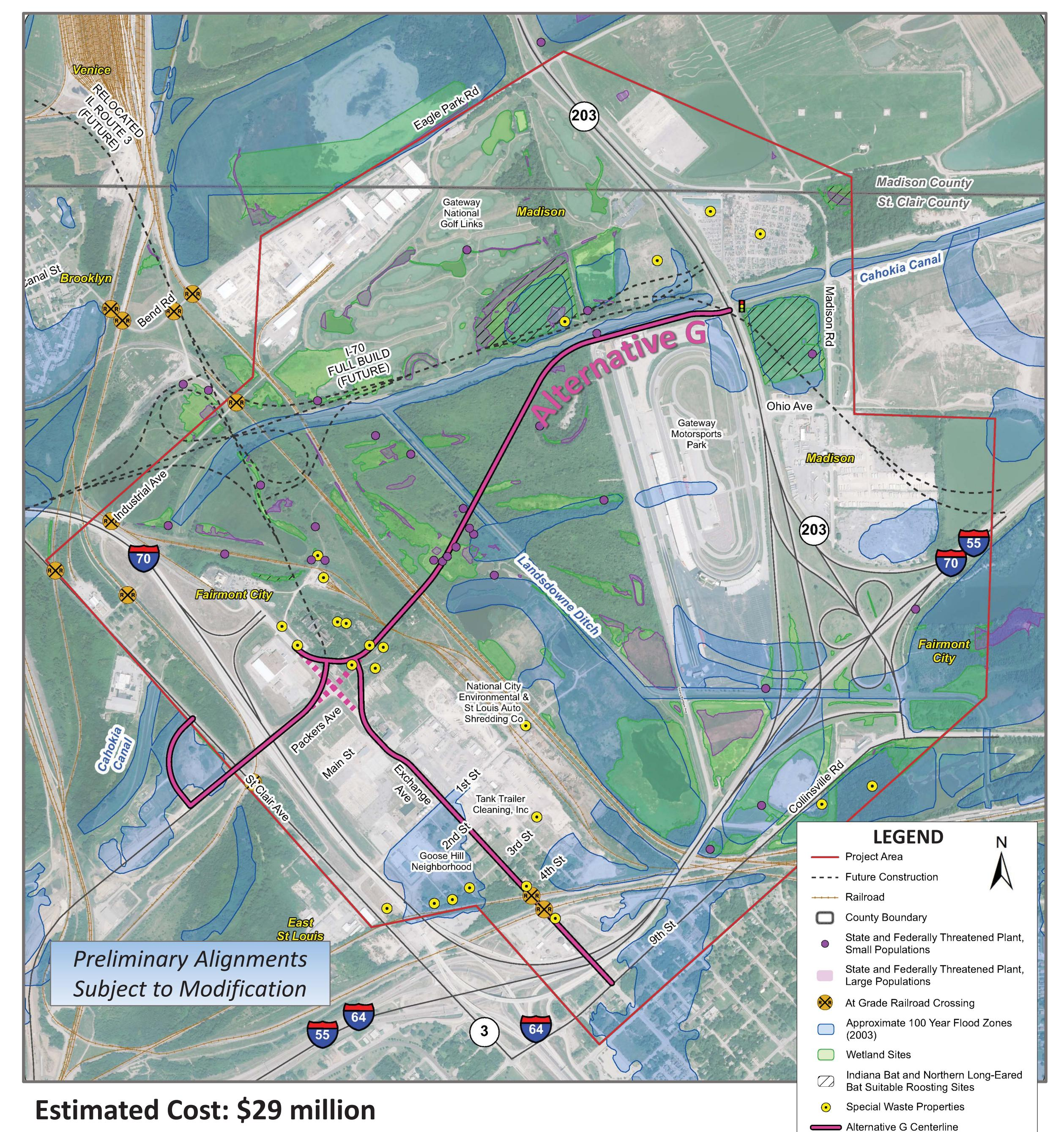
#### **Alternative E** Environmental Resources and Alternative Centerline



- Alternative E Centerline
- Proposed Traffic Signal



#### **Alternative G** Environmental Resources and Alternative Centerline



Proposed Traffic Signal