

# FY 2022 Proposed Highway Improvement Program





















#### **Program Overview**

Each year, the Illinois Department of Transportation (IDOT) develops the Annual Highway Improvement Program. This publication presents a detailed account of the Fiscal Year 2022 highway program element, originally presented in the Fiscal Year 2022-2027 Proposed Highway Improvement Program. It provides a current listing of the projects sorted by district and phase of work to assist stakeholders with planning activities.

The COVID-19 pandemic caused a decrease in the consumption of motor fuel and therefore a significant reduction in the motor fuel revenues deposited into the state's Road and Construction Funds. The decrease was somewhat offset by the federal Coronavirus Response and Relief Supplemental Appropriations Act, of which, \$175.5 million is included in the FY 2022 Annual Highway Improvement Program. The department will monitor the data and make any adjustments to the Annual Highway Improvement Program deemed necessary as actual revenue impacts are realized. The department is committed to the projects identified in the FY 2022-2027 Proposed Highway Improvement Program and this Annual Highway Improvement Program, however – fluctuations in revenues may lead to projects being accomplished later than anticipated.

The Rebuild Illinois capital program passed in June 2019, significantly increased the size of IDOT's highway program. The FY 2022 Annual Highway Improvement Program continues to remain significantly larger than previous years. The FY 2022 Annual Highway Improvement Program provides \$3.32 billion of the \$20.7 billion included for highways in the Fiscal Year 2022-2027 Proposed Highway Improvement Program. Also included are projects totaling \$285 million in appropriation from previous fiscal years that are scheduled to be implemented in FY 2022. As a result, the FY 2022 Highway Improvement Program totals \$3.605 billion. This allows the department to continue to move forward assertively towards meeting the Transportation Asset Management Plan (TAMP) goals and fixing our crumbling state's infrastructure.

FY 2022 ANNUAL HIGHWAY IMPROVEMENT PROGRAM						
NUMBE IMPROVEI		NUMBER OF SAFETY/TRAFFIC IMPROVEMENTS	IN PRUGRAIVI			
1,178	170	84	\$2.354B \$1.251			
HIGHWAY MILES	BRIDGES	LOCATIONS	STATE SYSTEM	LOCAL SYSTEM		

A total of 1,178 miles of highways and 170 bridges will be improved or constructed through the FY 2022 Annual Highway Improvement Program. Safety and traffic improvements are scheduled at 84 locations. The FY 2022 Annual Highway Improvement Program includes \$2.354 billion for projects on the state highway system and \$1.251 billion for projects on the local system.

This year continues the implementation of the federally required TAMP. This means that states are required to consider the life cycle cost of roads and bridges. On August 29, 2019, the Federal Highway Administration determined that IDOT had developed and implemented a fully compliant TAMP. The projects in the FY 2022 State Program of the Annual Highway Improvement Program that improve the condition of pavements and bridges have been selected within the parameters of the TAMP.

Focusing on asset management has allowed IDOT to change from a "worst-first" philosophy to a proactive approach to preserving our assets. The department now performs treatments in all stages of the transportation system's life cycle. Under asset management, the strategy is to develop and implement a data-driven decision process that supports the use of analysis tools and life cycle strategies to reduce the rate of system deterioration as cost effectively as possible. The department will continue to address road and bridge needs to ensure our system is safe but will also spend money on low-cost improvements to preserve those roads and bridges and keep them in acceptable condition longer.

The program priorities are to maintain and preserve our existing roads and bridges, or assets, with a special emphasis on the NHS and structurally deficient bridges on that system. There are more than 7,700 miles of roads and 4,823 bridges (totaling 74,091,328 square feet of deck area) on the NHS.<sup>1</sup> The department's focus on the NHS is due in large part to new federal performance rules that require state departments of transportation to prioritize its condition. New federal performance measures were developed to *"increase the accountability and transparency of the federal-aid highway program and provide for a framework to support improved investment decision making through a focus on performance outcomes for key national transportation goals."*<sup>2</sup>

Asset management is a strategic and systematic process of operating, maintaining, and improving physical assets, with a focus on engineering and economic analysis based upon quality information, to identify a structured sequence of maintenance, preservation, repair, rehabilitation, and replacement actions that will achieve and sustain a desired state of good repair over the life cycle of the assets at minimum practicable cost. (23 U.S.C. 101(a)(2), MAP-21 § 1103)

The additional funding through the Rebuild Illinois capital program, along with the implementation of Transportation Asset Management philosophy, will help to make significant progress in addressing our road and bridge needs in Illinois. However, the state's needs are so significant that even with the additional funding, not all roads and bridges will be able to be addressed in the next six to 10 years.

<sup>&</sup>lt;sup>1</sup> National Highway System Illinois Highway Statistics Sheet 2020

<sup>&</sup>lt;sup>2</sup> <u>https://www.fhwa.dot.gov/tpm/rule.cfm</u>

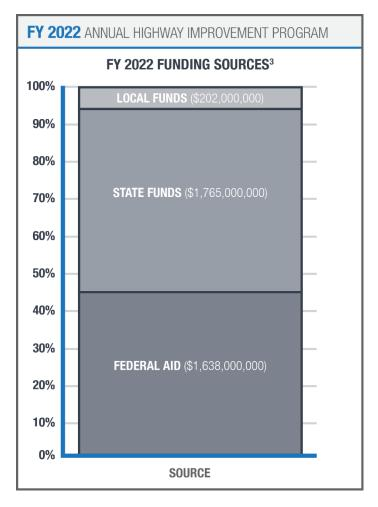
The size of the program is much more significant than previous investments, and the additional funding is being provided by a combination of both bond funds and an increase in motor fuel taxes of \$.19 per gallon, diesel differential increasing \$.05 per gallon, and motor vehicle registrations increased \$50 or \$100 depending on class. Also, beginning July 2021, a 5-year phase-in of the state portion of the sales tax on motor fuels will be deposited to the Road Fund instead of the General Fund.

The chart to the right displays the funding sources for the Annual Highway Improvement Program.

#### State Program

The FY 2022 state program included in the Annual Highway Improvement Program focuses on maintaining and preserving our existing roads and bridges, or assets, with a special emphasis on the NHS and structurally deficient bridges for a total cost of \$2.354 billion. This investment allows for 930 miles of roads to be improved or added to the existing highway system, along with 525,494 square feet of deck area improvements (65 bridges) and 65 intersection and spot improvements.

The department is working to more accurately relate cost associated with preservation and maintenance activities. Through this effort IDOT has the ability to evaluate potential investment strategies and determine how best we can reach the goals outlined in the TAMP. With the additional funding provided in Rebuild Illinois, it is anticipated that the pavement goals will be met or nearly met. However, the rate at which bridges are deteriorating will make it very difficult to meet the bridge targets, even with the additional investment provided by Rebuild Illinois. All pavement and bridge projects included in the state program have been evaluated to ensure they are




programmed for the right treatment at the right time, consistent with the life-cycle planning as described in the TAMP.

<sup>&</sup>lt;sup>3</sup> There are projects totaling \$285 million included in the published FY 2022 program utilizing reappropriations.

#### **Core Work Categories**

The implementation of asset management has necessitated several changes to the FY 2022 state program, as federal asset management rules require that IDOT show a commitment to preserving and maintaining the existing system. The department's focus has been modified to concentrate on five core areas in categorizing projects: road maintenance, bridges, safety/system modernization, system expansion and a system support category which includes assets and activities supporting the transportation network. Much of the funding in the FY 2022 state program will be used to maintain and preserve the state's existing system of roads and bridges as shown in the chart to the right.



The types of work included in the core areas are:

- Roadway Maintenance includes reconstruction, resurfacing, widening and pavement preservation projects.
- **Bridges** consists of bridge replacement and rehabilitation, minor structure repairs and preservation projects. Bridge information will be discussed in terms of square feet of deck area instead of number of bridges.
- Safety/System Modernization consists of projects such as interchange reconstruction, interstate safety projects, and traffic and safety improvements.
- **System Expansion** includes major projects, such as new bridges on new alignment, bridge replacements that increase capacity, additional lanes, new interchanges, and strategic regional arterials.
- **System Support** consists of rest area and weigh station maintenance, miscellaneous districtwide projects, contract maintenance, statewide engineering or other statewide items, such as pavement markings, guardrail delineation, sign truss work and median barriers.

The table below lists the miles of roads and square feet of bridges programmed in the FY 2022 state program for the NHS and non-NHS system.

Table 2. Total Miles and Square Feet of Bridges in the FY 2022 State Program

#### FY 2022 Core Work Categories Programmed Improvements

Roadway Maintenance	
Interstate NHS (miles)	88
Non-Interstate NHS (miles)	226
Non-NHS Marked (miles)	251
Non-NHS Unmarked (miles)	89
<u>Bridges</u>	
Interstate NHS (Sq. Ft.)	118,247
Non-Interstate NHS (Sq. Ft.)	270,343
Non-NHS Marked (Sq. Ft.)	70,030
Non-NHS Unmarked (Sq. Ft.)	65,860
Safety/System Modernization	
Safety/System Modernization Safety Locations (number)	65
	65
Safety Locations (number)	65 8.5
Safety Locations (number) System Expansion	
Safety Locations (number) <u>System Expansion</u> Interstate NHS (miles)	8.5
Safety Locations (number) <u>System Expansion</u> Interstate NHS (miles) Non-Interstate NHS (miles)	8.5 0.57
Safety Locations (number) System Expansion Interstate NHS (miles) Non-Interstate NHS (miles) Non-NHS Marked (miles)	8.5 0.57 0.32
Safety Locations (number) System Expansion Interstate NHS (miles) Non-Interstate NHS (miles) Non-NHS Marked (miles) Non-NHS Unmarked (miles)	8.5 0.57 0.32 1.44

The following notable NHS system projects are included in the Annual Highway Improvement Program:

#### Northern Illinois

- Interchange reconstruction and adding auxiliary lanes on Interstate 55 at Interstate 80 to U.S. 52 (Jefferson Street) in Shorewood at a cost of \$47.5 million;
- Standard overlay, resurfacing and drainage on Interstate 57 south of Interstate 294 (Tri-State Tollway) to Illinois 1 (Halsted Street) in Markham, Posen, Dixmoor, Riverdale, Blue Island, Calumet Park and Chicago at a cost of \$25.0 million;
- Additional lanes, reconstruction, bridge replacement and culvert replacement on Illinois 71 at 0.5 miles east of Illinois 126 to west of Orchard Road west of Oswego in Yorkville and Oswego at a cost of \$37.0 million.

#### Central Illinois

- Standard overlay and resurfacing on Interstate 74 at 0.8 miles east of Morton Avenue to the Woodford County line in Morton at a cost of \$21.0 million;
- Designed overlay, resurfacing and ramp repair on Interstate 474 at Interstate 74 to the Illinois River in Bellevue, Peoria and Bartonville at a cost of \$22.9 million;
- Designed overlay and resurfacing on Interstate 74 at 0.3 miles west of U.S. 150 to the Norfolk and Southern Railroad and at 0.2 miles east of U.S. 150 to the Vermillion River in Tilton at a cost of \$17.65 million;
- Standard overlay, resurfacing, ramp repair, underdrains, bridge painting, bridge repair, bridge joint replacement/repair, bridge deck repairs and drains replacement/repair on Interstate 55, south of the Sangamon/Montgomery line to Brush Creek 0.7 miles south of Illinois 104 in Sangamon and Montgomery Counties at a cost of \$16.6 million;
- Designed overlay and culvert replacement on U.S. 36 at 0.2 miles west of Illinois 32 to the Douglas County line in Moultrie County at a cost of \$10.3 million.

#### Southern Illinois

- Standard overlay and ADA improvements on Illinois 159 at 0.1 miles north of Center Grove Road in Edwardsville to Kinloch Avenue in Collinsville at a cost of \$12.2 million;
- Additional lanes on Interstate 57 at the Middle Fork Big Muddy River north of West Frankfort to 2.5 miles south of Illinois 154 in Franklin County at a cost of \$53.7 million.

Of the 42 NHS bridges programmed, 27 are structurally deficient. Following are a few of the significant NHS bridge projects included in the Annual Highway Improvement Program:

#### Northern Illinois

- New bridge deck, bridge repair, lighting and scour mitigation on U.S. 12 over Santa Fe Drive, S&S Canal, I&M Canal and the ICG Railroad in Willow Springs at a cost of \$22.1 million;
- Bridge replacement, culvert replacement, new median, left turn lanes, curb and gutter, drainage, standard overlay, ADA improvements and widening existing pavement on Illinois 132 west of Sheehan Drive to Munn Road in Lake County at a cost of \$17.1 million.

#### Central Illinois

- Reconstruction, ramp repair, bridge repair, bridge approach roadway, culvert extension and culvert repair on Interstate 57 at the Jefferson County line to 0.7 miles north of Illinois 161 in Marion County at a cost of \$40.5 million;
- Bridge superstructure, ramp repair, bridge deck repairs, bridge repair culvert rehabilitation, culvert repair and rubblization on Interstate 70 at 1 mile east of Interstate 57 interchange to the Cumberland County line in Effingham County at a cost of \$50.0 million.

#### Southern Illinois


• Bridge painting, bridge joint replacement/repair and bridge deck overlay on Interstate 255 at the Jefferson Barracks Bridge in Columbia at a cost of \$18.0 million.

#### Local Program

The FY 2022 Highway Improvement Program includes improvements on local streets and highways using federal funds. A portion of the federal funding is allocated based on population to local agencies throughout the state. The local program included in the FY 2022 Highway Improvement Program provides \$1.251 billion to fund improvements on 248 miles of road and 357,899 square feet of deck area (105 bridges), along with 19 traffic and safety improvements. In addition, \$7 million is included in the program to help local governments upgrade designated truck routes.

Under the current asset management requirements, IDOT is required to report on the condition of the total NHS, regardless of who maintains it. Of the 248 miles of road and 105 bridges programmed, three miles and three bridges are located on the locally owned NHS. The three bridges total 103,859 square feet and are structurally deficient. IDOT will work with its local agency partners to develop a plan to address the maintenance of the locally maintained miles and square feet of bridge deck area to determine how their plans impact IDOT's ability to meet its goals.

The FY 2022 Highway Improvement Program also provides \$75.1 million in state funds to assist local governments that are not listed in this document. These funds are allocated directly to local governments by formula. The breakdown is as follows:



Approximately \$980.9 million of state motor fuel tax funds will be directly distributed to municipalities, counties and townships for administration and the repair of local roads and bridges during FY 2022. This distribution is in addition to the state's \$3.605 billion FY 2022 Annual Highway Improvement Program.

#### GUIDE TO THE LISTING

The projects included in the FY 2022 Annual Highway Improvement Program are grouped by state highway district. Within each district, projects are listed under six headings:

- State Construction
- State Engineering
- State Land Acquisition
- Local Construction
- Local Engineering
- Local Land Acquisition

Individual projects are listed within these six headings in descending route marking order, i.e., Interstate, U.S., Illinois and other. Each project's funding type is identified by eligibility with symbols. The symbols and their funding categories are shown in Table 3. Projects in some categories, such as railroad-highway grade crossing safety and some statewide and districtwide items, will be identified and selected during the fiscal year. A glossary with abbreviations is listed in Table 4.

Published by the Illinois Department of Transportation Springfield, Illinois 62764

#### TABLE 3

#### FY 2022 PROGRAM – PROJECT FUNDING

SYMBOL*	TYPE OF FUNDS
CMAQ	CONGESTION MITIGATION AND AIR QUALITY
DEM	DEMONSTRATION
FL	FEDERAL LANDS
HIP	HIGHWAY INFRASTRUCTURE PROGRAM
HPP	HIGH PRIORITY PROGRAM
HSIP	HIGHWAY SAFETY IMPROVEMENT PROGRAM
HSR	HIGH SPEED RAIL
DFB	DISCRETIONARY FERRY BOAT
NHFP	NATIONAL HIGHWAY FREIGHT PROGRAM
NHPP	NATIONAL HIGHWAY PERFORMANCE PROGRAM
RRS	RAILROAD SAFETY
STP	SURFACE TRANSPORTATION PROGRAM (SURFACE TRANSPORTATION BLOCK GRANT PROGRAM)
ТАР	TRANSPORTATION ALTERNATIVE PROGRAM
S	STATE
L	LOCAL
ОТН	OTHER

\* USED TO IDENTIFY FUNDING ELIGIBILITY FOR INDIVIDUAL PROJECTS

#### TABLE 4

#### GLOSSARY

AVE	Avenue	NE	Northeast
BLKTP	Blacktop	NW	Northwest
BLVD	Boulevard	PE	Preliminary Engineering
BUSN	Business Route	PHASE I	Location Studies
BYPS	Bypass	PHASE II	Plan Preparation
CFA	Chicago Force Account	PKWY	Parkway
СН	County Highway	RD	Road
CL	Corporate Limits	RECONSTN	Reconstruction
СО	County	REHAB	Rehabilitation
CTY	County	ROW	Right of Way
DR	Drive	RR	Railroad
E	East	S	South
EB	Eastbound	SB	Southbound
ECL	East Corporate Limits	SBI	State Bond Issue Route
EXPY	Expressway	SCL	South Corporate Limits
EXT	Extension	SE	Southeast
FR	Frontage Road	SEC	Section
FY	Fiscal Year	ST	Street
HWY	Highway	STR	Structure
I	Interstate Route	SW	Southwest
ILL	Illinois Route	SWCL	Southwest Corporate Limits
INTCHG	Interchange	TR	Township Road
JCT	Junction	TRIB	Tributary
MI	Mile(s)	US	US Route
ML	Mainline	W	West
Ν	North	WB	Westbound
NB	Northbound	WCL	West Corporate Limits
NCL	North Corporate Limits		

## **STATEWIDE**

Sheet 1 of 4

			Sheet 1014
Description	Type Of Funds	Estimated Cost (Dollars)	Project Nbr
CONSTRUCTION PROJECTS			
HIGHWAY SAFETY IMPROVEMENT PROGRAM PROJECTS (LOCAL)	HSIP, S	21,192,000	0-00106-0000
RESERVE FOR EMERGENCIES & OTHER HIGHWAY NEEDS	S	5,000,000	0-00166-0000
STATE PARK PROJECTS	S	5,400,000	0-00222-0000
ECONOMIC DEVELOPMENT PROJECTS (LOCAL)	S	15,000,000	0-00302-0000
CHANGE ORDER RESERVE	S	37,067,000	0-00306-0000
HIGHWAY-RAILROAD CROSSINGS (STATE)	RRS	10,000,000	0-00472-0000
ILLINOIS COMPETITIVE FREIGHT PROGRAM - INTELLIGENT TRUCK PARKING AVAILABILITY INFORMATION SYSTEM	NHFP	3,905,000	0-00532-0000
GUARDRAIL DELINEATION MAINTENANCE	S	175,000	0-00642-0000
PHOTO ENFORCEMENT ACTIVITIES	S	750,000	0-00653-0000
WORK ZONE SAFETY (STATE POLICE HIREBACK)	S	6,500,000	0-00690-0000
HIGHWAY SAFETY IMPROVEMENT PROGRAM PROJECTS	HSIP, S	13,179,000	0-00817-0000
ENHANCEMENT PROJECTS (LOCAL)	TAP, S, L	82,718,000	0-01043-0000
DYNAMIC MESSAGE / ITS MAINTENANCE	S	700,000	0-01112-0000
HIGHWAY-RAILROAD CROSSINGS (LOCAL)	RRS	6,896,000	0-01192-0000
MAJOR BRIDGE PREVENTIVE MAINTENANCE PROGRAM	STP, S	12,000,000	0-01270-0000
ILLINOIS BROADBAND CONNECTIONS PROGRAM	S	700,000	0-01312-0000
HIGHWAY-RAILROAD CROSSING SURFACE IMPROVEMENTS (STATE)	S	2,000,000	0-01331-0000
BRIDGE PAINTING	STP, S	20,000,000	0-01375-0000
FREEWAY SIGN & SIGN TRUSS REPAIR AND REPLACEMENT (COMBINED)	S	8,400,000	0-01460-0000
PAVEMENT MARKING	S	14,400,000	0-01475-0000
TRAFFIC SIGNAL MAST ARM REPLACEMENT	STP, S	2,500,000	0-01494-0000
WEIGH STATIONS	STP, S	2,424,000	0-01527-0000
RAISED PAVEMENT MARKERS	S	5,500,000	0-01732-0000
LOCAL TRUCK ACCESS ROUTE PROGRAM (TARP)	S	7,000,000	0-01742-0000

Sheet 2 of 4

Description	Type Of Funds	Estimated Cost (Dollars)	Project Nbr
CONSTRUCTION PROJECTS (CONTINUED)			
SAFE ROUTES TO SCHOOLS PROGRAM	TAP, L	3,000,000	0-01755-0000
REST AREA IMPROVEMENTS & RENOVATIONS	STP, S	19,000,000	0-01769-0000
MAINTENANCE OF HIGH TENSION MEDIAN CABLE BARRIER	S	1,000,000	0-01872-0000
MISCELLANEOUS TRAFFIC CONTROL	S	350,000	0-01882-0000
VEGETATION CONTROL/EMERALD ASH BORER CONTROL	S	2,500,000	0-02067-0000
HIGH MAST LIGHT TOWER REPLACEMENT	STP, S	1,000,000	0-02084-0000
HOMELAND SECURITY & TRANSPORTATION INFRASTRUCTURE PROTECTION	S	625,000	0-02094-0000
WEIGH IN MOTION DATA COLLECTION	STP, S	1,000,000	0-02114-0000
POLLINATOR HABITAT RESTORATION & PRESERVATION	STP, S	500,000	0-02124-0000
CONTRACT MAINTENANCE	S	44,500,000	0-02176-0000
OUTDOOR ADVERTISING ILLEGAL SIGN REMOVAL	S	1,300,000	0-03525-0000
RAILROAD INTERCONNECT UPGRADES	S	500,000	0-04002-0000
ADDITIONAL LOCAL STATE APPROPRIATION	L	10,089,000	0-05049-0000

Sheet 3 of 4

Description	Type Of Funds	Estimated Cost (Dollars)	Project Nbr
ENGINEERING PROJECTS			
ASBESTOS INSPECTION	S	250,000	0-00015-0000
OPERATIONS VARIOUS CONSULTING TASKS	S	300,000	0-00191-0000
ENVIRONMENTAL SURVEYS FOR LOCAL AGENCIES	S	700,000	0-00192-0000
STATE PARK PROJECTS	S	600,000	0-00221-0000
OUTDOOR ADVERTISING CONTROL CONSULTANT	S	2,000,000	0-00316-0000
HAZARDOUS MATERIAL SURVEYS (PHASE II)	S	6,200,000	0-00370-0000
EQUAL EMPLOYMENT OPPORTUNITY	S	7,000,000	0-00430-0000
NOISE ANALYSIS CONSULTANT	S	100,000	0-00482-0000
LAND ACQUISITION VARIOUS CONSULTING TASKS	S	350,000	0-00511-0000
STIC (STATE TRANSPORTATION INNOVATION COUNCIL) INCENTIVE PROGRAM	OTH, S	125,000	0-00521-0000
AERIAL SURVEYS	S	325,000	0-00610-0000
VARIOUS ENGINEERING TASKS IN CENTRAL OFFICE	S	1,125,000	0-00706-0000
HIGHWAY SAFETY ENGINEERING	HSIP, S	2,000,000	0-00726-0000
BLR&S MANUAL UPDATE & VARIOUS ENGINEERING TASKS	S	500,000	0-01042-0000
ENGINEERING SERVICES FOR BUREAU OF RESEARCH	S	750,000	0-01091-0000
BIOLOGICAL & AGRICULTURAL SURVEYS	S	1,700,000	0-01122-0000
ARCHAEOLOGICAL & HISTORICAL SURVEYS	S	3,400,000	0-01132-0000
HAZARDOUS MATERIAL STUDIES (PHASE I)	S	2,740,000	0-01142-0000
WETLAND SURVEYS	S	1,700,000	0-01152-0000
WETLAND MONITORING	S	250,000	0-01162-0000
BRIDGE PAINTING ENGINEERING	S	1,800,000	0-01171-0000
BRIDGE FABRICATION INSPECTION	S	500,000	0-01182-0000
BRIDGE PROJECTS MISCELLANEOUS (P.E. II)	S	5,000,000	0-01262-0000
UNDERWATER DIVING	S	500,000	0-01526-0000

Sheet 4 of 4

Description	Type Of Funds	Estimated Cost (Dollars)	Project Nbr
ENGINEERING PROJECTS (CONTINUED)			
DOWNSTATE SIGNAL COORDINATION & TIMING	S	500,000	0-01722-0000
SIGN TRUSS INSPECTION	S	500,000	0-01802-0000
ARCHAEOLOGICAL SURVEYS FOR LOCAL AGENCIES	S	1,700,000	0-01916-0000
PAVEMENT TESTING, ENGINEERING EVALUATIONS & PERFORMANCE MONITORING	S	900,000	0-02233-0000
CENTRAL MATERIALS TESTING & ENGINEERING SERVICES	S	500,000	0-03512-0000

## REGION 1 DISTRICT 1

#### District 1

Route/ City County Location	Of	Estimated Cost (Dollars)	Type of Work / TAMP	Project Nbr
--------------------------------	----	--------------------------------	---------------------	-------------

#### STATE CONSTRUCTION PROJECTS

Interstates

I 55 (NORTHBOUND) ROMEOVILLE CHANNAHON SHOREWOOD JOLIET	WILL	S OF I-80 TO S OF WEBER RD (NB)	HIP	25,885,000	DESIGNED OVERLAY RESURFACING (INT-2ND) DRAINAGE 13.45 Miles REHABILITATION - PAVEMENTS	1-79525-0010
I 55 (SOUTHBOUND) SHOREWOOD JOLIET CHANNAHON ROMEOVILLE	WILL	S OF I-80 TO S OF WEBER RD (SB)	HIP	25,885,000	DESIGNED OVERLAY RESURFACING (INT-2ND) DRAINAGE 13.45 Miles	1-80297-0010
					<b>REHABILITATION - PAVEMENTS</b>	]
I 55 SHOREWOOD	WILL	I-80 TO US 52 (JEFFERSON ST)	NHPP, S	36,600,000	ADD AUXILIARY LANES	1-79967-0000
SHOKEWOOD					INITIAL CONSTRUCTION - PAVE	MENTS
I 55 SHOREWOOD	WILL	I-80 TO US 52 (JEFFERSON ST)	NHPP, S, L	10,899,000	INTERCHANGE RECONSTRUCTION	1-79967-0010
					<b>RECONSTRUCTION - PAVEMEN</b>	TS
I 55 SHOREWOOD	WILL	I-80 TO US 52 (JEFFERSON ST)	BI, S	14,875,000	INTERCHANGE RECONSTRUCTION	1-79967-2010
					<b>RECONSTRUCTION - PAVEMEN</b>	TS
I 55 JOLIET	WILL	AT BLACK RD (Bridges: 099-0209)	NHPP, S	900,000	BRIDGE DECK OVERLAY BRIDGE JOINT REPLACE/REPAIR PRESERVATION - BRIDGES	1-80595-0090

Page 1 - 2

District 1

Devite/			Туре	Estimated		
Route/ City	County	Location	Of Funds	Cost (Dollars)	Type of Work / TAMP	Project Nbr
I 55 STEVENSON EXPWY WOODRIDGE WILLOWBROOK BURR RIDGE DARIEN COUNTRYSIDE INDIAN HEAD PARK JOLIET BOLINGBROOK ROMEOVILLE	WILL DUPAGE COOK	WEBER RD TO WILLOW SPRINGS RD	NHPP, S	2,000,000	CRACK & JOINT SEALING	1-80610-0000
					PRESERVATION - PAVEMENTS	
I 55 BOLINGBROOK	WILL	AT ILL 53 (Bridges: 099-0260)	NHPP, S	9,513,000	BRIDGE NEW DECK BRIDGE SUBSTRUCTURE LIGHTING REHABILITATION - BRIDGES	1-77634-1000
I 55 BOLINGBROOK	WILL	AT JOLIET RD EXIT (Bridges: 099-0028)	NHPP, S	9,184,000	BRIDGE NEW DECK BRIDGE SUBSTRUCTURE LIGHTING REHABILITATION - BRIDGES	1-77634-0000
57	СООК	AT CN RR (Bridges: 016-0048, 016-0049)	NHPP, S	2,600,000	BRIDGE DECK OVERLAY BRIDGE JOINT REPLACE/REPAIR PRESERVATION - BRIDGES	1-80595-0060
I 57 COUNTRY CLUB HILLS	СООК	AT I-80 (Bridges: 016-0052, 016-0053, 016-2026, 016-2027)	NHPP, S	2,200,000	BRIDGE DECK OVERLAY BRIDGE JOINT REPLACE/REPAIR PRESERVATION - BRIDGES	1-80580-1000
I 57	СООК	TORRENCE AVE TO IL/IN STATE LINE	S	1,143,000	PATCHING REHABILITATION - PAVEMENTS	1-80928-0000
I 57 DIXMOOR RIVERDALE BLUE ISLAND CALUMET PARK CHICAGO MARKHAM POSEN	СООК	S OF I-294 (TRI-STATE TOLLWAY) TO ILL 1 (HALSTED ST)	NHPP, S	25,000,000	STANDARD OVERLAY RESURFACING (INT-2ND) DRAINAGE 8.06 Miles	1-79527-0000

**REHABILITATION - PAVEMENTS** 

Page 1 - 3

**District 1** 

Route/ City	County	Location	Type Of Funds	Estimated Cost (Dollars)	Type of Work / TAMP	Project Nbr
I 57 POSEN BLUE ISLAND MARKHAM	СООК	S OF I-294 (TRI-STATE TOLLWAY) TO ILL 1 (HALSTED ST) (Bridges: 016-0062, 016-0063, 016-0064, 016-0065, 016-0066, 016-0067, 016-1251, 016-1252)	NHPP, S	480,000	BRIDGE DECK SEALING	1-79527-1000
					PRESERVATION - BRIDGES	
I 57 CALUMET PARK	СООК	AT 127TH ST (Bridges: 016-0909)	NHPP, S	1,000,000	BRIDGE DECK OVERLAY BRIDGE JOINT REPLACE/REPAIR PRESERVATION - BRIDGES	1-79750-1000
I 80 MINOOKA	WILL GRUNDY KENDALL	RIDGE RD TO RIVER RD	NHPP, S	5,000,000	SHOULDER RECONSTRUCTION	1-77247-1100
					MAINTENANCE - PAVEMENTS	
I 80	WILL	AT SHEPLEY RD (Bridges: 099-0179)	NHPP, S	5,000,000	BRIDGE REPLACEMENT	1-77247-1200
					RECONSTRUCTION - BRIDGES	
I 90 I 94 KENNEDY EXPWY CHICAGO	СООК	AT IL 19 (IRVING PARK RD) - PIDGEON ABATEMENT (Bridges: 016-0115, 016-0116)	S	500,000	MISCELLANEOUS	1-88561-0000
					MAINTENANCE - PAVEMENTS	
I 90 I 94 DAN RYAN EXPWY CHICAGO	СООК	AT VARIOUS LOCATIONS (Bridges: 016-1047, 016-1112, 016-1113, 016-1117)	S	641,000	BRIDGE REPAIR	1-80295-0000
					MAINTENANCE - BRIDGES	
I 90 KENNEDY EXPWY CHICAGO	СООК	OVER CTA & JEFFERSON PARK (Bridges: 016-0515)	S	250,000	BRIDGE REPAIR MISCELLANEOUS RR FLAGGER MAINTENANCE - BRIDGES	1-80845-0000

Page 1-4

District 1

Route/ City	County	Location	Type Of Funds	Estimated Cost (Dollars)	Type of Work / TAMP	Project Nbr
I 94 EDENS EXPWY SKOKIE	СООК	AT OLD ORCHARD RD (Bridges: 016-0823, 016-3212, 016-3211)	NHPP, S	7,626,000	BRIDGE SUPERSTRUCTURE DRAINAGE BRIDGE DECK OVERLAY BRIDGE REPAIR BRIDGE DECK REPAIRS BRIDGE REMOVAL/DEMOLITION ADA IMPROVEMENTS RETAINING WALL REHABILITATION - BRIDGES	1-75898-0200
I 94 EDENS EXPWY CHICAGO	СООК	AT US 14 (PETERSEN AVE) (Bridges: 016-0364)	NHPP, S	1,500,000	BRIDGE DECK OVERLAY BRIDGE JOINT REPLACE/REPAIR PRESERVATION - BRIDGES	1-80595-0170
LK GROVE VILLAGE	СООК	RAMPS (NB) TO BIESTERFIELD RD OVER I-290 MAINTENANCE DR (Bridges: 016-2595)	NHPP, S	550,000	BRIDGE DECK OVERLAY BRIDGE JOINT REPLACE/REPAIR PRESERVATION - BRIDGES	1-80595-0190
US 6 ILL 83 TORRENCE AVE LANSING	СООК	AT 167TH/170TH ST	hsip, s, l	856,000	LEFT TURN LANES TRAF SIGNAL MODERNIZATION ADA IMPROVEMENTS MISCELLANEOUS IMPROVEME	
US 12 US 20 US 45 LA GRANGE RD WILLOW SPRINGS	СООК	OVER SANTA FE DR, S & S CANAL, IM CANAL & ICG RR (Bridges: 016-2467, 016-2468)	NHPP, S	22,100,000	BRIDGE NEW DECK BRIDGE REPAIR LIGHTING SCOUR MITIGATION REHABILITATION - BRIDGES	1-79430-0000
US 12 US 20 US 45 LA GRANGE RD WILLOW SPRINGS	СООК	OVER SANTA FE DR, S & S CANAL, IM CANAL & ICG RR (Bridges: 016-2467, 016-2468)	S	800,000	RR FLAGGER	1-79430-0600

**REHABILITATION - BRIDGES** 

Page 1-5

District 1

Route/ City	County	Location	Type Of Funds	Estimated Cost (Dollars)	Type of Work / TAMP	Project Nbr
US 12 US 20 US 41 95TH ST CHICAGO	СООК	I-94 (DAN RYAN EXPY) TO I-90 (CHICAGO SKYWAY)	NHPP, S	2,800,000	SMART OVERLAY 5.29 Miles	1-80587-0000
					PRESERVATION - PAVEMENTS	
US 14 WOODSTOCK	MCHENRY	W OF HARTLAND RD TO E OF ILL 47	NHPP, S	3,330,000	SMART OVERLAY 6.32 Miles	1-80606-0000
					PRESERVATION - PAVEMENTS	]
US 14 NORTHWEST HWY CRYSTAL LAKE	MCHENRY	CRYSTAL LAKE AVE TO TECKLER BLVD	NHPP, S	1,720,000	SMART OVERLAY 1.65 Miles	1-80518-0000
					PRESERVATION - PAVEMENTS	]
US 14 NORTHWEST HWY CRYSTAL LAKE	MCHENRY	E OF TECKLER RD TO PINGREE RD	NHPP, S	1,300,000	SMART OVERLAY 1.13 Miles	1-80605-0000
					PRESERVATION - PAVEMENTS	
US 14 NORTHWEST HWY DES PLAINES	СООК	W OF NICHOLAS DR TO WESTERN AVE	STP, S	2,825,000	DESIGNED OVERLAY STORM SEWER (NEW) RETAINING WALL ADA IMPROVEMENTS 0.56 Miles	1-78660-3000
					REHABILITATION - PAVEMENTS	
US 14 MINER ST DES PLAINES	СООК	AT DES PLAINES RIVER (Bridges: 016-0238)	STP, S	700,000	BRIDGE DECK OVERLAY BRIDGE JOINT REPLACE/REPAIR PRESERVATION - BRIDGES	1-80595-0120
US 14 PETERSON AVE CHICAGO	СООК	US 41 TO RIDGE AVE	NHPP, S	2,247,000	SMART OVERLAY ADA IMPROVEMENTS 1.81 Miles	1-80517-0000
					PRESERVATION - PAVEMENTS	
US 20 GRANT HWY HAMPSHIRE	KANE	MCHENRY CO LINE TO I-90 (JANE ADDAMS MEMORIAL TOLLWAY)	NHPP, S	350,000	SMART OVERLAY DRAINAGE 0.98 Miles	1-80519-0000
					PRESERVATION - PAVEMENTS	

District 1

Route/ City	County	Location	Type Of Funds	Estimated Cost (Dollars)	Type of Work / TAMP	Project Nbr
US 20 LAKE ST HANOVER PARK PINGREE GROVE ELGIN BARTLETT STREAMWOOD	KANE COOK DUPAGE	ILL 47 TO ONTARIOVILLE RD	HSIP, S	224,000	TRAF SIGNAL INSTALLATION GUARDRAIL END-SECT REPL	1-80241-0000
					MISCELLANEOUS IMPROVEME	NTS
US 30 LINCOLN HWY FORD HEIGHTS CHICAGO HEIGHTS	СООК	LOWE AVE TO E OF IL 394	NHPP, S	4,225,000	STANDARD OVERLAY ADA IMPROVEMENTS 2.95 Miles	1-78230-0000
					PRESERVATION - PAVEMENTS	]
US 41 SKOKIE HWY WADSWORTH GURNEE LAKE FOREST	LAKE	N OF ILL 173 TO S OF W WESTLEIGH RD (Bridges: 049-0228, 049-0575, 049-2015, 049-2016)	NHPP, S	2,831,000	CULVERT REHABILITATION CULVERT REMOVAL DRAINAGE	1-77722-0000
LARETOREST					MISCELLANEOUS IMPROVEME	NTS
US 41 SKOKIE HWY WADSWORTH	LAKE	AT MILL CREEK (Bridges: 049-0028)	NHPP, S	550,000	BRIDGE DECK OVERLAY BRIDGE JOINT REPLACE/REPAIR	1-80595-0180
					PRESERVATION - BRIDGES	
US 41 SKOKIE HWY GURNEE	LAKE	AT STEARNS SCHOOL RD	HSIP, S	2,800,000	TURNING LANES	1-80318-0000
					MISCELLANEOUS IMPROVEME	NTS
US 41 SKOKIE HWY GURNEE	LAKE	ILL 21 (RIVERSIDE DR) TO DORCHESTER AVE	NHPP, S	1,894,000	SMART OVERLAY 2.42 Miles	1-80523-0000
					PRESERVATION - PAVEMENTS	]
US 41 SKOKIE HWY PARK CITY	LAKE	AT WASHINGTON ST (Bridges: 049-0016)	NHPP, S	500,000	BRIDGE DECK OVERLAY	1-78405-1000
					PRESERVATION - BRIDGES	
US 41 SKOKIE HWY LAKE BLUFF	LAKE	AT ILL 176 (ROCKLAND RD) (PS #37)	NHPP, S	7,300,000	PUMP STATION STORM SEWER (NEW) ADA IMPROVEMENTS RR FLAGGER	1-72611-0100

District 1

		District				
Route/ City	County	Location	Type Of Funds	Estimated Cost (Dollars)	Type of Work / TAMP	Project Nbr
US 41 FOSTER AVE CHICAGO	СООК	ASHLAND AVE TO US 41 (LAKE SHORE DR)	STP, S	645,000	SMART OVERLAY ADA IMPROVEMENTS 1.01 Miles	1-80522-0000
					PRESERVATION - PAVEMENTS	
Illinois Routes						
ILL 7 RENWICK RD LOCKPORT	WILL	OVER EJ & E RR (Bridges: 099-0274)	NHPP, S	700,000	BRIDGE DECK OVERLAY BRIDGE JOINT REPLACE/REPAIR PRESERVATION - BRIDGES	1-80595-0200
ILL 19 IRVING PARK RD ELGIN STREAMWOOD	COOK KANE	ILL 25 (LIBERTY ST) TO ILL 59	STP, S	1,662,000	STANDARD OVERLAY ADA IMPROVEMENTS 3.64 Miles	1-78515-0000
STREAMWOOD					<b>REHABILITATION - PAVEMENTS</b>	
ILL 25 BROADWAY ST AURORA MONTGOMERY	KANE	HAZEL AVE TO KENDALL CO LINE	STP, S	1,550,000	STANDARD OVERLAY MILLED RUMBLE STRIP 1.70 Miles	1-79826-0000
MONTGOMERT					REHABILITATION - PAVEMENTS	
ILL 31 RICHMOND RD MC HENRY RINGWOOD	MCHENRY	DIAMONDS DR TO MCCULLUM LAKE RD	NHPP, S	1,200,000	SMART OVERLAY 1.12 Miles	1-80603-0000
KINGWOOD					PRESERVATION - PAVEMENTS	]
ILL 31 LA FOX ST SOUTH ELGIN	KANE	DITCH 2.3 MI S OF US 20 (Bridges: 045-0218)	STP, S	1,136,000	CULVERT REPLACEMENT ADA IMPROVEMENTS	1-78886-0000
OCOTTLECIN					MISCELLANEOUS IMPROVEME	NTS
ILL 43 WAUKEGAN RD NORTHBROOK NORTHFIELD	СООК	LAKE-COOK RD TO S OF AMMER RD	NHPP, S	4,353,000	SMART OVERLAY ADA IMPROVEMENTS	1-80544-0000
GLENVIEW DEERFIELD						1
						1

PRESERVATION - PAVEMENTS

District 1

Route/ City	County	Location	Type Of Funds	Estimated Cost (Dollars)	Type of Work / TAMP	Project Nbr
ILL 43 HARLEM AVE FOREST PARK RIVER FOREST NORTH RIVERSIDE CHICAGO BERWYN OAK PARK	СООК	ILL 64 (NORTH AVE) TO 26TH ST	NHPP, S	2,400,000	DESIGNED OVERLAY 4.56 Miles	1-80902-0000
ILL 43 HARLEM AVE BRIDGEVIEW WORTH CHICAGO CHICAGO RIDGE BEDFORD PARK	СООК	S OF 62ND ST TO 111TH ST	NHPP, S	5,599,000	REHABILITATION - PAVEMENTS SMART OVERLAY ADA IMPROVEMENTS 6.30 Miles	1-80546-0000
ILL 47 MAIN ST HEBRON WOODSTOCK	MCHENRY	WARE RD TO S OF ILL 173	NHPP, S	2,666,000	PRESERVATION - PAVEMENTS SMART OVERLAY 9.07 Miles	1-80527-0000
ILL 47 LILY LAKE	KANE	BURLINGTON RD TO ILL 64 (NORTH AVE)	NHPP, S	1,200,000	PRESERVATION - PAVEMENTS SMART OVERLAY 3.30 Miles PRESERVATION - PAVEMENTS	1-80614-0000
ILL 50 CICERO AVE RICHTON PARK	СООК	AT STEGER RD	HSIP, S, L	1,148,000	TURNING LANES TRAF SIGNAL INSTALLATION LIGHTING MISCELLANEOUS IMPROVEME	1-79179-0000
ILL 53 BOLINGBROOK DR BOLINGBROOK	WILL	DUPAGE CO LINE TO I-55	NHPP, S	2,762,000	SMART OVERLAY ADA IMPROVEMENTS 2.98 Miles	1-80529-0000
ILL 53 INDEPENDENCE BLVD ROMEOVILLE	WILL	135TH ST/ROMEO RD TO LEWIS UNIVERSITY ENTRANCE	NHPP, S	2,550,000	PRESERVATION - PAVEMENTS SMART OVERLAY 2.09 Miles	1-80607-0000
ILL 56 BUTTERFIELD RD DOWNERS GROVE	DUPAGE	AT I-355 (Bridges: 022-0220)	NHPP, S	3,100,000	PRESERVATION - PAVEMENTS BRIDGE DECK OVERLAY BRIDGE JOINT REPLACE/REPAIR PRESERVATION - BRIDGES	1-80595-0130

District 1

Route/ City	County	Location	Type Of Funds	Estimated Cost (Dollars)	Type of Work / TAMP	Project Nbr
ILL 58 SUMMIT ST ELGIN HOFFMAN ESTATES	СООК	E OF KANE CO LINE TO ILL 59 (SUTTON RD)	STP, S	2,500,000	STANDARD OVERLAY ADA IMPROVEMENTS 3.43 Miles	1-79497-0000
					<b>REHABILITATION - PAVEMENTS</b>	
ILL 59 SUTTON RD BARTLETT	СООК	AT W BARTLETT RD	CMAQ, S, L	2,600,000	CHANNELIZATION TRAF SIGNAL MODERNIZATION ADA IMPROVEMENTS	1-78285-1000
					MISCELLANEOUS IMPROVEME	NTS
ILL 59 NELTNOR BLVD WEST CHICAGO	DUPAGE	FOREST AVE TO GLEN AVE	NHPP, S, L	1,201,000	RETAINING WALL	1-79968-0000
					MISCELLANEOUS IMPROVEME	NTS
ILL 59 WEST CHICAGO	DUPAGE	AT GARY'S MILL RD	HSIP, S, L	750,000	TRAF SIGNAL INSTALLATION CHANNELIZATION	1-79652-0000
					MISCELLANEOUS IMPROVEME	NTS
ILL 60 TOWNLINE RD VERNON HILLS METTAWA	LAKE	W OF DES PLAINES RIVER TO RIVERWOODS RD	NHPP, S	2,459,000	DESIGNED OVERLAY PATCHING ADA IMPROVEMENTS 1.74 Miles	1-80895-0000
					REHABILITATION - PAVEMENTS	
ILL 64 NORTH AVE LOMBARD	DUPAGE	AT I-355 (Bridges: 022-0221)	NHPP, S	2,200,000	BRIDGE DECK OVERLAY BRIDGE JOINT REPLACE/REPAIR	1-80595-0140
					PRESERVATION - BRIDGES	
ILL 72 OAK KNOLL DR HAMPSHIRE	KANE	AT STATE ST / GETZELMAN RD (Bridges: 045-0240, 045-6032)	NHPP, S, L	4,572,000	INTERSECTION RECONSTN DRAINAGE ADA IMPROVEMENTS CULVERT REPLACEMENT CULVERT (NEW)	1-76739-1000
					MISCELLANEOUS IMPROVEME	NTS
ILL 83 ILL 137 BARRON BLVD	LAKE	ILL 120 (BELVIDERE RD) TO ILL 137 & AT ATKINSON RD (STAGE 1B)	NHPP, STP, S	4,800,000	NEW CONSTRUCTION 1.14 Miles	1-75972-0000
GRAYSLAKE						

**INITIAL CONSTRUCTION - PAVEMENTS** 

District 1

Route/ City	County	Location	Type Of Funds	Estimated Cost (Dollars)	Type of Work / TAMP	Project Nbr
ILL 83 ILL 137 BARRON BLVD GRAYSLAKE	LAKE	ILL 120 (BELVIDERE RD) TO ILL 137 & AT ATKINSON RD (STAGE 1B)	NHPP, STP, S, L	6,700,000	INTERSECTION RECONSTN RECONSTRUCTION ADA IMPROVEMENTS RR FLAGGER 1.14 Miles	1-75972-0100
					MISCELLANEOUS IMPROVEME	NTS
ILL 83 BARRON BLVD GRAYSLAKE	LAKE	ILL 120 (BELVIDERE RD) TO ILL 137 & AT ATKINSON RD	S	900,000	RR FLAGGER	1-75972-0110
					MISCELLANEOUS IMPROVEME	NTS
ILL 83 BARRON BLVD GRAYSLAKE	LAKE	ILL 120 (BELVIDERE RD) TO ILL 137 & AT ATKINSON RD (STAGE 1B)	S	500,000	UTILITY ADJUSTMENT	1-75972-0150
ORATOLARE					MISCELLANEOUS IMPROVEME	NTS
ILL 83 IVANHOE RD MUNDELEIN	LAKE	ILL 60 TO WINCHESTER RD	NHPP, S	860,000	SMART OVERLAY 1.53 Miles	1-80602-0000
MONDELEIN					PRESERVATION - PAVEMENTS	]
ILL 83 ELMHURST RD PROSPECT HEIGHTS MOUNT PROSPECT DES PLAINES	СООК	N OF ILL 58 (GOLF RD) TO OAKTON ST	NHPP, S	1,921,000	SMART OVERLAY ADA IMPROVEMENTS 1.82 Miles	1-80530-0000
DES PLAINES					PRESERVATION - PAVEMENTS	]
ILL 83 KINGERY HWY	DUPAGE	AT BLUFF RD	HSIP, S, L	600,000	TRAF SIGNAL MODERNIZATION MEDIAN BARRIER	
					MISCELLANEOUS IMPROVEME	NTS
ILL 83 CAL SAG RD	COOK	AT US 45 (MANNHEIM RD) (Bridges: 016-2553)	NHPP, S	700,000	BRIDGE DECK OVERLAY BRIDGE JOINT REPLACE/REPAIR	1-80595-0150
					PRESERVATION - BRIDGES	
ILL 83 127TH ST ALSIP	СООК	AT TINLEY CREEK (Bridges: 016-0569)	NHPP, S, L	7,545,000	BRIDGE REPLACEMENT INTERSECTION IMPROVEMENT ADA IMPROVEMENTS	7
11 120				4 000 000	RECONSTRUCTION - BRIDGES	
ILL 120 BELVIDERE RD GURNEE	LAKE	AT O'PLAINE RD	HSIP, S, L	1,000,000	TRAF SIGNAL MODERNIZATION CHANNELIZATION	1-79246-0000
					MISCELLANEOUS IMPROVEME	NTS

Page 1 - 11

District 1

Route/ City	County	Location	Type Of Funds	Estimated Cost (Dollars)	Type of Work / TAMP	Project Nbr
ILL 126	WILL KENDALL	AT COUNTY LINE RD	HSIP, STP, S, L	937,000	TRAF SIGNAL INSTALLATION CHANNELIZATION	1-79034-0000
					MISCELLANEOUS IMPROVEME	NTS
ILL 126	WILL	AT COUNTY LINE RD	S	200,000	UTILITY ADJUSTMENT	1-79034-0500
					MISCELLANEOUS IMPROVEME	NTS
ILL 132 GRAND AVE LINDENHURST LAKE VILLA	LAKE	W OF SHEEHAN DR TO MUNN RD (Bridges: 049-D002, 049-0586)	NHPP, S, L	17,099,000	BRIDGE REPLACEMENT CULVERT REPLACEMENT NEW MEDIAN LEFT TURN LANES CURB AND GUTTER DRAINAGE STANDARD OVERLAY ADA IMPROVEMENTS WIDENING EXISTING PAVEMENT 0.80 Miles	1-79218-0000
					RECONSTRUCTION - BRIDGES	
ILL 132 GRAND AVE LINDENHURST LAKE VILLA	LAKE	W OF SHEEHAN DR TO MUNN RD (Bridges: 049-0586)	S	540,000	UTILITY ADJUSTMENT	1-79218-0040
					MISCELLANEOUS IMPROVEME	NTS
ILL 137 GENESEE ST WAUKEGAN NORTH CHICAGO	LAKE	S OF ILL 120 (BELVIDERE ST) TO ILL 137 (BUCKLEY RD)	NHPP, S	2,800,000	DESIGNED OVERLAY ADA IMPROVEMENTS RR FLAGGER 2.91 Miles	1-79867-0000
					REHABILITATION - PAVEMENTS	
ILL 137 BUCKLEY RD NORTH CHICAGO	LAKE	W OF FRONTENAC ST TO ILL 137 (BOBBY THOMPSON EXPWY)	NHPP, S	2,030,000	DESIGNED OVERLAY ADA IMPROVEMENTS RR FLAGGER PEDESTRIAN SIGNALS 1.83 Miles	1-79860-0000
					REHABILITATION - PAVEMENTS	
ILL 173 ROSECRANS RD WADSWORTH ZION	LAKE	E OF I-94 (TRI-STATE TOLLWAY) TO ILL 131 (GREEN BAY RD)	NHPP, S	2,000,000	SMART OVERLAY 3.80 Miles	1-80604-0000
					PRESERVATION - PAVEMENTS	]

District 1

		District				
Route/ City	County	Location	Type Of Funds	Estimated Cost (Dollars)	Type of Work / TAMP	Project Nbr
ILL 176 TELEGRAPH ST	MCHENRY	DEERPASS RD TO DEAN ST	HSIP, S	6,517,000	LEFT TURN LANES MILLED RUMBLE STRIP GUARDRAIL WIDENING EXISTING PAVEMENT MISCELLANEOUS IMPROVEMEI	1-79037-0000
ILL 176 TELEGRAPH ST	MCHENRY	AT DEERPASS RD & DITCHES 0.4 MI W & 0.2 MI E OF DEAN ST (Bridges: 056-0279, 056-0208, 056-0342)	NHPP, S	1,123,000	CULVERT REPLACEMENT	1-78891-0000
ILL 394 BISHOP FORD EXPY LYNWOOD	соок	AT GLENWOOD-LANSING RD (Bridges: 016-0918)	NHPP, S	700,000	MISCELLANEOUS IMPROVEMEN BRIDGE DECK OVERLAY BRIDGE JOINT REPLACE/REPAIR BRIDGE REPAIR PRESERVATION - BRIDGES	NTS 1-80595-0040
Other Roads & Str	<u>eets</u>					
25TH AVE BROADVIEW	COOK	I-290 (EISENHOWER EXPWY) TO 26TH ST	STP, S	1,870,000	STANDARD OVERLAY ADA IMPROVEMENTS 2.04 Miles	1-79093-0000
					REHABILITATION - PAVEMENTS	
111TH ST OAK LAWN ALSIP CHICAGO	СООК	CENTRAL AVE TO PULASKI RD	STP, S	473,000	CRACK & JOINT SEALING	1-80511-0000
130TH ST	0001/			0 500 000	PRESERVATION - PAVEMENTS	
CHICAGO	COOK	AT I-94 (BISHOP FORD) AND AT CSSS & IHB RR (Bridges: 016-2600, 016-2434)	NHPP, S	3,598,000	BRIDGE DECK OVERLAY BRIDGE JOINT REPLACE/REPAIR RR FLAGGER	1-80595-0020
					PRESERVATION - BRIDGES	
ADDISON ST CHICAGO	COOK	HALSTED ST TO US 41 (LAKE SHORE DR)	STP, S	284,000	DESIGNED OVERLAY ADA IMPROVEMENTS 0.34 Miles	1-79612-0000
					REHABILITATION - PAVEMENTS	
AVENUE L CHICAGO	COOK	US 12/20 (95TH ST) TO 100TH ST	S	842,000	STANDARD OVERLAY ADA IMPROVEMENTS 0.62 Miles	1-78978-0000
					REHABILITATION - PAVEMENTS	

District 1

Route/ City	County	Location	Type Of	Estimated Cost		
			Funds	(Dollars)	Type of Work / TAMP	Project Nbr
BRAINARD AVE C BURNHAM CHICAGO	СООК	MUSKEGON AVE TO STATE LINE AVE	STP, NHPP, S	1,701,000	DESIGNED OVERLAY NEW SHOULDERS MILLED RUMBLE STRIP ADA IMPROVEMENTS 2.15 Miles	1-80201-0000
					REHABILITATION - PAVEMENTS	
BURNHAM AVE C BURNHAM CALUMET CITY	СООК	BRAINARD AVE TO 159TH ST	STP, NHPP, S	2,095,000	DESIGNED OVERLAY ADA IMPROVEMENTS 2.97 Miles	1-79586-0000
					REHABILITATION - PAVEMENTS	
CALIFORNIA AVE C CHICAGO	СООК	59TH ST TO 63RD ST	STP, S	535,000	DESIGNED OVERLAY ADA IMPROVEMENTS 0.50 Miles	1-00130-0000
					REHABILITATION - PAVEMENTS	
CENTRAL AVE C CHICAGO	COOK	DEVON AVE TO ELSTON AVE	STP, S	980,000	STANDARD OVERLAY ADA IMPROVEMENTS 0.93 Miles	1-78980-0000
					REHABILITATION - PAVEMENTS	
DEMPSTER ST C EVANSTON	COOK	RIDGE AVE TO CHICAGO AVE	STP, S	566,000	STANDARD OVERLAY ADA IMPROVEMENTS 0.41 Miles	1-80259-0000
					REHABILITATION - PAVEMENTS	
EAST AVE C 55TH ST MC COOK COUNTRYSIDE	СООК	EAST AVE: 55TH ST TO JOLIET RD & 55TH ST: EAST AVE TO JOLIET RD	STP, S, L	12,888,000	INTERSECTION RECONSTN RETAINING WALL DRAINAGE SLOPE STABILIZATION ADA IMPROVEMENTS STANDARD OVERLAY 1.44 Miles	1-78751-0100
					MISCELLANEOUS IMPROVEMEN	NTS
GLENWOOD DYER RD C GLENWOOD	СООК	GLENWOOD LANSING RD TO STONEY ISLAND AVE	STP, S	1,100,000	STANDARD OVERLAY ADA IMPROVEMENTS 1.70 Miles	1-79010-1000
					REHABILITATION - PAVEMENTS	
GRAND AVE C RIVER GROVE ELMWOOD PARK	СООК	ELM ST TO E OF 77TH CT & 74TH CT TO ILL 43 (HARLEM AVE)	STP, S	2,000,000	STANDARD OVERLAY ADA IMPROVEMENTS 2.05 Miles	1-80232-0000
					REHABILITATION - PAVEMENTS	

District 1

Route/ City	County	Location	Type Of Funds	Estimated Cost (Dollars)	Type of Work / TAMP	Project Nbr
HARLEM AVE NILES	СООК	DEMPSTER ST TO OAKTON ST	STP, S	770,000	DESIGNED OVERLAY ADA IMPROVEMENTS 1.00 Miles	1-79457-0000
					<b>REHABILITATION - PAVEMENTS</b>	
HICKS RD PALATINE ROLLING MEADOWS	COOK	US 14 (NORTHWEST HWY) TO KIRCHOFF RD	STP, S	1,100,000	STANDARD OVERLAY ADA IMPROVEMENTS 1.61 Miles	1-80093-0000
					<b>REHABILITATION - PAVEMENTS</b>	7
I 55 N FR RD WILLOWBROOK BURR RIDGE	DUPAGE	ILL 83 (KINGERY HWY) TO S ELM ST	STP, S	1,400,000	DESIGNED OVERLAY ADA IMPROVEMENTS 1.80 Miles	1-78542-0000
					<b>REHABILITATION - PAVEMENTS</b>	
JOLIET RD BOLINGBROOK ROMEOVILLE	WILL	I-55 TO SHERMAN RD	STP, S	1,245,000	DESIGNED OVERLAY NEW SHOULDERS ADA IMPROVEMENTS RR FLAGGER 1.60 Miles	1-79388-0000
					<b>REHABILITATION - PAVEMENTS</b>	7
KEAN RD PALOS PARK	СООК	ILL 83 (CAL SAG RD) TO 119TH ST	STP, S	282,000	STANDARD OVERLAY ADA IMPROVEMENTS MILLED RUMBLE STRIP 0.64 Miles	1-80170-0000
					<b>REHABILITATION - PAVEMENTS</b>	
KIMBALL AVE CHICAGO	COOK	WELLINGTON AVE TO DIVERSEY PKWY	STP, S	250,000	STANDARD OVERLAY ADA IMPROVEMENTS 0.25 Miles	1-75522-0000
					REHABILITATION - PAVEMENTS	
MAIN ST	СООК	W OF HART RD TO ELA RD	STP,	1,500,000	STANDARD OVERLAY	1-79063-0000
DEER PARK BARRINGTON HILLS BARRINGTON	LAKE		NHPP, S		ADA IMPROVEMENTS RR FLAGGER 2.59 Miles	
					<b>REHABILITATION - PAVEMENTS</b>	
MCLEAN BLVD CH 18 SOUTH ELGIN	KANE	SPRING ST TO N OF STEARNS RD	STP, S	8,500,000	ADDITIONAL LANES 1.19 Miles	1-79213-0000
					INITIAL CONSTRUCTION - PAVE	MENTS

District 1

		District				
Route/ City	County	Location	Type Of Funds	Estimated Cost (Dollars)	Type of Work / TAMP	Project Nbr
OAK PARK AVE BERWYN	СООК	ROOSEVELT RD TO 31ST ST	STP, S	1,436,000	DESIGNED OVERLAY ADA IMPROVEMENTS 2.01 Miles	1-80279-0000
					REHABILITATION - PAVEMENTS	;
OAKTON ST DES PLAINES	СООК	ILL 83 (ELMHURST RD) TO US 12/45 (LEE ST / MANNHEIM RD)	STP, S	2,120,000	DESIGNED OVERLAY ADA IMPROVEMENTS 2.38 Miles	1-78959-0000
					REHABILITATION - PAVEMENTS	5
PARK AVE HARVEY	COOK	152ND ST TO BROADWAY AVE	S	277,000	JURISDICTIONAL TRANSFER	1-72917-1202
					MISCELLANEOUS IMPROVEME	NTS
RIVER OAKS DR CALUMET CITY	COOK	PRICE AVE TO STATE LINE RD	STP, S	800,000	DESIGNED OVERLAY 0.65 Miles	1-80924-0000
					REHABILITATION - PAVEMENTS	;
SHERMER RD GLENVIEW	СООК	WILLOW RD TO OLD WILLOW RD	STP, S	485,000	STANDARD OVERLAY ADA IMPROVEMENTS NEW SHOULDERS 0.50 Miles	1-79493-0000
					REHABILITATION - PAVEMENTS	5
VARIOUS	DISTRICT-WIDE	VARIOUS LOCATIONS - USACOE PERMIT REVIEW SERVICES	S	100,000	MISCELLANEOUS	1-80752-1100
					MISCELLANEOUS IMPROVEME	NTS
VARIOUS	DISTRICT-WIDE	VARIOUS EXPRESSWAY LOCATIONS	S	1,500,000	IMPACT ATTENUATORS MISC TRAFFIC CONTROL	1-80339-0000
					MISCELLANEOUS IMPROVEME	NTS
VARIOUS	DISTRICT-WIDE	VARIOUS LOCATIONS (NORTH AREA)	S	800,000		1-80359-0000
					MISCELLANEOUS IMPROVEME	NTS
VARIOUS	DISTRICT-WIDE	VARIOUS DISTRICT WIDE PAVEMENT & BRIDGE PRESERVATION	STP, S	139,000	SMART OVERLAY BRIDGE DECK OVERLAY BRIDGE JOINT REPLACE/REPAIR	1-80451-3000
					PRESERVATION - PAVEMENTS	
VARIOUS	WILL	VARIOUS LOCATIONS - WILL COUNTY (JOLIET AREA)	S	1,400,000	ADA IMPROVEMENTS	1-80550-0000
					MISCELLANEOUS IMPROVEME	NTS

Page 1 - 16

Route/ City	County	Location	Type Of Funds	Estimated Cost (Dollars)	Type of Work / TAMP	Project Nbr
VARIOUS	DISTRICT-WIDE	HIGHWAY SAFETY IMPROVEMENT PROGRAM PROJECTS	HSIP, S	5,795,000	SAFETY IMPROVEMENTS	1-72678-1900
					MISCELLANEOUS IMPROVEME	NTS
VARIOUS	DISTRICT-WIDE	DISTRICT MISCELLANEOUS	S	1,000,000	MISCELLANEOUS PROJECTS	1-72917-1500
					MISCELLANEOUS IMPROVEME	NTS
WASHINGTON ST PARK CITY	LAKE	AT UP RR 0.1 MI E OF US 41 (Bridges: 049-0097)	STP, S	2,355,000	BRIDGE NEW DECK RR FLAGGER	1-78405-0000
					REHABILITATION - BRIDGES	
WESTERN AVE DIXMOOR BLUE ISLAND	COOK	AT 139TH ST	HSIP, S	600,000	TRAF SIGNAL MODERNIZATION ADA IMPROVEMENTS	1-80249-0000
BLUE ISLAND					MISCELLANEOUS IMPROVEME	NTS
WESTERN AVE CHICAGO HEIGHTS PARK FOREST	СООК	US 30 (LINCOLN HWY) TO STEGER RD	STP, S	2,429,000	STANDARD OVERLAY 2.53 Miles	1-80921-0000
FARTIOREST					REHABILITATION - PAVEMENTS	
WILLOW SPRINGS RD WILLOW SPRINGS COUNTRYSIDE	СООК	N OF 55TH ST TO ILL 171 (ARCHER AVE)	STP, S	1,165,000	DESIGNED OVERLAY NEW SHOULDERS ADA IMPROVEMENTS MILLED RUMBLE STRIP 4.44 Miles	1-79106-0000
					REHABILITATION - PAVEMENTS	-
WOLF RD HILLSIDE	СООК	ILL 38 (ROOSEVELT RD) TO CERMAK RD	STP, S	998,000	SMART OVERLAY ADA IMPROVEMENTS 1.02 Miles	1-79472-0000
					PRESERVATION - PAVEMENTS	]
WOLF RD ORLAND PARK	COOK WILL	US 6 (SOUTHWEST HWY) TO 187TH ST	STP, S	1,000,000	DESIGNED OVERLAY ADA IMPROVEMENTS 1.62 Miles	1-80180-0000
					REHABILITATION - PAVEMENTS	

#### District 1

Route/ City	County	Location	Type Of Funds	Estimated Cost (Dollars)	Type of Work / TAMP	Project Nbr
		STATE ENGINEERIN	G PROJECT	S		
Interstates						
I 55	WILL	ILL 129 TO LORENZO RD	S	400,000	P.E. (PHASE I) INITIAL CONSTRUCTION - PAV	1-77633-1450 EMENTS
I 55 (NORTHBOUND) ROMEOVILLE CHANNAHON SHOREWOOD JOLIET	WILL	S OF I-80 TO S OF WEBER RD (NB)	NHPP, S	1,400,000	CONSTRUCTION ENGINEERING	1-79525-0500
I 55 (SOUTHBOUND) SHOREWOOD JOLIET	WILL	S OF I-80 TO S OF WEBER RD (SB)	NHPP, S	1,400,000	REHABILITATION - PAVEMENT CONSTRUCTION ENGINEERING	S 1-80297-0500
CHANNAHON ROMEOVILLE					REHABILITATION - PAVEMENT	S
I 55 SHOREWOOD	WILL	I-80 TO US 52 (JEFFERSON ST)	NHPP, S	2,235,000	CONSTRUCTION ENGINEERING	1-79967-0300
I 55	WILL	AT ILL 59 (Bridges: 099-4642)	NHPP, S	865,000	INITIAL CONSTRUCTION - PAV CONSTRUCTION ENGINEERING	1-79967-1520
					RECONSTRUCTION - PAVEME	
I 55 ROMEOVILLE	WILL	AT AIRPORT RD / LOCKPORT RD	NHPP, S	2,850,000	P.E. (PHASE II)	1-79214-0200 EMENTS
I 55 ROMEOVILLE	WILL	AT ILL 126	NHPP, S	2,450,000	P.E. (PHASE II)	1-79214-1200
					INITIAL CONSTRUCTION - PAV	EMENTS
I 55 ROMEOVILLE	WILL	AT WEBER RD	S	1,100,000	CONSTRUCTION ENGINEERING	1-77734-0053
					RECONSTRUCTION - PAVEME	NIS

Page 1 - 18

			Biothot				
	Route/ City	County	Location	Type Of Funds	Estimated Cost (Dollars)	Type of Work / TAMP	Project Nbr
	57 COUNTRY CLUB HILLS MATTESON RICHTON PARK	СООК	WILL CO LINE TO 0.1 MI N OF 175TH ST (Bridges: 016-0052, 016-0053, 016-2026, 016-2027)	NHPP, S	1,000,000	CONSTRUCTION ENGINEERING	1-80580-0300
						PRESERVATION - BRIDGES	
I	57 DIXMOOR RIVERDALE BLUE ISLAND CALUMET PARK CHICAGO MARKHAM	СООК	S OF I-294 (TRI-STATE TOLLWAY) TO ILL 1 (HALSTED ST)	NHPP, S	1,625,000	CONSTRUCTION ENGINEERING	1-79527-0500
	POSEN					REHABILITATION - PAVEMENTS	
I	80 MINOOKA JOLIET	WILL GRUNDY	CHICAGO ST TO US 30, BRIGGS ST INTCHG, & GROUP A BRIDGES	NHPP, S	6,000,000	P.E. (PHASE II)	1-77247-3123
	NEW LENOX	KENDALL				INITIAL CONSTRUCTION - PAVE	MENTS
1	80	WILL	RIDGE RD TO US 30 (LINCOLN HWY)	NHPP, S	31 600 000	CONSTRUCTION	1-77247-0131
	MINOOKA JOLIET NEW LENOX	GRUNDY			01,000,000	ENGINEERING	
						INITIAL CONSTRUCTION - PAVE	MENTS
I	80 MINOOKA JOLIET NEW LENOX	WILL GRUNDY KENDALL	E OF RIDGE RD TO RIVER RD, RIVER RD TO HOUBOLT RD, & AT I-55 INTCHG	NHPP, S	5,400,000	P.E. (PHASE II)	1-77247-4123
						INITIAL CONSTRUCTION - PAVE	MENTS
I	80 MINOOKA JOLIET NEW LENOX	WILL GRUNDY KENDALL	HOUBOLT RD TO CENTER ST, LARKIN AVE INTCHG, & CORRIDOR MANAGEMENT	NHPP, S	5,700,000	P.E. (PHASE II)	1-77247-5123
		RENDALL				INITIAL CONSTRUCTION - PAVE	MENTS
I	80 MINOOKA JOLIET NEW LENOX	WILL GRUNDY KENDALL	AT DES PLAINES RIVER BRIDGE & CHICAGO ST & CENTER ST INTCHGS	NHPP, S	13,450,000	P.E. (PHASE II)	1-77247-1123
	-	RENDALL				INITIAL CONSTRUCTION - PAVE	MENTS

Page 1 - 19

District 1

Route/ City	County	Location	Type Of Funds	Estimated Cost (Dollars)	Type of Work / TAMP	Project Nbr
l 80 MOKENA	WILL	AT WOLF RD (Bridges: 099-0192)	NHPP, S	500,000	P.E. (PHASE II)	1-77247-0820
					REHABILITATION - BRIDGES	
I 90 I 94 CHICAGO	СООК	AT I-290 / CONGRESS PKWY (JANE BYRNE INTCHG) - HIGH MAST LIGHTING & INTELLIGENT TRANSPORTATION SYSTEMS	NHPP, S	200,000	CONSTRUCTION ENGINEERING	1-78691-1694
					MISCELLANEOUS IMPROVEME	ENTS
I 90 I 94 CHICAGO	СООК	I-290 / CONGRESS PKWY (JANE BYRNE INTCHG) - ADAMS ST & JACKSON BLVD OVER I-90/94 (DAN RYAN EXPWY) (Bridges: 016-1701, 016-1825, 016-1826)	NHPP, S	3,425,000	CONSTRUCTION ENGINEERING	1-78691-1781
					RECONSTRUCTION - BRIDGES	3
I 90 I 94 CHICAGO	СООК	AT I-290 / CONGRESS PKWY (JANE BYRNE INTCHG) - I-90/94 (NB): ROOSEVELT RD TO LAKE ST / MADISON ST (Bridges: 016-1820, 016-1821, 016-1822, 016-1819)	NHPP, S	2,950,000	CONSTRUCTION ENGINEERING	1-78691-1731
		010-1019)			RECONSTRUCTION - PAVEMEI	NTS
I 90 I 94 CHICAGO	СООК	AT I-290 / CONGRESS PKWY (JANE BYRNE INTCHG) - I-90/94 (SB): ROOSEVELT RD TO LAKE ST / MADISON ST (Bridges: 016-1823, 016-1824)	NHPP, S	3,100,000	CONSTRUCTION ENGINEERING	1-78691-1761
					<b>RECONSTRUCTION - PAVEMEI</b>	NTS
I 94 EDENS EXPWY SKOKIE	СООК	AT OLD ORCHARD RD (Bridges: 016-0823, 016-3211, 016-3212)	NHPP, S	975,000	CONSTRUCTION ENGINEERING	1-75898-0300
					REHABILITATION - BRIDGES	
I 94 BISHOP FORD EXPWY CHICAGO	СООК	W OF MARTIN LUTHER KING DR TO US 6 (159TH ST) (Bridges: 016-0149, 016-0150, 016-0153,	NHPP, S	750,000	P.E. (PHASE I)	1-79998-0130
CALUMET CITY		016-0157, 016-0158, 016-0159, 016-0160, 016-0161, 016-2602, 016-2733, 016-2734)				
					PRESERVATION - BRIDGES	
I 94 BISHOP FORD EXPWY CHICAGO	СООК	AT 111TH ST	NHPP, S	800,000	P.E. (PHASE I)	1-78737-1110
					<b>RECONSTRUCTION - PAVEMEI</b>	NTS

Page 1 - 20

District 1

		District				
Route/ City	County	Location	Type Of Funds	Estimated Cost (Dollars)	Type of Work / TAMP	Project Nbr
I 94 BISHOP FORD EXPWY DOLTON	СООК	AT MICHIGAN CITY RD (Bridges: 016-1068)	NHPP, S	520,000	P.E. (PHASE II)	1-79979-0200
290	СООК	AT DES PLAINES RIVER	NHPP, S	4,250,000	RECONSTRUCTION - BRIDGES	1-74808-0350
EISENHOWER EXPWY FOREST PARK					ENGINEERING MISCELLANEOUS IMPROVEME	NTS
I 290 EISENHOWER EXPWY CHICAGO	СООК	AT LEAVITT ST (Bridges: 016-2079)	NHPP, S	500,000	P.E. (PHASE II)	1-80596-0100
290	СООК	AT OGDEN AVE	NHPP, S	1 150 000	REHABILITATION - BRIDGES P.E. (PHASE II)	4 00500 0000
EISENHOWER EXPWY CHICAGO	COOK	(Bridges: 016-0235)	мпрр, 5	1,150,000		1-80592-0200
U.S. Routes					RECONSTRUCTION - BRIDGES	
US 12 US 20 US 45 LA GRANGE RD (EASTBOUND)	СООК	AT ILL 171 (ARCHER AVE/79TH ST) (Bridges: 016-0518)	NHPP, S	244,000	P.E. (PHASE II)	1-76637-0122
WILLOW SPRINGS					RECONSTRUCTION - BRIDGES	]
US 12 US 20 US 45 LA GRANGE RD WILLOW SPRINGS HODGKINS	СООК	OVER SANTA FE DR, S & S CANAL, IM CANAL & ICG RR (Bridges: 016-2467, 016-2468)	NHPP, S	3,000,000	CONSTRUCTION ENGINEERING	1-79430-0300
US 20	0001			007 000	REHABILITATION - BRIDGES	
LAKE ST ELGIN	COOK	AT SHALES PKWY (Bridges: 016-0219)	NHPP, S	267,000	P.E. (PHASE I)	1-79672-0110
US 20	СООК	AT OAK AVE & AT BARTLETT RD	CMAQ, S	245,000	MISCELLANEOUS IMPROVEME P.E. (PHASE II)	NTS 1-78551-0200
LAKE ST BARTLETT					MISCELLANEOUS IMPROVEME	NTS

MISCELLANEOUS IMPROVEMENTS

District 1

County	Location	Type Of Funds	Estimated Cost (Dollars)	Type of Work / TAMP	Project Nbr
LAKE	AT ILL 176 (ROCKLAND RD) (PS #37)	NHPP, S	550,000	CONSTRUCTION ENGINEERING	1-72611-0300
				MISCELLANEOUS IMPROVEM	ENTS
LAKE	AT DEERPATH RD (PS #38) (Bridges: 049-0033)	S	1,058,000	CONSTRUCTION ENGINEERING	1-71585-0310
				MISCELLANEOUS IMPROVEM	ENTS
WILL	RIVER RD TO HOUBOLT RD	STP, S	3,800,000	P.E. (PHASE II)	1-79967-2210
				INITIAL CONSTRUCTION - PAV	/EMENTS
СООК	AT SANITARY & SHIP CANAL (Bridges: 016-0315)	NHPP, S	650,000	P.E. (PHASE II)	1-79402-0200
				REHABILITATION - BRIDGES	
СООК	AT BRC RR (65TH ST)	NHPP, S	3,750,000	P.E. (PHASE II)	1-78770-0220
				INITIAL CONSTRUCTION - BRI	DGES
MCHENRY	AT ILL 176 (N & S JCT) & AT PLEASANT VALLEY RD (Bridges: 056-0310)	STP, S	2,225,000	CONSTRUCTION ENGINEERING	1-79372-0500
	(Bhages, 050-0510)			MISCELLANEOUS IMPROVEM	ENTS
KANE	CROSS ST TO S OF GALENA RD	NHPP, S	1,800,000	P.E. (PHASE II)	1-77727-0022
KENDALL	(Bridges: 045-0237, 045-2011, 045-0063, 045-3044)				
				INITIAL CONSTRUCTION - PAV	/EMENTS
СООК	S OF US 12 (RAND RD) TO ILL 62 (ALGONQUIN RD) (Bridges: 016-0371, 016-0375, 016-0970, 016-0372, 016-1120, 016-0376, 016-1121, 016-0377, 016-0973, 016-0373, 016-0200, 016-1119, 016-0374, 016-1018, 016-0378, 016-2133)	NHPP, S	250,000	P.E. (PHASE II)	1-79433-0230
	LAKE LAKE WILL COOK COOK MCHENRY KANE KENDALL	LAKE       AT ILL 176 (ROCKLAND RD) (PS #37)         LAKE       AT DEERPATH RD (PS #38) (Bridges: 049-0033)         WILL       RIVER RD TO HOUBOLT RD         COOK       AT SANITARY & SHIP CANAL (Bridges: 016-0315)         COOK       AT BRC RR (65TH ST)         MCHENRY       AT ILL 176 (N & S JCT) & AT PLEASANT VALLEY RD (Bridges: 056-0310)         KANE       CROSS ST TO S OF GALENA RD (Bridges: 045-0237, 045-2011, 045-0063, 045-3044)         COOK       S OF US 12 (RAND RD) TO ILL 62 (ALGONQUIN RD) (Bridges: 016-0371, 016-0375, 016-0970, 016-0372, 016-1120, 016-0376, 016-1121, 016-0377, 016-0973, 016-0373, 016-02070, 016-1119, 016-0373, 016-0277, 016-0973, 016-0373, 016-0277, 016-0973, 016-0373, 016-0277, 016-0973, 016-0373, 016-02070, 016-1119, 016-0373, 016-0277, 016-0378,	CountyLocationOf FundsLAKEAT ILL 176 (ROCKLAND RD) (PS #37)NHPP, SLAKEAT DEERPATH RD (PS #38)SLAKEAT DEERPATH RD (PS #38)SWILLRIVER RD TO HOUBOLT RDSTP, SCOOKAT SANITARY & SHIP CANAL (Bridges: 016-0315)NHPP, SCOOKAT BRC RR (65TH ST)NHPP, SMCHENRYAT ILL 176 (N & S JCT) & AT PLEASANT VALLEY (Bridges: 056-0310)STP, SKANE KENDALLCROSS ST TO S OF GALENA RD (Bridges: 045-0237, 045-2011, 045-0063, 045-3044)NHPP, SCOOKS OF US 12 (RAND RD) TO ILL 62 (ALGONQUIN RD) (Bridge: 016-0371, 016-0375, 016-0970, 016-1121, 016-0375, 016-0970, 016-0374, 016-10376, 016-10376, 016-0374, 016-10376, 016-10376, 016-0374, 016-10376, 016-10376, 016-0374, 016-10376, 016-10376, 016-0374, 016-10376, 016-10376, 016-0374, 016-10376, 016-03776, 016-0374, 016-10376, 016-10376, 016-0374, 016-10376, 016-10376, 016-0374, 016-10376, 016-10376, 016-0377, 016-03776, 016-10376, 016-0374, 016-10376, 016-10376, 016-0377, 016-03776, 016-10376, 016-0374, 016-10376, 016-10376, 016-03776, 016-10376, 016-10376, 016-03776, 016-10376, 016-10376, 016-03776, 016-10376, 016-10376, 016-03776, 016-10376, 016-10376,	County         Location         Or Funds         Cost (Dollars)           LAKE         AT ILL 176 (ROCKLAND RD) (PS #37)         NHPP, S         550,000           LAKE         AT ILL 176 (ROCKLAND RD) (PS #37)         NHPP, S         550,000           LAKE         AT DEERPATH RD (PS #38) (Bridges: 049-0033)         S         1,058,000           WILL         RIVER RD TO HOUBOLT RD         STP, S         3,800,000           COOK         AT SANITARY & SHIP CANAL (Bridges: 016-0315)         NHPP, S         650,000           COOK         AT BRC RR (65TH ST)         NHPP, S         3,750,000           MCHENRY         AT ILL 176 (N & S JCT) & AT PLEASANT VALLEY RD (Bridges: 045-0310)         STP, S         2,225,000           KANE KENDALL         CROSS ST TO S OF GALENA RD (Bridges: 045-0237, 045-2011, 045-0063, 045-3044)         NHPP, S         1,800,000           COOK         S OF US 12 (RAND RD) TO ILL 62 (ALGONQUIN RD) (Bridges: 016-0371, 016-0375, 016-0970, 016-0372, 016-10376, 016-0373, 016-0376, 016-0373, 016-0376, 016-0373, 016-0378, 016-0973, 016-0373, 016-0378, 016-0973, 016-0378, 016-0378, 016-0978,         NHPP, S         250,000	CountyLocationOr FundsCost (Dollars)Type of Work / TAMPLAKEAT ILL 176 (ROCKLAND RD) (PS #37)NHPP, S550,000CONSTRUCTION ENGINEERINGLAKEAT DEERPATH RD (PS #38) (Bridges: 049-0033)S1,058,000CONSTRUCTION ENGINEERINGWILLRIVER RD TO HOUBOLT RDSTP, S3,800,000P.E. (PHASE II)WILLRIVER RD TO HOUBOLT RDSTP, S3,800,000P.E. (PHASE II)COOKAT SANITARY & SHIP CANAL (Bridges: 016-0315)NHPP, S650,000P.E. (PHASE II)COOKAT BRC RR (66TH ST)NHPP, S3,750,000P.E. (PHASE II)MCHENRYAT ILL 176 (N & S JCT) & AT PLEASANT VALLEY RD (Bridges: 056-0310)STP, S2,225,000CONSTRUCTION - BRIJKANE KENDALLCROSS ST TO S OF GALENA RD (Bridges: 045-0237, 045-2011, 045-0063, 045-3044)NHPP, S1,800,000P.E. (PHASE II)COOKS OF US 12 (RAND RD) TO ILL 62 (ALGONQUIN RD (Bridges: 016-0371, 016-0375, 016-0970, 016-0372, 016-1119, 016-0373, 016-0370, 016-0373, 016-03

Page 1 - 21

**REHABILITATION - BRIDGES** 

District 1

Route/ City	County	Location	Type Of Funds	Estimated Cost (Dollars)	Type of Work / TAMP	Project Nbr
ILL 53 CHICAGO ST JOLIET ELWOOD WILMINGTON	WILL	US 52 TO ARSENAL RD	S	500,000	P.E. (PHASE I) MISCELLANEOUS IMPROVEME	1-79395-0130
ILL 53 CHICAGO ST JOLIET ELWOOD WILMINGTON	WILL	US 52 TO ARSENAL RD	NHPP, S	1,900,000	P.E. (PHASE II)	1-79395-0210
ILL 60 ILL 83 MUNDELEIN LONG GROVE	LAKE	ILL 176 (MAPLE AVE) TO CN RR	NHPP, S	865,000	P.E. (PHASE II)	1-88560-0121
					INITIAL CONSTRUCTION - PAVE	EMENTS
ILL 83 BARRON BLVD GRAYSLAKE	LAKE	ILL 120 (BELVIDERE RD) TO ILL 137 & AT ATKINSON RD	STP, S	1,500,000	CONSTRUCTION ENGINEERING	1-75972-0250
					MISCELLANEOUS IMPROVEME	INTS
ILL 120 BELVIDERE RD GRAYSLAKE	LAKE	ASHFORD LN TO US 45	NHPP, S	1,150,000	P.E. (PHASE I)	1-80558-0110
GRATSLARL					INITIAL CONSTRUCTION - PAVE	EMENTS
ILL 132 GRAND AVE LINDENHURST LAKE VILLA	LAKE	W OF SHEEHAN DR TO MUNN RD (Bridges: 049-0586)	NHPP, S	1,000,000	CONSTRUCTION ENGINEERING	1-79218-0300
					RECONSTRUCTION - BRIDGES	;
ILL 171 ARCHER AVE	COOK	AT 95TH ST (Bridges: 016-8304)	S	380,000	P.E. (PHASE II)	1-76940-0022
					MISCELLANEOUS IMPROVEME	NTS
ILL 176 TELEGRAPH ST	MCHENRY	DEERPASS RD TO DEAN ST	NHPP, S	600,000	CONSTRUCTION ENGINEERING	1-79037-0300
					MISCELLANEOUS IMPROVEME	NTS

Page 1 - 23

Route/ City	County	Location	Type Of Funds	Estimated Cost (Dollars)	Type of Work / TAMP	Project Nbr
Other Roads & St	<u>reets</u>					
CERMAK RD BROADVIEW	СООК	OVER IHB RR & GARDNER RD, 25TH AVE, & ADDISON CREEK (Bridges: 016-0631, 016-0632, 016-0633)	STP, S	1,100,000	CONSTRUCTION ENGINEERING	1-78999-0350
					REHABILITATION - BRIDGES	
EAST AVE MC COOK COUNTRYSIDE	COOK	55TH ST TO JOLIET RD	STP, S	850,000	CONSTRUCTION ENGINEERING	1-78751-0300
					MISCELLANEOUS IMPROVEME	NTS
JACKSON ST JOLIET	WILL	AT DES PLAINES RIVER (Bridges: 099-0239)	STP, S	1,000,000	P.E. (PHASE II)	1-79809-0220
					REHABILITATION - BRIDGES	
MAIN ST LEMONT	СООК	WHEELER DR TO ILL 83/171 (ARCHER AVE) (Bridges: 016-0924, 016-0917, 016-0915, 016-1403)	STP, S	371,000	P.E. (PHASE II)	1-79180-0210
					MISCELLANEOUS IMPROVEME	NTS
MCLEAN BLVD CH 18 SOUTH ELGIN	KANE	SPRING ST TO N OF STEARNS RD	STP, S	1,200,000	CONSTRUCTION ENGINEERING	1-79213-0300
SOUTHEEDIN					INITIAL CONSTRUCTION - PAVE	MENTS
OHIO ST CHICAGO	COOK	AT N BRANCH CHICAGO RIVER (Bridges: 016-0202, 016-1053, 016-1061)	NHPP, S	570,000	P.E. (PHASE II)	1-79999-0210
					PRESERVATION - BRIDGES	
PERSHING RD CHICAGO	COOK	ASHLAND AVE TO WENTWORTH AVE (Bridges: 016-0396)	NHPP, S	1,775,000	P.E. (PHASE II)	1-89992-0124
					RECONSTRUCTION - BRIDGES	
ARIOUS	DISTRICT-WIDE	VARIOUS DISTRICT WIDE PAVEMENT & BRIDGE PRESERVATION	S	1,637,000	P.E. (PHASE II)	1-80451-3200
					PRESERVATION - PAVEMENTS	
/ARIOUS	DISTRICT-WIDE	VARIOUS DISTRICT WIDE PAVEMENT & BRIDGE PRESERVATION	S	10,500,000		1-80451-3300
					PRESERVATION - PAVEMENTS	
VARIOUS	DISTRICT-WIDE	VARIOUS DISTRICT WIDE PAVEMENT & BRIDGE PRESERVATION	S	2,000,000	CONSTRUCTION ENGINEERING PRESERVATION - PAVEMENTS	1-80451-3400

District 1

Route/ City	County	Location	Type Of Funds	Estimated Cost (Dollars)	Type of Work / TAMP	Project Nbr
VARIOUS	DISTRICT-WIDE	BUREAU OF MATERIALS - VARIOUS QUALITY ASSURANCE TESTING	S	1,000,000	CE QA/MATERIALS TESTING	1-79049-1710
					MISCELLANEOUS IMPROVEME	ENTS
VARIOUS	DISTRICT-WIDE	BUREAU OF MATERIALS - VARIOUS QUALITY ASSURANCE TESTING	S	500,000	CE QA/MATERIALS TESTING	1-79049-1730
					MISCELLANEOUS IMPROVEME	ENTS
VARIOUS	DISTRICT-WIDE	BUREAU OF MATERIALS - VARIOUS QUALITY ASSURANCE TESTING	S	750,000	CE QA/MATERIALS TESTING	1-79049-2110
					MISCELLANEOUS IMPROVEME	ENTS
VARIOUS JOLIET	WILL	MOVABLE BRIDGES IN JOLIET AREA (Bridges: 099-0101, 099-0166, 099-0239, 099-9901, 099-9903, 099-9904)	S	850,000	CONSTRUCTION ENGINEERING	1-77596-0291
		···· , ··· , ··· , ··· , ··· ,			MISCELLANEOUS IMPROVEME	ENTS
VARIOUS	DISTRICT-WIDE	BUREAU OF CONSTRUCTION - VARIOUS CONSTRUCTION ENGINEERING	S	750,000	CONSTRUCTION ENGINEERING	1-79099-2320
					MISCELLANEOUS IMPROVEME	ENTS
VARIOUS	DISTRICT-WIDE	BUREAU OF CONSTRUCTION - VARIOUS CONSTRUCTION ENGINEERING	S	750,000	CONSTRUCTION ENGINEERING	1-79099-2330
					MISCELLANEOUS IMPROVEME	ENTS
VARIOUS	DISTRICT-WIDE	BUREAU OF CONSTRUCTION - VARIOUS CONSTRUCTION ENGINEERING	S	500,000	CONSTRUCTION ENGINEERING	1-79099-2410
					MISCELLANEOUS IMPROVEME	ENTS
VARIOUS	DISTRICT-WIDE	BUREAU OF CONSTRUCTION - VARIOUS CONSTRUCTION ENGINEERING	S	250,000	CONSTRUCTION ENGINEERING	1-79099-2510
					MISCELLANEOUS IMPROVEME	ENTS
VARIOUS	DISTRICT-WIDE	BUREAU OF CONSTRUCTION - VARIOUS CONSTRUCTION ENGINEERING	S	750,000	CONSTRUCTION ENGINEERING	1-79099-2540
					MISCELLANEOUS IMPROVEME	ENTS
VARIOUS	DISTRICT-WIDE	BUREAU OF CONSTRUCTION - VARIOUS CONSTRUCTION ENGINEERING	S	750,000	CONSTRUCTION	1-79099-2620
					MISCELLANEOUS IMPROVEME	ENTS
VARIOUS	DISTRICT-WIDE	BUREAU OF CONSTRUCTION - VARIOUS CONSTRUCTION ENGINEERING	S	500,000	CONSTRUCTION ENGINEERING	1-79099-2430
					MISCELLANEOUS IMPROVEME	ENTS

Page 1 - 25

Route/ City	County	Location	Type Of Funds	Estimated Cost (Dollars)	Type of Work / TAMP	Project Nbr
VARIOUS	DISTRICT-WIDE	BUREAU OF CONSTRUCTION - VARIOUS CONSTRUCTION ENGINEERING BRIDGE PAINTING	S	750,000	CONSTRUCTION ENGINEERING	1-79099-2530
					MISCELLANEOUS IMPROVEM	IENTS
VARIOUS	DISTRICT-WIDE	BUREAU OF CONSTRUCTION - VARIOUS CONSTRUCTION ENGINEERING BRIDGE PAINTING	S	750,000	CONSTRUCTION ENGINEERING	1-79099-2550
					MISCELLANEOUS IMPROVEM	IENTS
VARIOUS	DISTRICT-WIDE	BUREAU OF MAINTENANCE - VARIOUS LANDSCAPE ARCHITECTURAL SERVICES/ ROADSIDE	S	1,250,000	P.E. (PHASE I) P.E. (PHASE II) CONSTRUCTION ENGINEERING	1-79050-4120
					MISCELLANEOUS IMPROVEM	IENTS
VARIOUS	DISTRICT-WIDE	BUREAU OF PROGRAMMING - VARIOUS DRAINAGE STUDIES & HYDRAULIC REPORTS - PROJECT MANAGEMENT	S	300,000	P.E. (PHASE I) P.E. PROJECT MANAGERS	1-79046-6410
					MISCELLANEOUS IMPROVEM	IENTS
VARIOUS	DISTRICT-WIDE	BUREAU OF PROGRAMMING - VARIOUS DRAINAGE STUDIES & HYDRAULIC REPORTS - PROJECT MANAGEMENT	S	400,000	P.E. (PHASE I) P.E. PROJECT MANAGERS	1-79046-8110
					MISCELLANEOUS IMPROVEM	IENTS
VARIOUS	DISTRICT-WIDE	BUREAU OF PROGRAMMING - TRAFFIC COUNTS/CRASH ANALYSIS	STP, S	800,000	P.E. (PHASE I)	1-79049-1620
					MISCELLANEOUS IMPROVEM	IENTS
VARIOUS	DISTRICT-WIDE	BUREAU OF PROGRAMMING - DATA BANK MANAGEMENT FOR VARIOUS PROJECTS	S	500,000	P.E. (PHASE I) P.E. PROJECT MANAGERS	1-79049-1810
					MISCELLANEOUS IMPROVEM	IENTS
VARIOUS	DISTRICT-WIDE	BUREAU OF PROGRAMMING - PROJECT STUDIES/ IN-HOUSE UNIT /PROGRAM MANAGEMENT	S	500,000	P.E. (PHASE I) P.E. PROJECT MANAGERS	1-79046-2700
					MISCELLANEOUS IMPROVEM	IENTS
VARIOUS	DISTRICT-WIDE	BUREAU OF PROGRAMMING - PROJECT STUDIES/ IN-HOUSE UNIT /PROGRAM MANAGEMENT	S	500,000	P.E. (PHASE I) P.E. PROJECT MANAGERS	1-79046-3810
		-			MISCELLANEOUS IMPROVEM	IENTS
VARIOUS	DISTRICT-WIDE	BUREAU OF PROGRAMMING - SURVEY	S	300,000	P.E. SURVEYS (PHASE I) MISCELLANEOUS IMPROVEM	1-77900-3410

**District 1** 

Route/ City	County	Location	Type Of Funds	Estimated Cost (Dollars)	Type of Work / TAMP Project N
VARIOUS	DISTRICT-WIDE	BUREAU OF PROGRAMMING - SURVEY	S	300,000	P.E. SURVEYS (PHASE I) 1-77900-35 MISCELLANEOUS IMPROVEMENTS
VARIOUS	DISTRICT-WIDE	BUREAU OF PROGRAMMING - SURVEY	S	396,000	P.E. SURVEYS (PHASE I) 1-77900-35 MISCELLANEOUS IMPROVEMENTS
/ARIOUS	DISTRICT-WIDE	BUREAU OF PROGRAMMING - PROJECT STUDIES - CONSULTANT STUDIES UNIT/PROGRAM MANAGEMENT	S	500,000	P.E. (PHASE I) 1-79046-18 P.E. PROJECT MANAGERS
					MISCELLANEOUS IMPROVEMENTS
VARIOUS	DISTRICT-WIDE	BUREAU OF PROGRAMMING - PROJECT STUDIES - CONSULTANT STUDIES UNIT/PROGRAM MANAGEMENT	S	500,000	P.E. (PHASE I) 1-79046-28 P.E. PROJECT MANAGERS
					MISCELLANEOUS IMPROVEMENTS
/ARIOUS	DISTRICT-WIDE	BUREAU OF PROGRAMMING - PROJECT STUDIES - CONSULTANT STUDIES UNIT/ PROGRAM MANAGEMENT	S	500,000	P.E. (PHASE I) 1-79046-48 P.E. PROJECT MANAGERS
					MISCELLANEOUS IMPROVEMENTS
/ARIOUS	DISTRICT-WIDE	BUREAU OF PROGRAMMING - PROJECT STUDIES - CONSULTANT STUDIES UNIT/ PROGRAM MANAGEMENT	S	500,000	P.E. (PHASE I) 1-79046-50 P.E. PROJECT MANAGERS
					MISCELLANEOUS IMPROVEMENTS
VARIOUS	DISTRICT-WIDE	BUREAU OF PROGRAMMING - ENVIRONMENTAL STUDIES UNIT	S	500,000	P.E. (PHASE I) 1-79049-30 P.E. PROJECT MANAGERS
					MISCELLANEOUS IMPROVEMENTS
/ARIOUS	DISTRICT-WIDE	BUREAU OF PROGRAMMING - VARIOUS ENVIRONMENTAL STUDIES PROJECT MANAGEMENT	S	250,000	P.E. (PHASE I) 1-79046-51 P.E. PROJECT MANAGERS
					MISCELLANEOUS IMPROVEMENTS
/ARIOUS	DISTRICT-WIDE	BUREAU OF PROGRAMMING - VARIOUS ENVIRONMENTAL STUDIES PROJECT MANAGEMENT	S	250,000	P.E. (PHASE I) 1-79046-59 P.E. PROJECT MANAGERS
					MISCELLANEOUS IMPROVEMENTS
VARIOUS	DISTRICT-WIDE	BUREAU OF PROGRAMMING - VARIOUS GEOMETRIC PROGRAM MANAGEMENT	S	500,000	P.E. (PHASE I) 1-79046-57 P.E. PROJECT MANAGERS
					MISCELLANEOUS IMPROVEMENTS
VARIOUS	DISTRICT-WIDE	BUREAU OF PROGRAMMING - PROJECT STUDIES - GEOMETRICS	S	500,000	P.E. (PHASE I) 1-79046-80 MISCELLANEOUS IMPROVEMENTS
					WIGGELLANEOUS IWPROVEWENTS

District 1

Route/ City	County	Location	Type Of Funds	Estimated Cost (Dollars)	Type of Work / TAMP	Project Nbr
/ARIOUS	DISTRICT-WIDE	BUREAU OF TRAFFIC - SCAT STUDIES	S	400,000	P.E. (PHASE I) MISCELLANEOUS IMPROVEM	1-79043-0310 ENTS
VARIOUS	DISTRICT-WIDE	BUREAU OF TRAFFIC - SCAT STUDIES	S	400,000	P.E. (PHASE II) MISCELLANEOUS IMPROVEM	1-79043-4700 ENTS
/ARIOUS	DISTRICT-WIDE	BUREAU OF TRAFFIC - SIGNAL DESIGN	S	300,000	P.E. (PHASE II) MISCELLANEOUS IMPROVEM	1-79043-3610 ENTS
/ARIOUS	DISTRICT-WIDE	BUREAU OF TRAFFIC - SIGNAL DESIGN	S	200,000	P.E. (PHASE II) MISCELLANEOUS IMPROVEM	1-79044-0201 ENTS
VARIOUS	DISTRICT-WIDE	BUREAU OF TRAFFIC - OVERHEAD SIGN STRUCTURE & HIGH MAST TOWER STRUCTURAL INSPECTIONS	S	500,000	P.E. (PHASE II)	1-79044-0310
/ARIOUS	DISTRICT-WIDE	BUREAU OF TRAFFIC - TRAFFIC STUDIES	S	400,000	MISCELLANEOUS IMPROVEM P.E. (PHASE I) MISCELLANEOUS IMPROVEM	1-79043-4200
VARIOUS	DISTRICT-WIDE	BUREAU OF TRAFFIC - OPERATIONS PAVEMENT MARKING OTHER TRAFFIC CONTROL	S	200,000	P.E. (PHASE II)	1-79043-4500
					MISCELLANEOUS IMPROVEM	ENTS
ARIOUS	DISTRICT-WIDE	BUREAU OF ELECTRICAL - VARIOUS PUMP STATIONS	S	250,000	P.E. (PHASE II)	1-79045-2340
					MISCELLANEOUS IMPROVEM	ENTS
/ARIOUS	DISTRICT-WIDE	BUREAU OF TRAFFIC - VARIOUS TRAFFIC PERMITS MANAGEMENT	S	350,000	P.E. (PHASE II)	1-79045-2330
					MISCELLANEOUS IMPROVEM	ENTS
/ARIOUS	DISTRICT-WIDE	BUREAU OF DESIGN - VARIOUS PLAN PREPARATION - STRUCTURES	S	500,000	P.E. (PHASE II)	1-79042-0085
					MISCELLANEOUS IMPROVEM	ENTS
/ARIOUS	DISTRICT-WIDE	BUREAU OF DESIGN - VARIOUS PLAN PREPARATION - STRUCTURES	S	1,000,000	P.E. (PHASE II)	1-79042-0120
					MISCELLANEOUS IMPROVEM	ENTS
ARIOUS	DISTRICT-WIDE	BUREAU OF DESIGN - VARIOUS PLAN PREPARATION - STRUCTURES	S	1,000,000	P.E. (PHASE II)	1-79042-0135
					MISCELLANEOUS IMPROVEM	ENTS

District 1

		District				
Route/ City	County	Location	Type Of Funds	Estimated Cost (Dollars)	Type of Work / TAMP	Project Nbr
VARIOUS	DISTRICT-WIDE	BUREAU OF DESIGN - VARIOUS PLAN PREPARATION - STRUCTURES	S	250,000	P.E. (PHASE II)	1-79042-1500
					MISCELLANEOUS IMPROVEM	ENTS
VARIOUS	DISTRICT-WIDE	BUREAU OF DESIGN - VARIOUS PLAN PREPARATION - ROADWAYS	S	1,000,000	P.E. (PHASE II)	1-79042-0035
					MISCELLANEOUS IMPROVEM	ENTS
VARIOUS	DISTRICT-WIDE	BUREAU OF DESIGN - VARIOUS PLAN PREPARATION - ROADWAYS	S	1,000,000	P.E. (PHASE II)	1-79042-0075
					MISCELLANEOUS IMPROVEM	ENTS
VARIOUS	DISTRICT-WIDE	BUREAU OF DESIGN - VARIOUS PLAN PREPARATION	S	500,000	P.E. (PHASE II)	1-79042-3000
					MISCELLANEOUS IMPROVEM	ENTS
VARIOUS	DISTRICT-WIDE	BUREAU OF DESIGN - VARIOUS ROADWAYS AND STRUCTURES	S	750,000	P.E. (PHASE II)	1-79042-3802
					MISCELLANEOUS IMPROVEM	ENTS
VARIOUS	DISTRICT-WIDE	BUREAU OF DESIGN - VARIOUS INTERSTATE STRUCTURES	S	1,250,000	P.E. (PHASE II)	1-79042-0320
					MISCELLANEOUS IMPROVEM	ENTS
VARIOUS	DISTRICT-WIDE	BUREAU OF DESIGN - VARIOUS INTERSTATE STRUCTURES	S	1,250,000	P.E. (PHASE II)	1-79042-1620
					MISCELLANEOUS IMPROVEM	ENTS
VARIOUS	DISTRICT-WIDE	BUREAU OF DESIGN - STRUCTURES (NON-INTERSTATE)	S	1,000,000	P.E. (PHASE II)	1-79042-0820
					MISCELLANEOUS IMPROVEM	ENTS
VARIOUS	DISTRICT-WIDE	BUREAU OF DESIGN - VARIOUS HAZARDOUS WASTE ASSESSMENT	S	1,000,000	P.E. (PHASE II)	1-79042-0520
					MISCELLANEOUS IMPROVEM	ENTS
VARIOUS	DISTRICT-WIDE	BUREAU OF DESIGN - VARIOUS HAZARDOUS WASTE ASSESSMENT	S	250,000	P.E. (PHASE II)	1-79042-0620
					MISCELLANEOUS IMPROVEM	ENTS
VARIOUS	DISTRICT-WIDE	BUREAU OF DESIGN - VARIOUS HAZARDOUS WASTE ASSESSMENT	S	1,000,000	P.E. (PHASE II)	1-79042-1020
					MISCELLANEOUS IMPROVEM	ENTS
VARIOUS	DISTRICT-WIDE	BUREAU OF DESIGN - VARIOUS SUE	S	1,000,000	P.E. (PHASE II) MISCELLANEOUS IMPROVEM	1-79042-0930
					WISCELLANEOUS IMPROVEN	

District 1

		Í	Туре	Estimated		
Route/ City	County	Location	Of Funds	Cost (Dollars)	Type of Work / TAMP	Project Nbr
VARIOUS	DISTRICT-WIDE	BUREAU OF DESIGN - VARIOUS SUE	S	750,000	P.E. (PHASE II) MISCELLANEOUS IMPROVEM	1-79042-4202 ENTS
VARIOUS	DISTRICT-WIDE	BUREAU OF DESIGN - VARIOUS SUE	S	1,750,000	P.E. (PHASE II) MISCELLANEOUS IMPROVEM	1-79042-4320 ENTS
VARIOUS	DISTRICT-WIDE	BUREAU OF DESIGN - VARIOUS SUE	S	1,000,000	P.E. (PHASE II) MISCELLANEOUS IMPROVEM	1-79042-4710 ENTS
VARIOUS	DISTRICT-WIDE	BUREAU OF DESIGN - VARIOUS HAZARDOUS WASTE ASSESSMENT	S	2,000,000	P.E. (PHASE II)	1-79042-2810
VARIOUS	DISTRICT-WIDE	BUREAU OF DESIGN - VARIOUS HAZARDOUS WASTE ASSESSMENT	S	2,000,000	MISCELLANEOUS IMPROVEM P.E. (PHASE II)	1-79042-3920
VARIOUS					MISCELLANEOUS IMPROVEM	
VARIOUS	DISTRICT-WIDE	BUREAU OF DESIGN - PROGRAM MANAGEMENT	S	1,000,000	P.E. (PHASE II) MISCELLANEOUS IMPROVEM	1-79042-4010
VARIOUS	DISTRICT-WIDE	BUREAU OF MAINTENANCE - VARIOUS BRIDGE INSPECTIONS	S	204,000	P.E. (PHASE II)	1-79050-0310
					MISCELLANEOUS IMPROVEM	ENTS
VARIOUS	DISTRICT-WIDE	BUREAU OF DESIGN - VARIOUS PROJECT SUPPORT	S	2,000,000	P.E. (PHASE II)	1-79042-0420
					MISCELLANEOUS IMPROVEM	ENTS
VARIOUS	DISTRICT-WIDE	BUREAU OF MATERIALS - VARIOUS QUALITY ASSURANCE TESTING	S	500,000	P.E. (PHASE I)	1-79049-1820
					MISCELLANEOUS IMPROVEM	ENTS
VARIOUS	DISTRICT-WIDE	BUREAU OF MATERIALS - VARIOUS QUALITY ASSURANCE TESTING	S	500,000	CONSTRUCTION ENGINEERING	1-79049-1900
					MISCELLANEOUS IMPROVEM	ENTS
VARIOUS	DISTRICT-WIDE	BUREAU OF LAND ACQUISITION - PROJECT MANAGERS CONSULTANT	S	200,000	P.E. PROJECT MANAGERS	1-79047-1220
					MISCELLANEOUS IMPROVEM	ENTS
VARIOUS	DISTRICT-WIDE	BUREAU OF LAND ACQUISITION - VARIOUS PE ROW (LAND SURVEYING)	S	200,000	P.E. (ROW)	1-79047-0215
		· · · ·			MISCELLANEOUS IMPROVEM	ENTS

District 1

Route/ City	County	Location	Type Of Funds	Estimated Cost (Dollars)	Type of Work / TAMP	Project Nbr
VARIOUS	DISTRICT-WIDE	BUREAU OF LAND ACQUISITION - VARIOUS PE ROW (LAND SURVEYING)	S	200,000	P.E. (ROW)	1-79047-0230
					MISCELLANEOUS IMPROVEME	INTS
VARIOUS	DISTRICT-WIDE	BUREAU OF LAND ACQUISITION - VARIOUS PE ROW (LAND SURVEYING)	S	500,000	P.E. (ROW)	1-79047-0210
					MISCELLANEOUS IMPROVEME	INTS
VARIOUS	DISTRICT-WIDE	LOCAL ROADS CONSULTANT	S	750,000	P.E. PROJECT MANAGERS	1-80024-0300
					MISCELLANEOUS IMPROVEME	INTS
WILLOW RD NORTHBROOK GLENVIEW	СООК	AT W FORK N BRANCH CHICAGO RIVER (Bridges: 016-0534)	NHPP, S	600,000	P.E. (PHASE II)	1-72414-0330
					RECONSTRUCTION - BRIDGES	6

STATE LAND ACQUISITION PROJECTS

Interstates

I 55	WILL	ILL 129 TO LORENZO RD	NHPP, S	3,500,000	LAND ACQUISITION REHABILITATION - PAVEMENTS	1-77633-0511
I 55 ROMEOVILLE	WILL	AT AIRPORT RD / LOCKPORT RD	NHPP, S	3,000,000	LAND ACQUISITION	1-79214-0400
					INITIAL CONSTRUCTION - PAVE	IVIEIN I S
I 55 ROMEOVILLE	WILL	AT ILL 126	NHPP, S	3,000,000	LAND ACQUISITION	1-79214-1400
					INITIAL CONSTRUCTION - PAVE	MENTS
I 57 MARKHAM	COOK	AT US 6 (159TH ST) (Bridges: 016-1013)	S	200,000	LAND ACQUISITION	1-79404-0400
					REHABILITATION - BRIDGES	
I 80	WILL	AT FRANCIS RD (Bridges: 099-0205)	S	50,000	LAND ACQUISITION	1-79972-0400
					<b>RECONSTRUCTION - BRIDGES</b>	
I 80 TINLEY PARK	СООК	AT OAK PARK AVE (Bridges: 016-0927)	S	300,000	LAND ACQUISITION	1-79757-0400
					REHABILITATION - BRIDGES	

District 1

			-			
Route/ City	County	Location	Type Of Funds	Estimated Cost (Dollars)	Type of Work / TAMP	Project Nbr
I 94 US 41 EDENS EXPWY NORTHFIELD	СООК	AT WINNETKA RD (Bridges: 016-0923)	S	200,000	LAND ACQUISITION	1-75746-0140
					<b>RECONSTRUCTION - BRIDGES</b>	
I 94 BISHOP FORD EXPWY DOLTON	СООК	AT MICHIGAN CITY RD (Bridges: 016-1068)	S	100,000	LAND ACQUISITION	1-79979-0300
202.0.0					RECONSTRUCTION - BRIDGES	
I 290 EISENHOWER EXPWY CHICAGO	СООК	AT LEAVITT ST (Bridges: 016-2079)	S	15,000	LAND ACQUISITION	1-80596-0310
CHICAGO					REHABILITATION - BRIDGES	
I 290 EISENHOWER EXPWY CHICAGO	СООК	AT OGDEN AVE (Bridges: 016-0235)	S	100,000	LAND ACQUISITION	1-80592-0300
CHICAGO					RECONSTRUCTION - BRIDGES	
I 290 EISENHOWER EXPWY CHICAGO	СООК	AT ASHLAND AVE (Bridges: 016-0783)	S	225,000	LAND ACQUISITION	」 1-80593-0300
CHICAGO					REHABILITATION - BRIDGES	
U.S. Routes						
US 14 DEMPSTER ST	COOK	OZARK ST TO ILL 43 (WAUKEGAN RD)	S	125,000	LAND ACQUISITION	1-79267-0411
MORTON GROVE					MAINTENANCE - PAVEMENTS	
US 20 LAKE ST	COOK	AT OAK AVE & AT BARTLETT RD	CMAQ, S	225,000	LAND ACQUISITION	1-78551-0400
BARTLETT					MISCELLANEOUS IMPROVEME	NTS
US 52	WILL	RIVER RD TO HOUBOLT RD	STP, S	1,500,000	LAND ACQUISITION	1-79967-2412
JEFFERSON ST SHOREWOOD JOLIET			- , -	,,		
					INITIAL CONSTRUCTION DAVE	

**INITIAL CONSTRUCTION - PAVEMENTS** 

Page 1 - 32

Route/ City	County	Location	Type Of Funds	Estimated Cost (Dollars)	Type of Work / TAMP	Project Nbr	
Illinois Routes							
ILL 7 SOUTHWEST HWY PALOS PARK	СООК	131ST ST TO 135TH ST	S	1,360,000	LAND ACQUISITION	1-77823-0531	
					RECONSTRUCTION - PAVEME	NTS	
ILL 31 FRONT ST MC HENRY PRAIRIE GROVE CRYSTAL LAKE RINGWOOD	MCHENRY	S OF ILL 120 (BELVIDERE RD) TO N OF ILL 176 (TERRA COTTA AVE) & DRAINAGE DITCH 4 MI S OF US 12 (Bridges: 056-0230, 056-0229, 056-0228, 056-0100, 056-0101, 056-0322, 056-0323, 056-0227)	NHPP, S	8,000,000	LAND ACQUISITION	1-75939-1511	
					INITIAL CONSTRUCTION - PAVEMENTS		
ILL 31 LAKE ST NORTH AURORA	KANE	AT I-88 RAMPS	S	100,000	LAND ACQUISITION	1-79905-0300	
					MISCELLANEOUS IMPROVEMENTS		
ILL 38 ROOSEVELT RD WHEATON WINFIELD	DUPAGE	AT COUNTY FARM RD (Bridges: 022-0145)	NHPP, S	1,300,000	LAND ACQUISITION	1-77096-0001	
					MISCELLANEOUS IMPROVEM	ENTS	
ILL 43 HARLEM AVE BEDFORD PARK	СООК	AT BRC RR (65TH ST) (Bridges: 016-NEW#)	NHPP, S	10,000,000	LAND ACQUISITION	1-78770-0420	
					INITIAL CONSTRUCTION - BRI	DGES	
ILL 50 CICERO AVE UNIVERSITY PARK	WILL	AT GOVERNORS HWY & AT DRALLE RD	S	200,000	LAND ACQUISITION	1-79906-0400	
					MISCELLANEOUS IMPROVEM	ENTS	
ILL 64 NORTH AVE CAMPTON HILLS	KANE	RENAUX BLVD TO BONNIE DR & AT BROWN RD	S	450,000	LAND ACQUISITION	1-80247-0300	
					MISCELLANEOUS IMPROVEM	ENTS	

Page 1 - 33

		District				
Route/ City	County	Location	Type Of Funds	Estimated Cost (Dollars)	Type of Work / TAMP	Project Nbr
Other Roads & Str	reets					
VARIOUS	СООК	VARIOUS LOCATIONS (ADA RAMPS) (CHICAGO)	S	300,000	LAND ACQUISITION	1-78752-0640
VARIOUS	KANE	VARIOUS LOCATIONS (ADA RAMPS)	S	384,000	LAND ACQUISITION	1-78752-0511
	LAKE					
	MCHENRY					
	MOLENICI				MISCELLANEOUS IMPROVEME	NTS
WASHINGTON BLVD RIVER FOREST	COOK	AT DES PLAINES RIVER (Bridges: 016-0950)	S	50,000	LAND ACQUISITION	1-79976-0411
					RECONSTRUCTION - BRIDGES	;
WOOD ST MARKHAM HAZEL CREST DIXMOOR HARVEY	СООК	N OF LITTLE CALUMET RIVER TO S OF US 6 (159TH STREET)	S	2,280,000	LAND ACQUISITION	1-90046-0162
					INITIAL CONSTRUCTION - PAVE	EMENTS
		LOCAL CONSTRUCTION	N PROJEC	CTS		
US 30 143RD ST PLAINFIELD	WILL	LINCOLN HWY TO ILL 59 (Sec. # 06-00040-00-FP)	NHFP, STP, L	42,632,000	RECONSTRUCTION 1.00 Miles	1-20871-0000
					RECONSTRUCTION - PAVEMEN	NTS
US 41 WILMETTE	COOK	AT LAKE AVE (Sec. # 19-00203-00-CH)	STP, S, L	1,206,000	TRAF SIGNAL MODERNIZATION	1-22299-0000
					MISCELLANEOUS IMPROVEME	NTS
US 41 CHICAGO	СООК	AT N LAKE SHORE DR (Bridges: 016-6185) (Sec. # 07-E6147-00-BR)	STP	22,899,000	BRIDGE REPLACEMENT	1-10289-0000
					<b>RECONSTRUCTION - BRIDGES</b>	;
US 41 MARQUETTE AVE SOUTH SHORE DR JEFFREY AVE CHICAGO	COOK	US 41 / MARQUETTE DR: LA RABIDA DR TO SOUTH SHORE DR; SOUTH SHORE DR: MARQUETTE DR TO 67TH ST; JEFFREY AVE: 67TH ST TO 68TH ST (Sec. # 19-B7203-02-PV)	S	46,000,000	RECONSTRUCTION MISCELLANEOUS 0.56 Miles	」 1-22302-0000
		(			RECONSTRUCTION - PAVEMEN	ITS

Page 1 - 34

		Bistrict				
Route/ City	County	Location	Type Of Funds	Estimated Cost (Dollars)	Type of Work / TAMP	Project Nbr
ILL 19 IRVING PARK RD ITASCA	DUPAGE	E OF EICKLEMANN DR TO RUSH ST (Sec. # 12-00060-00-SP)	STP, L	611,000	INTERSECTION IMPROVEMENT TRAF SIGNAL MODERNIZATION	1-21552-0000
					MISCELLANEOUS IMPROVEME	NTS
ILL 19 IRVING PARK RD STREAMWOOD	СООК	AT BARTLETT RD (Sec. # 10-00055-01-WR)	STP, S, L	4,853,000	INTERSECTION RECONSTN	1-22310-0000
					RECONSTRUCTION - PAVEMEN	ITS
ILL 50 ILL 83 CICERO AVE CRESTWOOD	СООК	128TH ST TO 143RD ST (Sec. # 14-00033-00-SP)	STP, L	1,168,000	INTERSECTION IMPROVEMENT LIGHTING SIDEWALKS LANDSCAPING	1-21722-0000
					MISCELLANEOUS IMPROVEME	NTS
17TH AVE MELROSE PARK	СООК	AT SILVER CREEK S OF ILL 64 (Bridges: 016-7476) (Sec. # 16-00130-00-BR)	STP, L	1,750,000	BRIDGE REPLACEMENT	1-22017-0000
					<b>RECONSTRUCTION - BRIDGES</b>	]
25TH AVE SCHILLER PARK	СООК	LAWRENCE AVE TO WAVELAND AVE (Sec. # 19-00083-00-PV)	STP, L	940,000	STANDARD OVERLAY 1.52 Miles	1-22229-0000
					REHABILITATION - PAVEMENTS	
80TH AVE TINLEY PARK MOKENA	WILL	183RD ST TO 191ST ST (Sec. # 06-00122-16-FP)	STP, L	43,868,000	ADDITIONAL LANES 1.05 Miles	1-22311-0000
					INITIAL CONSTRUCTION - PAVE	MENTS
87TH ST DARIEN	DUPAGE	AT WOODWARD AVE (Sec. # 13-00253-01-CH)	STP, L	4,104,000	INTERSECTION IMPROVEMENT	1-21831-0000
					MISCELLANEOUS IMPROVEME	NTS
ABE ST JOLIET	WILL	AT SPRING CREEK 0.3 MI N OF JACKSON ST (Bridges: 099-6459) (Sec. # 14-00475-00-BR)	STP, L	2,500,000	BRIDGE REPLACEMENT	1-21563-0000
		(,			RECONSTRUCTION - BRIDGES	]
AUSTIN BLVD CICERO	COOK	CERMAK RD TO 29TH ST (Sec. # 14-00224-00-RS)	STP, L	1,651,000	STANDARD OVERLAY 0.80 Miles	1-22015-0000
					REHABILITATION - PAVEMENTS	
BAKER RD	WILL	AT JACKSON CREEK 0.4 MI E OF US 52 (Bridges: 099-3154) (Sec. # 14-12112-01-BR)	STP, L	1,000,000	BRIDGE REPLACEMENT	1-21708-0000
					RECONSTRUCTION - BRIDGES	]

Page 1 - 35

		District				
Route/ City	County	Location	Type Of Funds	Estimated Cost (Dollars)	Type of Work / TAMP	Project Nbr
BALMORAL AVE WESTCHESTER	СООК	ROOSEVELT RD TO CANTERBURY ST (Sec. # 17-00084-00-PV)	STP, L	1,650,000	RECONSTRUCTION 0.50 Miles	1-22125-0000
					RECONSTRUCTION - PAVEMEN	ITS
BELVIDERE ST WAUKEGAN	LAKE	OVER CNW RR & ILL 137 (Bridges: 049-0150) (Sec. # 08-00232-00-BR)	STP, L	2,700,000	BRIDGE REPLACEMENT	1-20484-0000
					<b>RECONSTRUCTION - BRIDGES</b>	i
BRICKVALE DR ELK GROVE VILLAGE	COOK DUPAGE	AT WILLOW CREEK 0.1 MI S OF DEVON AVE (Bridges: 022-7470) (Sec. # 15-00061-00-BR)	STP, L	1,321,000	CULVERT REPLACEMENT	1-21811-0000
					RECONSTRUCTION - BRIDGES	
BROADWAY ST / 19TH AVE MELROSE PARK	СООК	AT SILVER CREEK S OF ILL 64 (Bridges: 016-7477) (Sec. # 16-00131-00-BR)	STP, L	1,200,000	BRIDGE REPLACEMENT	1-22018-0000
		(366. # 10-00131-00-BR)			RECONSTRUCTION - BRIDGES	
BURNHAM AVE CALUMET CITY	СООК	SIBLEY BLVD TO E 154TH ST (Sec. # 12-00153-00-LT)	STP, L	546,000	LIGHTING	1-21372-0000
					MISCELLANEOUS IMPROVEME	NTS
CEDAR RD HOMER GLEN	WILL	AT SPRING CREEK 1.1 MI N OF US 6 (Bridges: 099-3022) (Sec. # 01-00051-04-BR)	STP, L	2,064,000	BRIDGE REPLACEMENT	1-10354-0000
					<b>RECONSTRUCTION - BRIDGES</b>	
CENTRAL AVE HIGHLAND PARK	LAKE	AT UNNAMED RAVINE 0.1 MI W OF LAKE MICHIGAN (Bridges: 049-6554) (Sec. # 15-00123-00-BR)	STP, L	1,210,000	BRIDGE REPLACEMENT	1-21802-0000
					RECONSTRUCTION - BRIDGES	
CENTRAL AVE WESTERN SPRINGS	СООК	BURLINGTON AVE TO 47TH ST (Sec. # 16-00094-00-PV)	STP, L	2,991,000	RECONSTRUCTION 0.27 Miles	1-22021-0000
					RECONSTRUCTION - PAVEMEN	ITS
CLAVEY RD HIGHLAND PARK	LAKE	AT SKOKIE DITCH 0.4 MI E OF US 41 (Bridges: 049-6586) (Sec. # 15-00125-00-PV)	STP, L	10,252,000	BRIDGE REPLACEMENT	1-21849-0000
		•			RECONSTRUCTION - BRIDGES	
COOMBS RD	KANE	OVER DM&E RR 0.1 MI N OF HIGHLAND RD (Bridges: 045-3124) (Sec. # 16-08112-01-BR)	STP, L	1,890,000	BRIDGE REPLACEMENT	1-21967-0000
					RECONSTRUCTION - BRIDGES	
					E.	

Page 1 - 36

		2.00.000				
Route/ City	County	Location	Type Of Funds	Estimated Cost (Dollars)	Type of Work / TAMP	Project Nbr
CORNELL DR STONY ISLAND AVE MARQUETTE DR CHICAGO	СООК	CORNELL DR & STONY ISLAND AVE: 64TH ST TO 68TH ST; MARQUETTE DR: STONY ISLAND AVE TO RICHARDS DR (Sec. # 19-B7203-01-PV)	S	20,000,000	RECONSTRUCTION 0.94 Miles	1-22301-0000
					RECONSTRUCTION - PAVEME	NTS
DAUBERMAN RD EXT	KANE	US 30 TO GRANART RD (Sec. # 15-00277-01-BR)	STP, L	10,415,000	NEW CONSTRUCTION 0.62 Miles	1-22247-0000
					INITIAL CONSTRUCTION - PAV	'EMENTS
DIVISION ST BLUE ISLAND	COOK	VERMONT ST TO BROADWAY ST (Sec. # 16-00169-00-RS)	STP, L	636,000	STANDARD OVERLAY 0.34 Miles	1-22070-0000
					REHABILITATION - PAVEMENT	S
E BRANCH DUPAGE RIVER TRAIL	DUPAGE	BENEDICTINE CONNECTOR (Sec. # 08-00002-03-BT)	STP, L	2,410,000	BIKEWAY	1-20096-0010
					MISCELLANEOUS IMPROVEM	ENTS
E FULLERTON AVE NORTHLAKE	COOK	WOLF RD TO GENEVA AVE (Sec. # 20-00097-00-RS)	STP, L	773,000	STANDARD OVERLAY 0.75 Miles	1-22357-0000
					REHABILITATION - PAVEMENT	S
E STATE ST GENEVA	KANE	FOX RIVER TO KIRK RD (Sec. # 05-00102-00-PV)	STP, S, L	9,846,000	RECONSTRUCTION 1.31 Miles	1-22246-0000
					RECONSTRUCTION - PAVEME	NTS
E WILSON ST PRAIRIE ST BATAVIA	KANE	E WILSON ST: VAN BUREN ST TO S COLLEGE ST; PRAIRIE ST: STATE ST TO BNSF RR (Sec. # 16-00086-01-FP)	STP, L	1,983,000	INTERSECTION RECONSTN	1-22293-0000
					RECONSTRUCTION - PAVEME	NTS
EVERETT RD LAKE FOREST	LAKE	AT ILL 43 (WAUKEGAN RD) (Sec. # 11-00091-00-CH)	STP, L	2,519,000	CHANNELIZATION	1-22138-0000
		```			MISCELLANEOUS IMPROVEM	ENTS
EXCHANGE ST CRETE	WILL	CRETE RD TO ILL 394 (Sec. # 11-00047-00-FP)	STP, L	883,000	RECONSTRUCTION 1.60 Miles	1-21245-0000
					RECONSTRUCTION - PAVEME	NTS
FARNSWORTH AVE AURORA	KANE	AT INDIAN CREEK (Bridges: 045-6011) (Sec. # 18-00324-00-BR)	STP, L	2,000,000	BRIDGE REPLACEMENT	1-22177-0000
		·····			<b>RECONSTRUCTION - BRIDGE</b>	S

Page 1 - 37

	1	1	<b>T</b>	Cotivestad		
Route/ City	County	Location	Type Of Funds	Estimated Cost (Dollars)	Type of Work / TAMP	Project Nbr
FRANKLIN AVE WILLIAMS DR BELMONT AVE FRANKLIN PARK	COOK	FRANKLIN AVE: RUNGE ST TO MANNHEIM RD; WILLIAMS DR: FRANKLIN AVE TO BELMONT AVE; BELMONT AVE: WILLIAMS DR TO MANNHEIM RD (Sec. # 17-00083-00-PV)	NHFP, L	11,400,000	RECONSTRUCTION 1.66 Miles	1-22088-0000
					RECONSTRUCTION - PAVEMEI	NTS
FRANKLIN AVE WILLIAMS DR BELMONT AVE FRANKLIN PARK	СООК	FRANKLIN AVE: RUNGE ST TO MANNHEIM RD; WILLIAMS DR: FRANKLIN AVE TO BELMONT AVE; BELMONT AVE: WILLIAMS DR TO MANNHEIM RD (Sec. # 17-00083-00-PV)	NHFP, L	15,425,000	ADDITIONAL LANES 1.66 Miles	1-22088-0020
					INITIAL CONSTRUCTION - PAV	EMENTS
GENEVA RD	DUPAGE	AT W BRANCH DUPAGE RIVER 0.1 MI W OF WINFIELD RD (Bridges: 022-3001) (Sec. # 18-00206-10-BR)	STP, L	3,960,000	BRIDGE SUPERSTRUCTURE	1-22141-0000
		, , , , , , , , , , , , , , , , , , ,			REHABILITATION - BRIDGES	
GOULD ST BEECHER	WILL	PENFIELD ST TO INDIANA AVE (Sec. # 20-00024-00-RS)	STP, L	200,000	STANDARD OVERLAY 0.12 Miles	1-22364-0000
					REHABILITATION - PAVEMENTS	6
GREEN BAY RD LAKE BLUFF	LAKE	OVER UP RR 0.6 MI S OF ILL 176 (Bridges: 049-6802) (Sec. # 18-00039-01-BR)	STP, L	1,800,000	BRIDGE SUPERSTRUCTURE	1-22274-0000
		, , , , , , , , , , , , , , , , , , ,			REHABILITATION - BRIDGES	
GREEN BAY RD HIGHLAND PARK	LAKE	CENTRAL AVE TO CLAVEY RD (Sec. # 15-00126-00-PV)	STP, L	11,000,000	RECONSTRUCTION 1.99 Miles	1-22026-0000
					RECONSTRUCTION - PAVEMEI	NTS
GREENWOOD AVE WAUKEGAN	LAKE	OVER UP RR (Bridges: 049-9952) (Sec. # 20-00243-00-BR)	STP, L	3,275,000	BRIDGE REPLACEMENT	1-22363-0000
					RECONSTRUCTION - BRIDGES	6
HOBSON RD WOODRIDGE	DUPAGE	WOODRIDGE DR TO JANES AVE (Sec. # 16-00146-00-SW)	STP, L	956,000	SIDEWALKS	1-22289-0000
					MISCELLANEOUS IMPROVEME	INTS
HUNTER RD	MCHENRY	AT LITTLE BEAVER CREEK 0.5 MI W OF WHITE OAKS RD (Bridges: 056-3034) (Sec. # 18-00481-00-BR)	STP, L	1,000,000	BRIDGE REPLACEMENT	1-22241-0000
					RECONSTRUCTION - BRIDGES	

Page 1 - 38

Route/ City	County	Location	Type Of Funds	Estimated Cost (Dollars)	Type of Work / TAMP	Project Nbr
ILLINOIS PRAIRIE PATH WARRENVILLE	DUPAGE	ROCKWELL ST TO BATAVIA RD (Sec. # 19-00039-00-BT)	STP, L	457,000	BIKEWAY	1-22292-0000
					MISCELLANEOUS IMPROVEME	NTS
JACKSON BLVD FOREST PARK	СООК	MADISON ST TO DES PLAINES AVE (Sec. # 20-00116-00-RS)	STP, L	475,000	STANDARD OVERLAY 0.34 Miles	1-22355-0000
					REHABILITATION - PAVEMENTS	3
JOHNSON RD THAYER RD	MCHENRY	AT NIPPERSINK CREEK (Bridges: 056-3128, 056-3115) (Sec. # 18-00488-00-BR)	STP	2,400,000	BRIDGE REPLACEMENT	1-22251-0000
					RECONSTRUCTION - BRIDGES	i
KANKAKEE ST WILMINGTON	WILL	AT FORKED CREEK 0.3 MI N OF ILL 53 (Bridges: 099-7100) (Sec. # 11-00044-00-BR)	STP, L	994,000	BRIDGE REPLACEMENT	1-21171-0000
		(360. # 11-000++-00-DI()			RECONSTRUCTION - BRIDGES	;
KAUTZ RD ST. CHARLES GENEVA WEST CHICAGO	KANE DUPAGE	SWENSON AVE TO 0.3 MI N OF ILL 38 (ROOSEVELT RD) (Sec. # 19-00117-00-PV)	STP, L	4,934,000	RECONSTRUCTION 1.54 Miles	1-22362-0000
WEST CHICAGO					RECONSTRUCTION - PAVEMEN	NTS
KIRK RD	KANE	OVER UP RR 0.3 MI S OF ILL 38 (ROOSEVELT RD) (Bridges: 045-3096) (Sec. # 12-00192-04-BR)	STP, L	19,000,000	BRIDGE REPLACEMENT	1-21408-0000
					RECONSTRUCTION - BRIDGES	;
LAKEVIEW PKWY VERNON HILLS	LAKE	CENTER DR TO FAIRWAY DR (Sec. # 98-00026-02-WR)	STP, L	4,651,000	STANDARD OVERLAY WIDENING EXISTING PAVEMENT 0.70 Miles	1-20864-0000
					REHABILITATION - PAVEMENTS	5
LAMBERT RD	DUPAGE	WOODCROFT DR TO BUTTERFIELD RD (Sec. # 19-05121-00-PV)	STP, L	1,061,000	RECONSTRUCTION 0.44 Miles	1-22358-0000
					RECONSTRUCTION - PAVEMEN	ITS
LEMONT RD 87TH ST DARIEN	DUPAGE	LEMONT RD: 83RD ST TO 87TH ST; 87TH ST: HAVENS DR TO LEMONT RD (Sec. # 16-00232-00-CH)	STP, L	5,826,000	CHANNELIZATION	1-22366-0000
		````			MISCELLANEOUS IMPROVEME	NTS
					B.	

Page 1 - 39

District 1

Route/ City	County	Location	Type Of Funds	Estimated Cost (Dollars)	Type of Work / TAMP	Project Nbr
MAIN ST CRYSTAL LAKE	MCHENRY	ILL 176 TO UP RR (Sec. # 15-00124-00-PV)	STP, S, L	3,255,000	RECONSTRUCTION 0.32 Miles	1-21914-0000
					RECONSTRUCTION - PAVEME	NTS
MAIN ST GLEN ELLYN	DUPAGE	S OF LINDEN ST TO ANTHONY ST (Sec. # 16-00080-00-RS)	STP, L	289,000	STANDARD OVERLAY 0.28 Miles	1-21926-0000
					REHABILITATION - PAVEMENTS	3
MELODY LN WOODSTOCK	MCHENRY	AT SILVER CREEK 0.1 MI W OF ILL 47 (Bridges: 056-6951) (Sec. # 19-00115-00-BR)	STP, L	1,000,000	BRIDGE REPLACEMENT	1-22263-0000
		•			RECONSTRUCTION - BRIDGES	3
MUIRHEAD RD	KANE	OVER CC&P RR 0.5 MI N OF BOWES RD (Bridges: 045-3132) (Sec. # 17-12082-01-BR)	STP, L	1,500,000	BRIDGE REPLACEMENT	1-22085-0000
		(000. # 11 12002 01 210)			RECONSTRUCTION - BRIDGES	8
N AURORA RD NAPERVILLE	DUPAGE	UNDER EJ&E RR 1.3 MI E OF ILL 59 (Bridges: 022-9950) (Sec. # 06-00133-00-BR)	STP, L	13,579,000	BRIDGE REPLACEMENT	1-22359-0000
					RECONSTRUCTION - BRIDGES	3
N BALDWIN RD PALATINE	СООК	AT BUFFALO CREEK 0.4 MI N OF DUNDEE (Bridges: 016-8217) (Sec. # 19-00105-00-BR)	STP, L	750,000	CULVERT REPLACEMENT	1-22267-0000
		(,			RECONSTRUCTION - BRIDGES	6
OLD RIVER RD SCHILLER PARK	COOK	AT ILL 19 (IRVING PARK RD) (Sec. # 15-00082-00-CH)	STP, L	827,000	INTERSECTION IMPROVEMEN	Г 1-21906-0000
					MISCELLANEOUS IMPROVEME	ENTS
PARK AVE W HIGHLAND PARK	LAKE	AT SKOKIE DITCH (Bridges: 049-6592) (Sec. # 13-00122-00-BR)	STP, L	4,004,000	BRIDGE REPLACEMENT	1-21532-0000
					RECONSTRUCTION - BRIDGES	6
PROVISO DR BERKELEY	COOK	RR YARD ENT TO WOLF RD (Sec. # 18-00035-00-PV)	STP, L	2,574,000	RECONSTRUCTION 0.52 Miles	1-22244-0000
					RECONSTRUCTION - PAVEME	NTS
ROCKLAND RD LIBERTYVILLE	LAKE	AT DES PLAINES RIVER 1.5 MI W OF I-94 (Bridges: 049-3048) (Sec. # 16-00118-00-BR)	STP, L	2,890,000	BRIDGE REPLACEMENT	1-21987-0000
					<b>RECONSTRUCTION - BRIDGES</b>	3

**RECONSTRUCTION - BRIDGES** 

Page 1 - 40

		District				
Route/ City	County	Location	Type Of Funds	Estimated Cost (Dollars)	Type of Work / TAMP	Project Nbr
S MADISON ST WOODSTOCK	MCHENRY	AT SOUTH ST (Sec. # 16-00114-00-PV)	STP, L	2,800,000	INTERSECTION RECONSTN	1-22030-0000
					RECONSTRUCTION - PAVEME	NTS
S SCHMALE RD GUNDERSON DR S PRESIDENT ST CAROL STREAM	DUPAGE	S SCHMALE RD: GUNDERSON DR TO GENEVA RD; GUNDERSON DR: S SCHMALE RD TO S PRESIDENT ST; S PRESIDENT ST: GREAT WESTERN TRAIL TO GUNDERSON DR & COMMUNITY PARK TO GENEVA RD (Sec. # 17-00064-00-BT)	STP, L	1,542,000	BIKEWAY	1-22037-0000
					MISCELLANEOUS IMPROVEME	ENTS
SHABBONA DR PARK FOREST	COOK WILL	SAUK TRAIL TO INDIANWOOD BLVD (Sec. # 17-00104-00-RS)	STP, L	2,787,000	STANDARD OVERLAY 0.87 Miles	1-22227-0000
					REHABILITATION - PAVEMENTS	S
SHEPLEY RD	WILL	AT DUPAGE RIVER 0.5 MI SE OF RIVER RD (Bridges: 099-4252) (Sec. # 18-18105-03-BR)	STP, L	2,000,000	BRIDGE REPLACEMENT	1-22278-0000
					RECONSTRUCTION - BRIDGES	3
SUMMIT DR SCHAUMBURG	СООК	SCHAUMBURG RD TO WISE RD (Sec. # 20-00135-00-RS)	STP, L	1,860,000	STANDARD OVERLAY 1.65 Miles	1-22395-0000
					REHABILITATION - PAVEMENTS	S
THEODORE ST JOLIET	WILL	AT ROCK RUN CREEK 1.5 MI E OF I-55 (Bridges: 099-6477) (Sec. # 19-00522-00-BR)	STP, L	2,000,000	BRIDGE REPLACEMENT	1-22295-0000
					RECONSTRUCTION - BRIDGES	6
THOMPSON BLVD BRANDYWYN LN BUFFALO GROVE	COOK LAKE	THOMPSON BLVD: ARLINGTON HEIGHTS RD TO BRANDYWYN LN; BRANDYWYN LN: THOMPSON BLVD TO DEERFIELD PKWY (Sec. # 16-00106-03-RS)	STP, L	3,263,000	RECONSTRUCTION 1.00 Miles	1-22296-0000
					RECONSTRUCTION - PAVEME	NTS
TOUHY AVE NILES	СООК	AT HARTS RD / GROSS POINT RD (Sec. # 13-00118-00-WR)	STP, L	2,838,000	ADDITIONAL LANES	1-22356-0000
					INITIAL CONSTRUCTION - PAV	EMENTS
UNION AVE STEGER	COOK	E 30TH ST TO E 34TH ST (Sec. # 15-00098-00-RS)	STP, L	560,000	STANDARD OVERLAY 0.52 Miles	1-22230-0000
					REHABILITATION - PAVEMENTS	S
VARIOUS	DISTRICT-WIDE	DISTRICTWIDE CMAQ PROJECTS	CMAQ, L	135,307,000	MISCELLANEOUS RECONSTRUCTION - PAVEME	1-11022-0000 NTS
					L	

Page 1 - 41

		District				
Route/ City	County	Location	Type Of Funds	Estimated Cost (Dollars)	Type of Work / TAMP	Project Nbr
VARIOUS WESTERN SPRINGS	COOK	PEDESTRIAN WALKWAYS & STREETSCAPING IN WESTERN SPRINGS (Sec. # 08-00088-00-BT)	HPP, L	959,000	BIKEWAY	1-20111-0030
					MISCELLANEOUS IMPROVEM	ENTS
VARIOUS WESTERN SPRINGS	COOK	PEDESTRIAN WALKWAYS & STREETSCAPING IN WESTERN SPRINGS (Sec. # 08-00088-00-BT)	STP, L	841,000	BIKEWAY	1-20111-0040
					MISCELLANEOUS IMPROVEM	ENTS
VARIOUS CHICAGO	COOK	VARIOUS LOCATIONS IN CHICAGO	S	50,000,000	MISCELLANEOUS	1-22387-0000
CHICAGO					MISCELLANEOUS IMPROVEM	ENTS
VARIOUS CHICAGO	СООК	ARTERIAL ST RESURFACING (#91 NORTH) (Sec. # 17-B7173-00-RS)	STP	7,360,000	STANDARD OVERLAY	1-22006-0000
					REHABILITATION - PAVEMENT	S
VARIOUS CHICAGO	СООК	ARTERIAL ST RESURFACING (#91 NORTH) (Sec. # 17-B7173-00-RS)	S	1,840,000	STANDARD OVERLAY	1-22006-0010
					REHABILITATION - PAVEMENT	S
VARIOUS CHICAGO	СООК	ARTERIAL ST RESURFACING (#92 CENTRAL) (Sec. # 17-B7174-00-RS)	STP	6,913,000	STANDARD OVERLAY	1-22007-0000
					REHABILITATION - PAVEMENT	S
VARIOUS CHICAGO	COOK	ARTERIAL ST RESURFACING (#92 CENTRAL) (Sec. # 17-B7174-00-RS)	S	1,728,000	STANDARD OVERLAY	1-22007-0010
					REHABILITATION - PAVEMENT	S
VARIOUS CHICAGO	СООК	ARTERIAL ST RESURFACING (#93 SOUTH) (Sec. # 17-B7175-00-RS)	STP	8,362,000	STANDARD OVERLAY	1-22008-0000
					REHABILITATION - PAVEMENT	S
VARIOUS CHICAGO	COOK	ARTERIAL ST RESURFACING (#93 SOUTH) (Sec. # 17-B7175-00-RS)	S	2,090,000	STANDARD OVERLAY	1-22008-0010
					<b>REHABILITATION - PAVEMENT</b>	S
VARIOUS CHICAGO	COOK	ARTERIAL ST RESURFACING (#94 FAR SOUTH) (Sec. # 17-B7176-00-RS)	STP	8,166,000	STANDARD OVERLAY	1-22009-0000
					REHABILITATION - PAVEMENT	S
VARIOUS CHICAGO	СООК	ARTERIAL ST RESURFACING (#94 FAR SOUTH) (Sec. # 17-B7176-00-RS)	S	2,041,000	STANDARD OVERLAY	1-22009-0010
					<b>REHABILITATION - PAVEMENT</b>	S

District 1

Route/ City	County	Location	Type Of Funds	Estimated Cost (Dollars)	Type of Work / TAMP	Project Nbr
VARIOUS CHICAGO	COOK	ARTERIAL ST RESURFACING (#95 NORTH) (Sec. # 17-B7177-00-RS)	STP	8,000,000	STANDARD OVERLAY	1-22109-0000
					REHABILITATION - PAVEMENTS	
VARIOUS CHICAGO	COOK	ARTERIAL ST RESURFACING (#96 CENTRAL) (Sec. # 17-B7178-00-RS)	STP	8,000,000	STANDARD OVERLAY	1-22110-0000
					REHABILITATION - PAVEMENTS	
VARIOUS CHICAGO	COOK	ARTERIAL ST RESURFACING (#97 SOUTH) (Sec. # 17-B7179-00-RS)	STP	8,000,000	STANDARD OVERLAY	1-22111-0000
					REHABILITATION - PAVEMENTS	
VARIOUS CHICAGO	COOK	ARTERIAL ST RESURFACING (#98 FAR SOUTH) (Sec. # 17-B7180-00-RS)	STP	8,000,000	STANDARD OVERLAY	1-22112-0000
					REHABILITATION - PAVEMENTS	
VARIOUS CHICAGO	COOK	BRIDGE / VIADUCT PAINTING - PROJECT #13 (Sec. # 16-E6620-00-PA)	STP	1,200,000	BRIDGE PAINTING	1-21882-0000
					PRESERVATION - BRIDGES	
VARIOUS CHICAGO	COOK	BRIDGE / VIADUCT PAINTING - PROJECT #14 (Sec. # 16-E6621-00-PA)	STP	1,200,000	BRIDGE PAINTING	1-21883-0000
					PRESERVATION - BRIDGES	
VETERANS MEMORIAL LOCKPORT	WILL	159TH ST TO SPRING CREEK GREENWAY TRAIL (Sec. # 11-F3001-01-BT)	L	876,000	BIKEWAY	1-22342-0000
					MISCELLANEOUS IMPROVEME	NTS
WASHINGTON ST NAPERVILLE	DUPAGE	AT W BRANCH DUPAGE RIVER 1 MI S OF US 34 (Bridges: 022-0030) (Sec. # 16-00167-00-BR)	STP, L	8,700,000	BRIDGE REPLACEMENT	1-21931-0000
		(Sec. # 10-00107-00-BR)			<b>RECONSTRUCTION - BRIDGES</b>	1
WEATHERSFIELD WAY SCHAUMBURG	COOK	BRAINTREE DR TO SALEM DR (Sec. # 17-00129-00-PV)	STP, L	1,400,000	STANDARD OVERLAY 0.54 Miles	1-22393-0000
					REHABILITATION - PAVEMENTS	
WHITE OAKS RD	MCHENRY	AT W BRANCH PISCASAW CREEK (Bridges: 056-3043) (Sec. # 18-00489-00-BR)	STP, L	1,000,000	BRIDGE REPLACEMENT	1-22252-0000
					RECONSTRUCTION - BRIDGES	]
						1

District 1

Route/ City	County	Location	Type Of Funds	Estimated Cost (Dollars)	Type of Work / TAMP	Project Nbr
YORK ST ELMHURST	DUPAGE	I-290 RAMPS (WB) / CRESTVIEW AVE TO LAKE ST (Sec. # 17-00188-00-SW)	STP, L	1,820,000	SIDEWALKS	1-22314-0000
		(3ec. # 17-00100-00-000)			MISCELLANEOUS IMPROVEME	ENTS
		LOCAL ENGINEERING	PROJEC <sup>.</sup>	TS		
US 30 143RD ST PLAINFIELD	WILL	LINCOLN HWY TO ILL 59 (Sec. # 06-00040-00-FP)	STP	2,320,000	CONSTRUCTION ENGINEERING	1-20871-0003
					RECONSTRUCTION - PAVEMEI	NTS
US 41 WILMETTE	СООК	AT LAKE AVE (Sec. # 19-00203-00-CH)	STP, S	132,000	CONSTRUCTION ENGINEERING	1-22299-0003
					MISCELLANEOUS IMPROVEME	ENTS
US 41 MARQUETTE AVE SOUTH SHORE DR JEFFREY AVE CHICAGO	соок	US 41 / MARQUETTE DR: LA RABIDA DR TO SOUTH SHORE DR; SOUTH SHORE DR: MARQUETTE DR TO 67TH ST; JEFFREY AVE: 67TH ST TO 68TH ST (Sec. # 19-B7203-02-PV)	S	6,000,000	CONSTRUCTION ENGINEERING	1-22302-0003
					RECONSTRUCTION - PAVEMEI	NTS
ILL 7 143RD ST ORLAND PARK	СООК	WOLF RD TO SOUTHWEST HWY (Sec. # 14-00072-00-WR)	STP	1,000,000	P.E. (PHASE II)	1-21514-0002
					REHABILITATION - PAVEMENTS	3
ILL 19 IRVING PARK RD STREAMWOOD	СООК	AT BARTLETT RD (Sec. # 10-00055-01-WR)	STP, S	396,000	CONSTRUCTION ENGINEERING	1-22310-0003
					RECONSTRUCTION - PAVEMEI	NTS
17TH AVE MELROSE PARK	СООК	AT SILVER CREEK S OF ILL 64 (Bridges: 016-7476) (Sec. # 16-00130-00-BR)	STP	140,000	CONSTRUCTION ENGINEERING	1-22017-0003
					RECONSTRUCTION - BRIDGES	6
25TH AVE SCHILLER PARK	СООК	LAWRENCE AVE TO WAVELAND AVE (Sec. # 19-00083-00-PV)	STP	88,000	CONSTRUCTION ENGINEERING REHABILITATION - PAVEMENTS	1-22229-0003
						<b>.</b>

District 1

Route/ City	County	Location	Type Of	Estimated Cost	Type of Work / TAMP	Project Nbr
City			Funds	(Dollars)		-
87TH ST NAPERVILLE	WILL DUPAGE	AT SPRINGBROOK CREEK (Bridges: 099-3399) (Sec. # 19-00174-00-BR)	STP	114,000	P.E. (PHASE II)	1-22332-0002
					<b>RECONSTRUCTION - BRIDGES</b>	
ABE ST JOLIET	WILL	AT SPRING CREEK 0.3 MI N OF JACKSON ST (Bridges: 099-6459) (Sec. # 14-00475-00-BR)	STP	200,000	CONSTRUCTION ENGINEERING	1-21563-0003
					RECONSTRUCTION - BRIDGES	]
ALLENDALE RD GREENWOOD	MCHENRY	AT NIPPERSINK CREEK 0.4 MI E OF ILL 47 (Bridges: 056-3126) (Sec. # 19-00507-00-BR)	STP	120,000	P.E. (PHASE II)	1-22285-0002
		(,			REHABILITATION - BRIDGES	
AUSTIN BLVD CICERO	COOK	CERMAK RD TO 29TH ST (Sec. # 14-00224-00-RS)	STP	149,000	CONSTRUCTION ENGINEERING	1-22015-0003
					REHABILITATION - PAVEMENTS	
BAKER RD	WILL	AT JACKSON CREEK 0.4 MI E OF US 52 (Bridges: 099-3154) (Sec. # 14-12112-01-BR)	STP	120,000	CONSTRUCTION ENGINEERING	1-21708-0003
					<b>RECONSTRUCTION - BRIDGES</b>	
BEECH ST HIGHLAND PARK	LAKE	AT RAVINE N OF BEECH LN (Bridges: 049-6568) (Sec. # 18-00134-00-BR)	STP	142,000	P.E. (PHASE II)	1-22239-0002
		· ·			<b>RECONSTRUCTION - BRIDGES</b>	
BELVIDERE ST WAUKEGAN	LAKE	OVER CNW RR & ILL 137 (Bridges: 049-0150) (Sec. # 08-00232-00-BR)	STP	216,000	CONSTRUCTION ENGINEERING	1-20484-0003
					RECONSTRUCTION - BRIDGES	
BRICKVALE DR ELK GROVE VILLAGE	COOK DUPAGE	AT WILLOW CREEK 0.1 MI S OF DEVON AVE (Bridges: 022-7470) (Sec. # 15-00061-00-BR)	STP	137,000	CONSTRUCTION ENGINEERING	1-21811-0003
		(Sec. # 15-00001-00-BK)			RECONSTRUCTION - BRIDGES	
BROADWAY ST / 19TH AVE MELROSE PARK	СООК	AT SILVER CREEK S OF ILL 64 (Bridges: 016-7477) (Sec. # 16-00131-00-BR)	STP	96,000	CONSTRUCTION ENGINEERING	1-22018-0003
		、			RECONSTRUCTION - BRIDGES	
BURNHAM AVE CALUMET CITY	COOK	SIBLEY BLVD TO E 154TH ST (Sec. # 12-00153-00-LT)	STP	38,000	CONSTRUCTION ENGINEERING	1-21372-0003
					MISCELLANEOUS IMPROVEME	NTS

Page 1 - 45

		District				
Route/ City	County	Location	Type Of Funds	Estimated Cost (Dollars)	Type of Work / TAMP	Project Nbr
CEDAR RD HOMER GLEN	WILL	AT SPRING CREEK 1.1 MI N OF US 6 (Bridges: 099-3022) (Sec. # 01-00051-04-BR)	STP	165,000	CONSTRUCTION ENGINEERING	1-10354-1000
					<b>RECONSTRUCTION - BRIDGES</b>	]
CENTRAL AVE WESTERN SPRINGS	COOK	BURLINGTON AVE TO 47TH ST (Sec. # 16-00094-00-PV)	STP	251,000	CONSTRUCTION ENGINEERING	1-22021-0003
					RECONSTRUCTION - PAVEMEN	ITS
CENTRAL AVE HIGHLAND PARK	LAKE	AT UNNAMED RAVINE 0.1 MI W OF LAKE MICHIGAN (Bridges: 049-6554) (Sec. # 15-00123-00-BR)	STP	116,000	CONSTRUCTION ENGINEERING	1-21802-0003
		, , , , , , , , , , , , , , , , , , ,			RECONSTRUCTION - BRIDGES	]
CLAVEY RD HIGHLAND PARK	LAKE	AT SKOKIE DITCH 0.4 MI E OF US 41 (Bridges: 049-6586) (Sec. # 15-00125-00-PV)	STP	760,000	CONSTRUCTION ENGINEERING	1-21849-0003
					RECONSTRUCTION - BRIDGES	]
COOMBS RD	KANE	OVER DM&E RR 0.1 MI N OF HIGHLAND RD (Bridges: 045-3124) (Sec. # 16-08112-01-BR)	STP	71,000	CONSTRUCTION ENGINEERING	1-21967-0003
					RECONSTRUCTION - BRIDGES	]
CORNELL DR STONY ISLAND AVE MARQUETTE DR CHICAGO	СООК	CORNELL DR & STONY ISLAND AVE: 64TH ST TO 68TH ST; MARQUETTE DR: STONY ISLAND AVE TO RICHARDS DR (Sec. # 19-B7203-01-PV)	S	2,000,000	CONSTRUCTION ENGINEERING	1-22301-0003
					RECONSTRUCTION - PAVEMEN	ITS
DIVISION ST BLUE ISLAND	COOK	VERMONT ST TO BROADWAY ST (Sec. # 16-00169-00-RS)	STP	76,000	CONSTRUCTION ENGINEERING	1-22070-0003
					REHABILITATION - PAVEMENTS	5
E FULLERTON AVE NORTHLAKE	COOK	WOLF RD TO GENEVA AVE (Sec. # 20-00097-00-RS)	STP	62,000	CONSTRUCTION ENGINEERING	1-22357-0003
					REHABILITATION - PAVEMENTS	5
E WILSON ST PRAIRIE ST BATAVIA	KANE	E WILSON ST: VAN BUREN ST TO S COLLEGE ST; PRAIRIE ST: STATE ST TO BNSF RR (Sec. # 16-00086-01-FP)	STP	139,000	CONSTRUCTION ENGINEERING	1-22293-0003
		```'			RECONSTRUCTION - PAVEMEN	ITS
EXCHANGE ST CRETE	WILL	CRETE RD TO ILL 394 (Sec. # 11-00047-00-FP)	STP	25,000	P.E. (PHASE II)	1-21245-0002
					RECONSTRUCTION - PAVEMEN	ITS

Page 1 - 46

Route/ City	County	Location	Type Of Funds	Estimated Cost (Dollars)	Type of Work / TAMP	Project Nbr
EXCHANGE ST CRETE	WILL	CRETE RD TO ILL 394 (Sec. # 11-00047-00-FP)	STP	37,000	CONSTRUCTION ENGINEERING	1-21245-0003
					RECONSTRUCTION - PAVEMEN	ITS
FARNSWORTH AVE AURORA	KANE	AT INDIAN CREEK (Bridges: 045-6011) (Sec. # 18-00324-00-BR)	STP	220,000	CONSTRUCTION ENGINEERING	1-22177-0003
					RECONSTRUCTION - BRIDGES	]
FLAT IRON RD HARVARD	MCHENRY	AT MOKELER CREEK 0.4 MI S OF ILL 173 (Bridges: 056-3019) (Sec. # 19-00508-00-BR)	STP	120,000	P.E. (PHASE II)	1-22297-0002
					REHABILITATION - BRIDGES	
FRANKLIN AVE WILLIAMS DR BELMONT AVE FRANKLIN PARK BENSENVILLE	СООК	FRANKLIN AVE: RUNGE ST TO MANNHEIM RD; WILLIAMS DR: FRANKLIN AVE TO BELMONT AVE; BELMONT AVE: WILLIAMS DR TO MANNHEIM DR (Sec. # 17-00083-00-PV)	NHFP	114,000	P.E. (PHASE II)	1-22088-0012
					INITIAL CONSTRUCTION - PAVE	MENTS
GENEVA RD	DUPAGE	AT W BRANCH DUPAGE RIVER 0.1 MI W OF WINFIELD RD (Bridges: 022-3001) (Sec. # 18-00206-10-BR)	STP	146,000	CONSTRUCTION ENGINEERING	1-22141-0003
					REHABILITATION - BRIDGES	
GOULD ST BEECHER	WILL	PENFIELD ST TO INDIANA AVE (Sec. # 20-00024-00-RS)	STP	16,000	CONSTRUCTION ENGINEERING REHABILITATION - PAVEMENTS	1-22364-0003
GREEN BAY RD LAKE BLUFF	LAKE	OVER UP RR 0.6 MI S OF ILL 176 (Bridges: 049-6802) (Sec. # 18-00039-01-BR)	STP	144,000	CONSTRUCTION ENGINEERING	1-22274-0003
					REHABILITATION - BRIDGES	
GREEN BAY RD HIGHLAND PARK	LAKE	CENTRAL AVE TO CLAVEY RD (Sec. # 15-00126-00-PV)	STP	448,000	CONSTRUCTION ENGINEERING	1-22026-0003
					RECONSTRUCTION - PAVEMEN	ITS
GREENWOOD AVE WAUKEGAN	LAKE	OVER UP RR (Bridges: 049-9952) (Sec. # 20-00243-00-BR)	STP	240,000	P.E. (PHASE II)	1-22363-0002
					<b>RECONSTRUCTION - BRIDGES</b>	]

Page 1 - 47

Route/ City	County	Location	Type Of Funds	Estimated Cost (Dollars)	Type of Work / TAMP	Project Nbr
GREENWOOD AVE WAUKEGAN	LAKE	OVER UP RR (Bridges: 049-9952) (Sec. # 20-00243-00-BR)	STP	240,000	CONSTRUCTION ENGINEERING	1-22363-0003
		(,			<b>RECONSTRUCTION - BRIDGES</b>	]
HARMONY RD	MCHENRY	AT COON CREEK 0.3 MI E OF PAYNE RD (Bridges: 056-3138) (Sec. # 19-00509-00-BR)	STP	120,000	P.E. (PHASE II)	1-22298-0002
					REHABILITATION - BRIDGES	
ILLINOIS PRAIRIE PATH WARRENVILLE	DUPAGE	ROCKWELL ST TO BATAVIA RD (Sec. # 19-00039-00-BT)	STP	34,000	CONSTRUCTION ENGINEERING	1-22292-0003
					MISCELLANEOUS IMPROVEME	NTS
JACKSON BLVD FOREST PARK	СООК	MADISON ST TO DES PLAINES AVE (Sec. # 20-00116-00-RS)	STP	38,000	CONSTRUCTION ENGINEERING	1-22355-0003
					REHABILITATION - PAVEMENTS	
KANKAKEE ST WILMINGTON	WILL	AT FORKED CREEK 0.3 MI N OF ILL 53 (Bridges: 099-7100) (Sec. # 11-00044-00-BR)	STP	48,000	CONSTRUCTION ENGINEERING	1-21171-0003
					<b>RECONSTRUCTION - BRIDGES</b>	]
KIRK RD	KANE	OVER UP RR 0.3 MI S OF ILL 38 (ROOSEVELT RD) (Bridges: 045-3096) (Sec. # 12-00192-04-BR)	STP	608,000	CONSTRUCTION ENGINEERING	1-21408-0003
					RECONSTRUCTION - BRIDGES	]
LAKEVIEW PKWY VERNON HILLS	LAKE	CENTER DR TO FAIRWAY DR (Sec. # 98-00026-02-WR)	STP	336,000	CONSTRUCTION ENGINEERING	1-20864-0003
					REHABILITATION - PAVEMENTS	
LAMBERT RD	DUPAGE	WOODCROFT DR TO BUTTERFIELD RD (Sec. # 19-05121-00-PV)	STP	74,000	CONSTRUCTION ENGINEERING	1-22358-0003
					RECONSTRUCTION - PAVEMEN	ITS
LEMONT RD 87TH ST DARIEN	DUPAGE	LEMONT RD: 83RD ST TO 87TH ST; 87TH ST: HAVENS DR TO LEMONT RD (Sec. # 16-00232-00-CH)	STP	612,000	CONSTRUCTION ENGINEERING	1-22366-0003
					MISCELLANEOUS IMPROVEME	NTS
MELODY LN WOODSTOCK	MCHENRY	AT SILVER CREEK 0.1 MI W OF ILL 47 (Bridges: 056-6951) (Sec. # 19-00115-00-BR)	STP	124,000	CONSTRUCTION ENGINEERING	1-22263-0003
		(000			RECONSTRUCTION - BRIDGES	]

Page 1 - 48

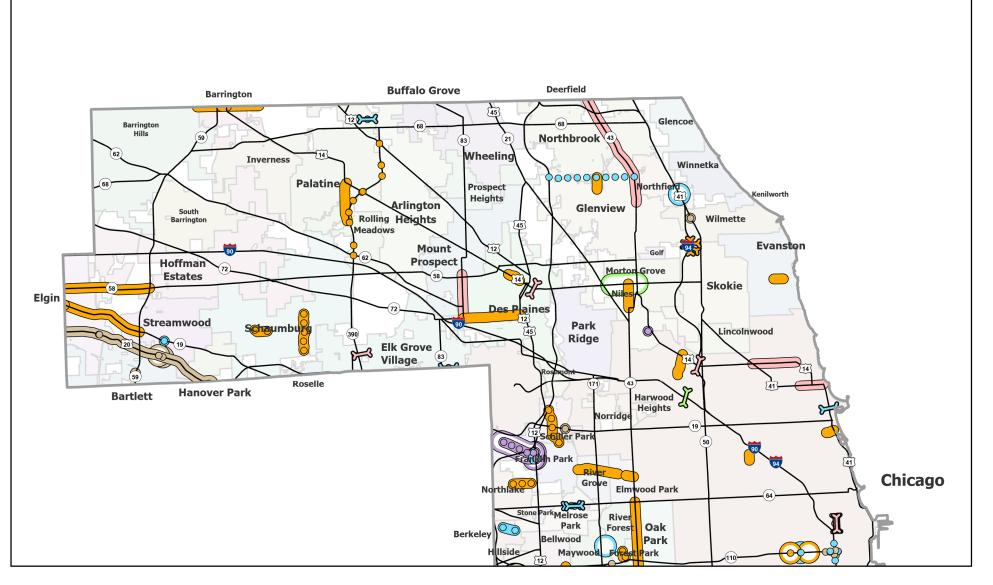
	- 1	District 1				
Route/ City	County	Location	Type Of Funds	Estimated Cost (Dollars)	Type of Work / TAMP	Project Nbr
MUIRHEAD RD	KANE	OVER CC&P RR 0.5 MI N OF BOWES RD (Bridges: 045-3132) (Sec. # 17-12082-01-BR)	STP	120,000	CONSTRUCTION ENGINEERING	1-22085-0003
		(, , , , , , , , , , , , , , , , ,			<b>RECONSTRUCTION - BRIDGES</b>	]
N BALDWIN RD PALATINE	СООК	AT BUFFALO CREEK 0.4 MI N OF DUNDEE (Bridges: 016-8217) (Sec. # 19-00105-00-BR)	STP	72,000	CONSTRUCTION ENGINEERING	1-22267-0003
					RECONSTRUCTION - BRIDGES	]
OAKWOOD DR MC HENRY	MCHENRY	AT BOONE CREEK (Bridges: 056-6600) (Sec. # 18-00086-00-BR)	STP	52,000	P.E. (PHASE II)	1-22265-0002
					RECONSTRUCTION - BRIDGES	
OLD RIVER RD SCHILLER PARK	СООК	AT ILL 19 (IRVING PARK RD) (Sec. # 15-00082-00-CH)	STP	79,000	CONSTRUCTION ENGINEERING	1-21906-0003
					MISCELLANEOUS IMPROVEME	NTS
PARK AVE W HIGHLAND PARK	LAKE	AT SKOKIE DITCH (Bridges: 049-6592) (Sec. # 13-00122-00-BR)	STP	416,000	CONSTRUCTION ENGINEERING	1-21532-0003
					<b>RECONSTRUCTION - BRIDGES</b>	]
PROVISO DR BERKELEY	COOK	RR YARD ENT TO WOLF RD (Sec. # 18-00035-00-PV)	STP	268,000	CONSTRUCTION ENGINEERING	1-22244-0003
					RECONSTRUCTION - PAVEMEN	ITS
ROBERTS RD HICKORY HILLS BRIDGEVIEW JUSTICE	COOK	79TH ST TO 87TH ST (Sec. # 02-00028-00-SW)	STP	5,000	P.E. (PHASE I) P.E. (PHASE II)	1-10828-0002
JUSTICE					MISCELLANEOUS IMPROVEME	NTS
ROCKLAND RD LIBERTYVILLE	LAKE	AT DES PLAINES RIVER 1.5 MI W OF I-94 (Bridges: 049-3048) (Sec. # 16-00118-00-BR)	STP	347,000	CONSTRUCTION ENGINEERING	1-21987-0003
					RECONSTRUCTION - BRIDGES	]
SAINT JOHNS AVE HIGHLAND PARK	LAKE	AT RAVINE 10 (Bridges: 049-6552) (Sec. # 20-00141-00-BR)	STP	248,000	P.E. (PHASE II)	1-22327-0002
					RECONSTRUCTION - BRIDGES	]
SHABBONA DR	СООК	SAUK TRAIL TO INDIANWOOD BLVD	STP	223,000	CONSTRUCTION	1-22227-0003
PARK FOREST	WILL	(Sec. # 17-00104-00-RS)			ENGINEERING	_
					REHABILITATION - PAVEMENTS	;


Page 1 - 49

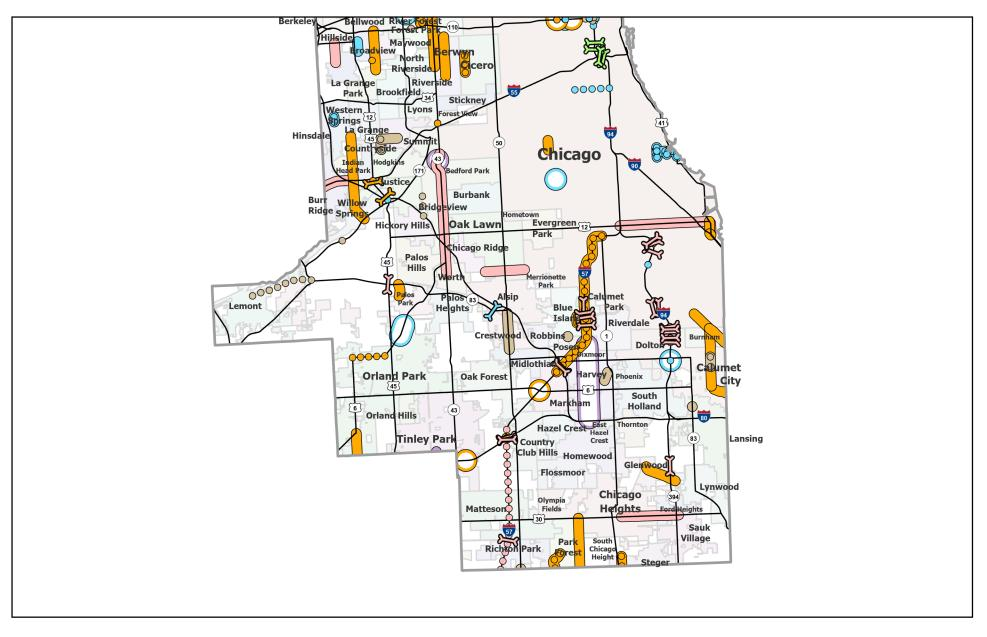
Route/ City	County	Location	Type Of Funds	Estimated Cost (Dollars)	Type of Work / TAMP	Project Nbr
SHEPLEY RD	WILL	AT DUPAGE RIVER 0.5 MI SE OF RIVER RD (Bridges: 099-4252) (Sec. # 18-18105-03-BR)	STP	140,000	CONSTRUCTION ENGINEERING	1-22278-0003
					<b>RECONSTRUCTION - BRIDGES</b>	
SUMMIT DR SCHAUMBURG	СООК	SCHAUMBURG RD TO WISE RD (Sec. # 20-00135-00-RS)	STP	199,000	CONSTRUCTION ENGINEERING	1-22395-0003
					REHABILITATION - PAVEMENTS	6
THEODORE ST JOLIET	WILL	AT ROCK RUN CREEK 1.5 MI E OF I-55 (Bridges: 099-6477) (Sec. # 19-00522-00-BR)	STP	160,000	CONSTRUCTION ENGINEERING	1-22295-0003
					<b>RECONSTRUCTION - BRIDGES</b>	
THOMPSON BLVD BRANDYWYN LN BUFFALO GROVE	COOK LAKE	THOMPSON BLVD: ARLINGTON HEIGHTS RD TO BRANDYWYN LN; BRANDYWYN LN: THOMPSON BLVD TO DEERFIELD PKWY (Seo. # 16.00105.02 BS)	STP	265,000	CONSTRUCTION ENGINEERING	1-22296-0003
		(Sec. # 16-00106-03-RS)			RECONSTRUCTION - PAVEMEN	ITS
TOUHY AVE NILES	СООК	AT HARTS RD / GROSS POINT RD (Sec. # 13-00118-00-WR)	STP	230,000	CONSTRUCTION ENGINEERING	1-22356-0003
					INITIAL CONSTRUCTION - PAVE	EMENTS
UNION AVE STEGER	СООК	E 30TH ST TO E 34TH ST (Sec. # 15-00098-00-RS)	STP	45,000	CONSTRUCTION ENGINEERING	1-22230-0003
					REHABILITATION - PAVEMENTS	5
VARIOUS WESTERN SPRINGS	СООК	PEDESTRIAN WALKWAYS & STREETSCAPING IN WESTERN SPRINGS (Sec. # 08-00088-00-BT)	STP	144,000	CONSTRUCTION ENGINEERING	1-20111-0043
					MISCELLANEOUS IMPROVEME	NTS
W SOLON RD	MCHENRY	AT N BRANCH NIPPERSINK CREEK 0.5 MI E OF ILL 31 (Bridges: 056-3142) (Sec. # 19-00510-00-BR)	STP	120,000	P.E. (PHASE II)	1-22279-0002
		(···			REHABILITATION - BRIDGES	
WASHINGTON ST NAPERVILLE	DUPAGE	AT W BRANCH DUPAGE RIVER 1 MI S OF US 34 (Bridges: 022-0030) (Sec. # 16-00167-00-BR)	STP	632,000	CONSTRUCTION ENGINEERING	1-21931-0003
		$(000, \pi^{-10-00101-00-Div})$			RECONSTRUCTION - BRIDGES	]
						1

Page 1 - 50

Route/ City	County	Location	Type Of Funds	Estimated Cost (Dollars)	Type of Work / TAMP	Project Nbr	
WEATHERSFIELD WAY SCHAUMBURG	СООК	BRAINTREE DR TO SALEM DR (Sec. # 17-00129-00-PV)	STP	105,000	CONSTRUCTION ENGINEERING REHABILITATION - PAVEMENTS	1-22393-0003	
		LOCAL LAND ACQUISITIC	ON PROJ	ECTS			
BELVIDERE ST WAUKEGAN	LAKE	OVER CNW RR & ILL 137 (Bridges: 049-0150) (Sec. # 08-00232-00-BR)	STP	12,000	LAND ACQUISITION	1-20484-0004	
COLUMBUS AVE CHICAGO	СООК	AT MAPLEWOOD AVE (Sec. # 10-E0601-00-GS)	NHFP	4,800,000	LAND ACQUISITION	1-20875-0004	
FRANKLIN AVE WILLIAMS DR BELMONT AVE FRANKLIN PARK	СООК	FRANKLIN AVE: RUNGE ST TO MANNHEIM RD; WILLIAMS DR: FRANKLIN AVE TO BELMONT AVE; BELMONT AVE: WILLIAMS DR TO MANNHEIM RD (Sec. # 17-00083-00-PV)	NHFP	534,000	LAND ACQUISITION	1-22088-0014	
					INITIAL CONSTRUCTION - PAVEMENTS		

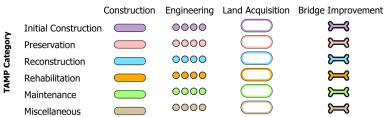


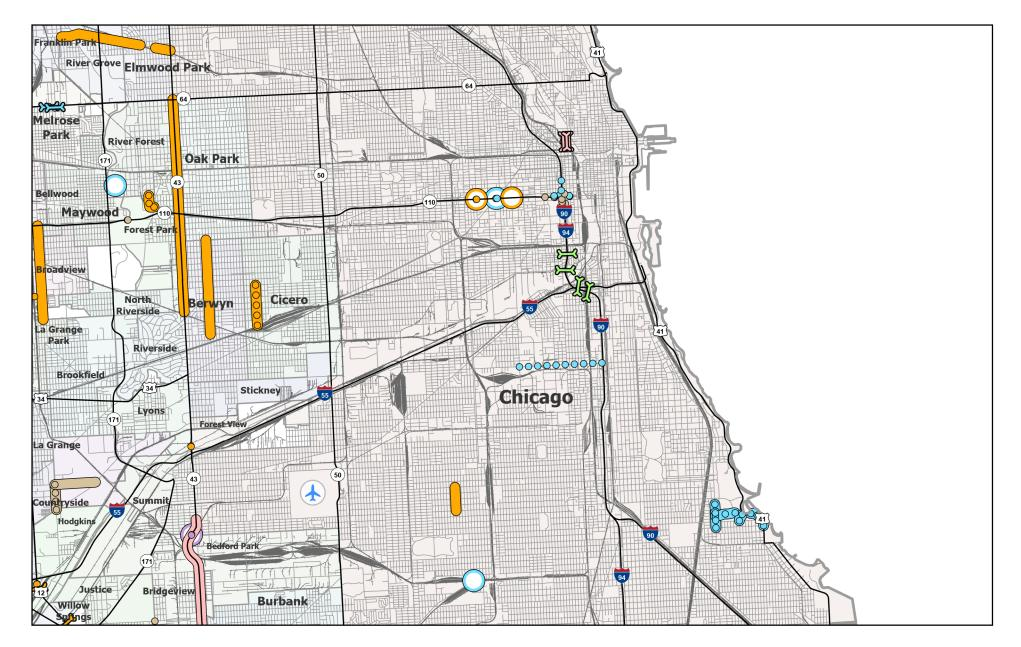




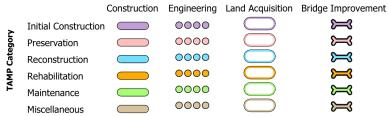


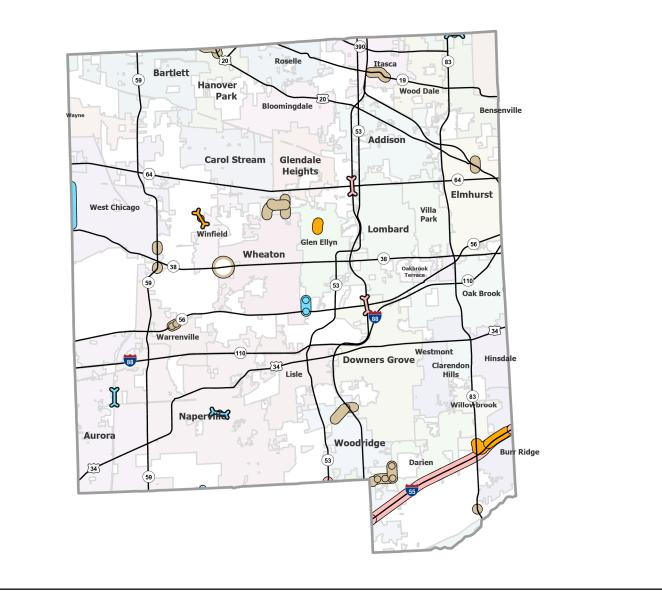
#### **COOK COUNTY - SOUTH**





#### **COOK COUNTY - LOOP**

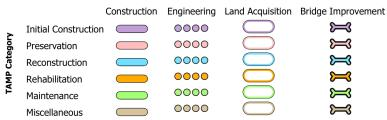


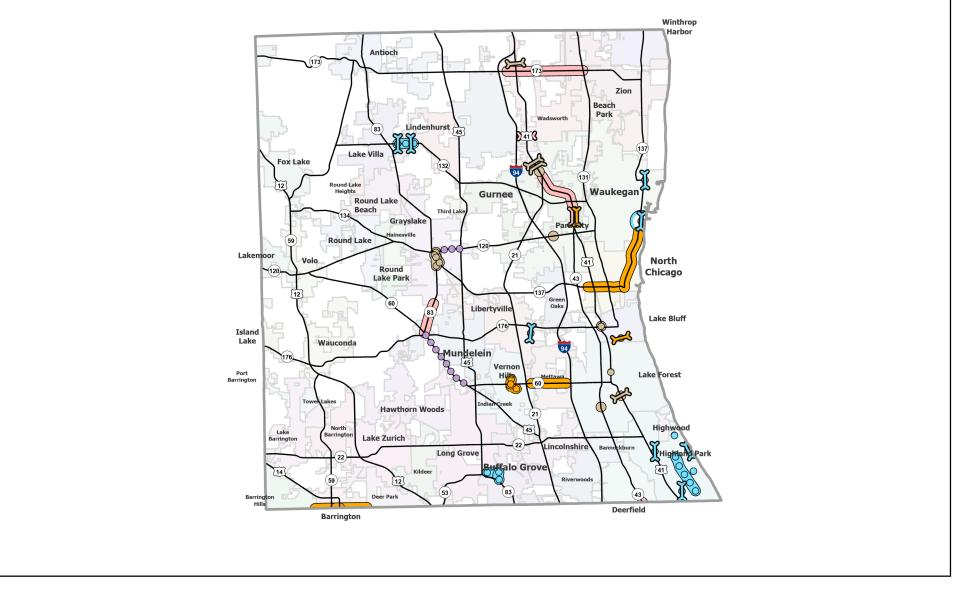




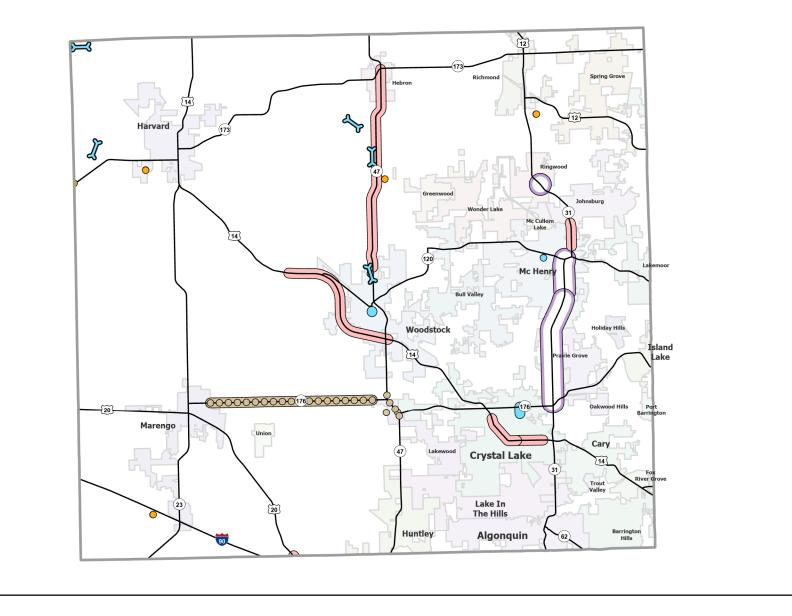


#### KANE COUNTY

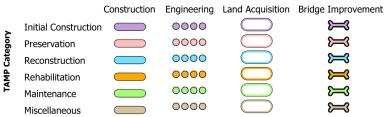


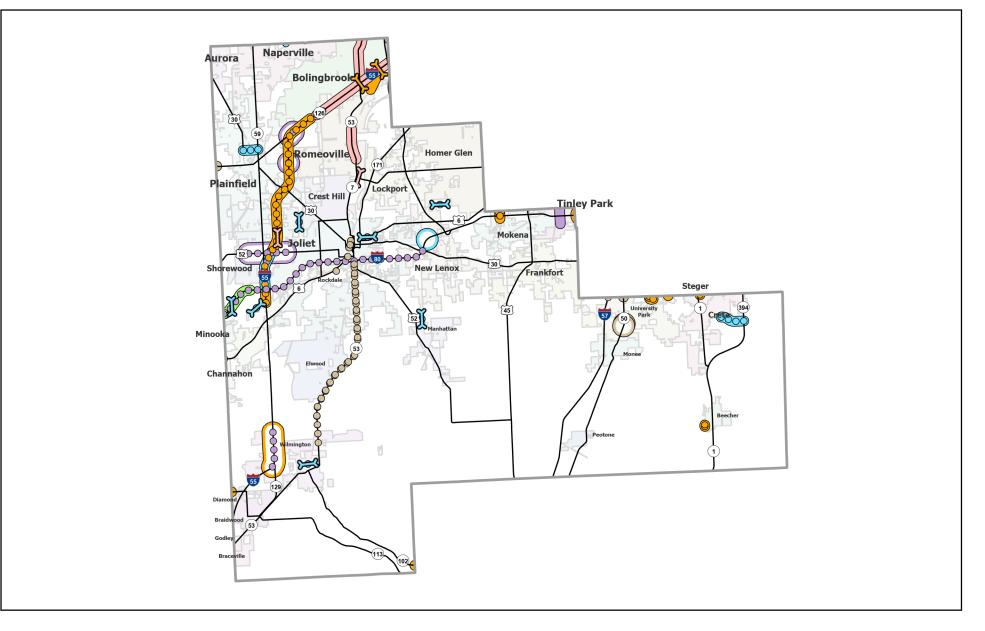




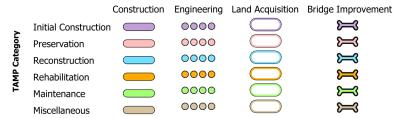


#### MCHENRY COUNTY





#### WILL COUNTY



# REGION 2 DISTRICT 2

#### District 2

Route/			Туре	Estimated Cost	_	
City	County	Location	Of Funds	(Dollars)	Type of Work / TAMP	Project Nbr
		STATE CONSTRUCTION	I PROJEC	TS		
Interstates						
39	WINNEBAGO	KISHWAUKEE RIVER 0.8 MI S OF BLACKHAWK RD (Bridges: 101-0133, 101-0134)	NHPP, S	2,000,000	BRIDGE DECK OVERLAY BRIDGE REPAIR	2-26071-0200
					PRESERVATION - BRIDGES	
I 39	WINNEBAGO	KISHWAUKEE RIVER 0.8 MI S OF BLACKHAWK RD (Bridges: 101-0133, 101-0134)	STP, S	10,000	BRIDGE CLEANING	2-26004-0300
					PRESERVATION - BRIDGES	
I 74 US 6 MOLINE	ROCK ISLAND	MISSISSIPPI RIVER TO 0.9 MI S OF AVENUE OF THE CITIES IN MOLINE	NHPP, S	1,530,000	LANDSCAPING	2-10381-0500
MOLINE					RECONSTRUCTION - PAVEME	NTS
I 80	ROCK ISLAND	0.8 MI N TO 1 MI S OF INTCHG ILL 5/92 & I-88	NHPP, S	250,000	CRACK & JOINT SEALING	2-20280-0000
					PRESERVATION - PAVEMENTS	
I 88	WHITESIDE	HENNEPIN CANAL FEEDER 1 MI S OF ROCK FALLS (Bridges: 098-0084, 098-0085)	NHPP, S	1,500,000	BRIDGE DECK REPAIRS BRIDGE REPAIR BRIDGE JOINT REPLACE/REPAIR	2-20288-0000
					PRESERVATION - BRIDGES	
280	ROCK ISLAND	ILL 92 INTCHG IN MILAN	NHPP, S	525,000	LIGHTING MISCELLANEOUS IMPROVEME	2-26760-0000 ENTS
U.S. Routes						
US 20	JO DAVIESS	US 20 (EB): 0.1 MI W TO FRENTRESS LAKE RD & 0.2 MI W TO 0.6 MI E OF BARGE TERMINAL RD & US 20 (WB): 0.4 MI W TO 0.1 MI E OF BARGE TERMINAL RD	HSIP, NHPP, S	5,000,000	INTERSECTION RECONSTN STANDARD OVERLAY 1.22 Miles	2-20432-0100
					MISCELLANEOUS IMPROVEME	INTS

**District 2** 

Route/ City	County	Location	Type Of Funds	Estimated Cost (Dollars)	Type of Work / TAMP	Project Nbr
JS 20	JO DAVIESS	US 20 (EB): 0.1 MI W TO FRENTRESS LAKE RD & 0.2 MI W TO 0.6 MI E OF BARGE TERMINAL RD & US 20 (WB): 0.4 MI W TO 0.1 MI E OF BARGE TERMINAL RD	S	100,000	UTILITY ADJUSTMENT	2-20432-0102
					MISCELLANEOUS IMPROVEME	NTS
JS 20 LL 84 GALENA	JO DAVIESS	GEAR ST TO MAIN ST IN GALENA (Bridges: 043-1010, 043-7009, 043-7010, 043-7011)	HIP	20,420,000	RECONSTRUCTION STORM SEWER (NEW) SANITARY SEWER WATER MAIN CULVERT REMOVAL RETAINING WALL ADA IMPROVEMENTS 1.06 Miles	2-16970-0000
					RECONSTRUCTION - PAVEMEN	TS
JS 20 LL 78 STOCKTON	JO DAVIESS	RUSH ST IN STOCKTON TO 0.1 MI E OF ILL 78 (N)	NHPP, S	775,000	STANDARD OVERLAY PATCHING COLD MILLING 1.71 Miles	2-30106-0100
					<b>REHABILITATION - PAVEMENTS</b>	
JS 20 V STATE ST	WINNEBAGO	STEPHENSON CO LINE TO 0.2 MI W OF PECATONICA RD	NHPP, S	2,200,000	SMART OVERLAY LONGITUDINAL JOINT REPAIR 1.83 Miles	2-20321-0100
					PRESERVATION - PAVEMENTS	]
JS 30	WHITESIDE	MISSISSIPPI RIVER 1 MI W OF ILL 84 (Bridges: 098-6003)	NHPP, S, OTH	2,000,000	BRIDGE REPAIR BRIDGE PAINTING MAINTENANCE - BRIDGES	2-30114-0100
JS 30	WHITESIDE	UP RR 2.5 MI W OF MORRISON (Bridges: 098-0005)	NHPP, S	900,000	BRIDGE DECK OVERLAY BRIDGE DECK REPAIRS BRIDGE REPAIR BRIDGE JOINT REPLACE/REPAIR PRESERVATION - BRIDGES	2-20608-0000
JS 30	WHITESIDE	UP RR & TR 131 0.6 MI W OF MATHEW RD (Bridges: 098-0099)	NHPP, S	1,800,000	BRIDGE DECK OVERLAY BRIDGE REPAIR BRIDGE DECK REPAIRS BRIDGE JOINT REPLACE/REPAIR PRESERVATION - BRIDGES	2-21234-0000

District 2

Route/ City	County	Location	Type Of Funds	Estimated Cost (Dollars)	Type of Work / TAMP	Project Nbr
US 30 ROCK FALLS	WHITESIDE	0.2 MI E OF ILL 40 IN ROCK FALLS TO LEE CO LINE	STP, S	2,600,000	DESIGNED OVERLAY PATCHING COLD MILLING 2.89 Miles	2-13060-0100
US 52	CARROLL	0.3 MI E OF DAUPHIN RD	STP, S	400.000	REHABILITATION - PAVEMENTS	2-98781-0100
ILL 64 SAVANNA	CARROLL		JIF, J	400,000	SLOPE STABILIZATION	
					MISCELLANEOUS IMPROVEME	NTS
US 52 ILL 64	CARROLL	0.5 MI E OF N GRANGE RD E OF LANARK (Bridges: 008-1031)	STP, S	300,000	CULVERT REPLACEMENT	2-22930-0100
					MISCELLANEOUS IMPROVEME	NTS
US 52 ILL 64	CARROLL	0.5 MI E TO 1 MI E OF GRANGE RD	HSIP, S	239,000	NEW SHOULDERS MILLED RUMBLE STRIP SAFETY IMPROVEMENTS	2-22930-0200
					MISCELLANEOUS IMPROVEME	NTS
US 67 ROCK ISLAND	ROCK ISLAND	ILL 92, RR & MISSISSIPPI RIVER IN ROCK ISLAND (Bridges: 081-9905)	NHPP, S, OTH	2,000,000	BRIDGE REPAIR	2-22410-0100
		( <b>3</b> )			MAINTENANCE - BRIDGES	
US 67 MILAN	ROCK ISLAND	BIG ISLAND RD TO W 5TH AVE IN MILAN	STP, S	225,000	ADA IMPROVEMENTS	2-53501-0000
					MISCELLANEOUS IMPROVEME	NTS
US 67 MILAN	ROCK ISLAND	1ST AVE AT 3RD ST W & 1ST ST; 1ST ST AT 4TH AVE IN MILAN	STP, S	300,000	TRAF SIGNAL MODERNIZATION	2-51003-0000
					MISCELLANEOUS IMPROVEME	NTS
US 150 COAL VALLEY	ROCK ISLAND	W 3RD ST TO 114TH ST IN COAL VALLEY	STP, S	435,000	ADA IMPROVEMENTS TRAF SIGNAL MODERNIZATION	2-53500-0000
					MISCELLANEOUS IMPROVEME	NTS
US 150 ILL 17 ALPHA	HENRY	A ST TO E ST IN ALPHA	STP, S	340,000	ADA IMPROVEMENTS	2-53500-0001
					MISCELLANEOUS IMPROVEME	NTS

MISCELLANEOUS IMPROVEMENTS

District 2

Route/ City	County	Location	Type Of Funds	Estimated Cost (Dollars)	Type of Work / TAMP	Project Nbr
Illinois Routes						
ILL 2 BYRON	OGLE WINNEBAGO	0.1 MI N OF LUTHER DR IN BYRON TO 0.1 MI S OF BELTLINE RD S OF ROCKFORD	HSIP, S	916,000	GUARDRAIL	2-20211-0100
					MISCELLANEOUS IMPROVEME	NTS
ILL 17 WOODHULL	HENRY	DIVISION ST TO 3RD ST IN WOODHULL	STP, S	80,000	ADA IMPROVEMENTS	2-53500-0002
					MISCELLANEOUS IMPROVEME	NTS
ILL 26	STEPHENSON	CEDAR CREEK N OF CEDARVILLE (Bridges: 089-0043)	NHPP, S	1,800,000	BRIDGE NEW DECK	2-20326-0000
					REHABILITATION - BRIDGES	
ILL 40 STERLING	WHITESIDE	0.1 MI N TO LYNN BLVD & 0.1 MI N TO 0.1 MI S OF LEFEVRE RD IN STERLING	STP, S	300,000	STANDARD OVERLAY COLD MILLING ADA IMPROVEMENTS 0.26 Miles	2-15400-0200
					REHABILITATION - PAVEMENTS	5
ILL 40 STERLING	WHITESIDE	LYNN BLVD TO 0.1 MI N OF LEFEVRE RD IN STERLING	STP, S	3,000,000	RECONSTRUCTION ADA IMPROVEMENTS 0.54 Miles	2-15400-0100
					RECONSTRUCTION - PAVEMEN	ITS
ILL 75 FREEPORT	STEPHENSON	0.1 MI E TO 0.5 MI E OF TOWER RD IN FREEPORT (Bridges: 089-1047, 089-1048)	STP, S	1,100,000	CULVERT REPLACEMENT DESIGNED OVERLAY 0.39 Miles	2-31110-0100
					RECONSTRUCTION - BRIDGES	
ILL 78	JO DAVIESS	PLUM RIVER 6.3 MI S OF US 20 (Bridges: 043-0040)	STP, S	3,600,000	BRIDGE REPLACEMENT	2-25750-0100
		, , , , , , , , , , , , , , , , , , ,			RECONSTRUCTION - BRIDGES	
ILL 78	HENRY	COAL CREEK	STP, S	300,000	DRAINAGE MAINTENANCE - PAVEMENTS	2-20275-0000
ILL 81	HENRY	LOCUST ST TO ELM ST IN ANDOVER	STP, S	50,000	ADA IMPROVEMENTS	2-53500-0003
ANDOVER			, <b>c</b>	20,000		
					MISCELLANEOUS IMPROVEME	
ILL 81 CAMBRIDGE	HENRY	1ST ST TO PLEASANT ST IN CAMBRIDGE	STP, S	300,000	ADA IMPROVEMENTS	2-53501-0001
					MISCELLANEOUS IMPROVEME	NTS

District 2

		1	Type	Estimated		
Route/ City	County	Location	Type Of Funds	Cost (Dollars)	Type of Work / TAMP	Project Nbr
ILL 84	JO DAVIESS	1 MI N OF BLACKJACK RD & 0.9 MI NW OF WHITTON RD (Bridges: 043-1021, 043-1024)	NHPP, S	1,500,000	CULVERT REPLACEMENT	2-20079-0100
					MISCELLANEOUS IMPROVEME	NTS
ILL 84 GARDEN PLAIN RD FULTON	WHITESIDE	US 30 TO 0.2 MI N OF 10TH AVE N (RIVERVIEW DR) N OF ALBANY	NHPP, S	2,900,000	STANDARD OVERLAY COLD MILLING PATCHING 4.79 Miles	2-22300-0000
					REHABILITATION - PAVEMENTS	3
ILL 92 ANDALUSIA	ROCK ISLAND	1ST ST IN ANDALUSIA	STP, S	30,000	ADA IMPROVEMENTS	2-53500-0004
					MISCELLANEOUS IMPROVEME	NTS
ILL 94 REYNOLDS	ROCK ISLAND	MADISON ST TO FRONT ST IN REYNOLDS	STP, S	140,000	ADA IMPROVEMENTS	2-53501-0002
					MISCELLANEOUS IMPROVEME	INTS
LL 173	BOONE	0.2 MI E OF ILL 76 (Bridges: 004-1022)	NHPP, S	825,000	CULVERT (NEW)	2-20041-0100
					INITIAL CONSTRUCTION - BRIE	OGES
LL 192	ROCK ISLAND	0.3 MI W OF 140TH ST W IN EDGINGTON TO 123RD ST W	STP, S	725,000	STANDARD OVERLAY PATCHING COLD MILLING 1.53 Miles	2-20192-0000
					REHABILITATION - PAVEMENTS	3
LL 192	ROCK ISLAND	140TH ST W IN EDGINGTON	STP, S	25,000	ADA IMPROVEMENTS	2-53500-0005
					MISCELLANEOUS IMPROVEME	INTS
LL 251 ROCKFORD	WINNEBAGO	0.3 MI N OF AUBURN ST / SPRING CREEK RD (Bridges: 101-7001)	NHPP, S	750,000	RETAINING WALL	2-20346-0000
					MISCELLANEOUS IMPROVEME	NTS
LL 251 DAVIS JUNCTION	OGLE	SOO LINE RR 0.1 MI S OF ILL 72 (Bridges: 071-0001)	STP, S	2,000,000	BRIDGE NEW DECK BRIDGE REPAIR	2-20127-0100
					REHABILITATION - BRIDGES	
LL 251	LEE	1.4 MI S OF US 30 TO 0.3 MI N OF TOWER RD (VARIOUS CULVERTS) (Bridges: 052-1066, 052-1076, 052-1077, 052-1149, 052-1064)	STP, S	1,555,000	CULVERT REPLACEMENT CULVERT REMOVAL	2-24980-0100
					MISCELLANEOUS IMPROVEME	INTS

District 2

VARIOUS

ORANGEVILLE

STERLING

WHITESIDE

DISTRICT-WIDE

VARIOUS

	District 2				
County	Location	Type Of Funds	Estimated Cost (Dollars)	Type of Work / TAMP	Project Nbr
<u>eets</u>					
ROCK ISLAND	ILL 92 & RIDGEWOOD RD IN ROCK ISLAND	STP, S	425,000	TRAF SIGNAL MODERNIZATION	2-51003-0100
				MISCELLANEOUS IMPROVEME	NTS
ROCK ISLAND	0.4 MI E OF ILL 92 (N) TO US 67 IN MILAN	STP, S	1,650,000	SMART OVERLAY PATCHING COLD MILLING	2-06720-0200
				MAINTENANCE - PAVEMENTS	
ROCK ISLAND	W 8 1/2 ST TO W 4TH ST IN MILAN	STP, S	300,000	TRAF SIGNAL MODERNIZATION ADA IMPROVEMENTS	2-53501-0003
				MISCELLANEOUS IMPROVEME	NTS
HENRY	N RAILROAD ST TO SOUTH ST IN OSCO	STP, S	50,000	ADA IMPROVEMENTS	2-53500-0006
				MISCELLANEOUS IMPROVEME	NTS
HENRY	VARIOUS LOCATIONS DISTRICTWIDE	NHPP, S	230,000	BRIDGE CLEANING	2-26004-0000
LEE	(Bridges: 037-0003, 037-0004, 052-0055, 081-0124, 081-0125, 081-0130,				
ROCK ISLAND	081-0133, 081-0166, 098-0055, 088-0056, 098-0067, 098-0091)				
WHITESIDE	000-0000, 000-0007, 000-0007/				
VARIOUS					
				PRESERVATION - BRIDGES	
WINNEBAGO BOONE	VARIOUS LOCATIONS DISTRICTWIDE (Bridges: 004-0013, 101-0109, 101-0123, 101-0165, 101-6133, 101-0195, 101-0196, 101-0197, 101-0198)	STP, S	79,000	BRIDGE CLEANING	2-26004-0100
				PRESERVATION - BRIDGES	
CARROLL JO DAVIESS OGLE	VARIOUS LOCATIONS DISTRICTWIDE (Bridges: 008-0028, 008-0046, 043-0043, 071-0096, 071-0097, 089-0045, 089-0050, 089-0051, 089-0061, 089-0071, 089-0077, 089-0082,	STP, S	192,000	BRIDGE CLEANING	2-26004-0200
	Dets         ROCK ISLAND         ROCK ISLAND         ROCK ISLAND         ROCK ISLAND         HENRY         HENRY         LEE         ROCK ISLAND         WHITESIDE         VARIOUS         WINNEBAGO         BOONE         CARROLL         JO DAVIESS	CountyLocationSetsROCK ISLANDROCK ISLANDROCK ISLAND0.4 MI E OF ILL 92 (N) TO US 67 IN MILANROCK ISLAND0.4 MI E OF ILL 92 (N) TO US 67 IN MILANROCK ISLANDW 8 1/2 ST TO W 4TH ST IN MILANHENRYHENRYN RAILROAD ST TO SOUTH ST IN OSCOHENRYVARIOUS LOCATIONS DISTRICTWIDE(Bridges: 037-0003, 037-004, 052-0055, 081-0124, 081-0125, 081-0130, 098-0056, 098-0055, 098-0055, 098-0056, 098-0067, 098-0091)WINNEBAGOWINNEBAGOVARIOUSVARIOUSVARIOUSCARROLLJO DAVIESSOGLEVARIOUS LOCATIONS DISTRICTWIDE(Bridges: 008-0028, 008-0046, 043-0043, 071-0096, 071-0097, 089-0045, 089-0051, 089-0051, 089-0051, 089-0051, 089-0051, 089-0051, 089-0051, 089-0051, 089-0051, 089-0051, 089-0051, 089-0051, 089-0051, 089-0051, 089-0052, 088-0052, 088-0052, 088-0052, 088-0052, 088-0052, 088-0052, 088-0052, 088-0052, 088-0052, 088-0052, 088-0052, 088-0052, 088-0052, 088-0052, 088-0052, 088-0052, 088-0052, 088-0052, 088-0052, 088-0052, 088-0052, 088-0052, 088-0052, 088-0052, 088-0052, 088-0052, 088-0052, 088-0052, 088-0052, 088-0052, 088-0052, 088-0052, 088-0052, 088-0052, 088-0052, 088-0052, 088-0052, 088-0052, 088-0052, 088-0052, 088-0052, 088-0052, 088-0052, 088-0052, 088-0052, 088-0052, 088-0052, 088-0052, 088-0052, 088-0052, 088-0052, 088-0052, 088-0052, 088-0052, 088-0052, 088-0052, 088-0052, 088-0052, 088-0052, 088-0052, 088-0052, 088-0052, 088-0052, 088-0052, 088-0052, 088-0052, 088-0052, 088-0052, 088-0052, 088-0052, 088-0052, 088-0052, 088-0052, 088-0052, 088-0052, 088-0052, 088-0052, 088-0052, 088-0052, 088-0052, 088-0052, 088-0052, 088-0052, 088-0052, 088-0052, 088-0052, 088-0052, 0	CountyLocationType Of FundsDetsROCK ISLANDILL 92 & RIDGEWOOD RD IN ROCK ISLANDSTP, SROCK ISLAND0.4 MI E OF ILL 92 (N) TO US 67 IN MILANSTP, SROCK ISLAND0.4 MI E OF ILL 92 (N) TO US 67 IN MILANSTP, SROCK ISLANDW 8 1/2 ST TO W 4TH ST IN MILANSTP, SROCK ISLANDW 8 1/2 ST TO W 4TH ST IN MILANSTP, SHENRYN RAILROAD ST TO SOUTH ST IN OSCOSTP, SHENRYVARIOUS LOCATIONS DISTRICTWIDE (Bridges: 037-0003, 037-0004, 052-0055, 081-0124, 081-0125, 081-0130, 098-0056, 098-0067, 098-0091)NHPP, SWINNEBAGO BOONEVARIOUS LOCATIONS DISTRICTWIDE (Bridges: 004-0013, 101-0109, 101-0123, 101-0196, 101-0197, 101-0198)STP, SCARROLL JO DAVIESSVARIOUS LOCATIONS DISTRICTWIDE (Bridges: 008-0028, 008-0046, 043-0043, 071-0096, 071-0097, 089-0045, 089-0051, 089-0051, 089-0051, 089-0051, 089-0051, 089-0051, 089-0051, 089-0051, 089-0051, 089-0051, 089-0051, 089-0051, 089-0051, 089-0051, 089-0051, 089-0051, 089-0051, 089-0051, 089-0051, 089-0051, 089-0051, 089-0051, 089-0051, 089-0051, 089-0051, 089-0051, 089-0051, 089-0051, 089-0051, 089-0051, 089-0051, 089-0051, 089-0051, 089-0051,	CountyLocationType Of FundsEstimated Cost (Dollars)PetsROCK ISLANDILL 92 & RIDGEWOOD RD IN ROCK ISLANDSTP, S425,000ROCK ISLAND0.4 MI E OF ILL 92 (N) TO US 67 IN MILANSTP, S1,650,000ROCK ISLAND0.4 MI E OF ILL 92 (N) TO US 67 IN MILANSTP, S1,650,000ROCK ISLANDW 8 1/2 ST TO W 4TH ST IN MILANSTP, S300,000HENRYN RAILROAD ST TO SOUTH ST IN OSCOSTP, S50,000HENRYVARIOUS LOCATIONS DISTRICTWIDE (Bridges: 037-003, 037-004, 052-0055, 081-0124, 081-0125, 081-0130, 081-0125, 081-0130, 081-0124, 081-0125, 081-0130, 081-0124, 081-0125, 081-0130, 081-0124, 081-0125, 081-0130, 081-0124, 081-0125, 081-0130, 081-0124, 081-0125, 081-0130, 081-0124, 081-0125, 081-0130, 101-0195, 101-0195, 101-0196, 101-0195, 101-0196, 101-0197, 101-0198,STP, S79,000WINNEBAGO BOONEVARIOUS LOCATIONS DISTRICTWIDE (Bridges: 004-0013, 101-0196, 101-0195, 101-0196, 101-0197, 101-0198, 101-0196, 101-0197, 101-0198,STP, S79,000CARROLL JO DAVIESS OGLEVARIOUS LOCATIONS DISTRICTWIDE 089-0050, 089-0051, 089-0045, 071-0080, 077, 089-0045, 089-0051, 089-0051, 089-0051, 089-0051, 089-0052, 089-0051, 089-0061, 089-0052, 089-0051, 089-0052, 089-0051, 089-0052,STP, S192,000	County         Location         Type Of Funds         Estimated Cost (Dollars)         Type of Work / TAMP           2015         ROCK ISLAND         ILL 92 & RIDGEWOOD RD IN ROCK ISLAND         STP, S         425,000         TRAF SIGNAL MODERNIZATION MISCELLANEOUS IMPROVEME           ROCK ISLAND         0.4 MI E OF ILL 92 (N) TO US 67 IN MILAN         STP, S         1,850,000         SMART OVERLAY PATCHING COLD MILLING           ROCK ISLAND         0.4 MI E OF ILL 92 (N) TO US 67 IN MILAN         STP, S         1,850,000         SMART OVERLAY PATCHING COLD MILLING           ROCK ISLAND         W 8 1/2 ST TO W 4TH ST IN MILAN         STP, S         300,000         TRAF SIGNAL MODERNIZATION AD MIPROVEMENTS           HENRY         N RAILROAD ST TO SOUTH ST IN OSCO         STP, S         50,000         AD A IMPROVEMENTS           HENRY         VARIOUS LOCATIONS DISTRICTWIDE UEE         (Bridges: 037-0003, 037-0004, 052-0055, 081-0124, 081-0125, 01-0130, 010-0156, 101-0169, 101-0123, 101-0165, 101-0169, 101-0123, 101-0165, 101-0169, 101-0123, 101-0165, 101-0169, 101-0123, 101-0165, 101-0169, 101-0155, 101-0196, 101-0199, 101-0199, 101-0123, 101-0165, 101-0199, 101-0199, 101-0123, 101-0165, 101-0199, 101-0199, 101-0199, 101-0196, 101-0199, 101-0199, 101-0199, 101-0196, 101-0199,

**PRESERVATION - BRIDGES** STP, S DISTRICT MISCELLANEOUS 500,000 MISCELLANEOUS PROJECTS MISCELLANEOUS IMPROVEMENTS

098-0093, 098-0094, 098-0106)

Page 2-6

2-97641-0000

District 2

Route/ City	County	Location	Type Of Funds	Estimated Cost (Dollars)	Type of Work / TAMP	Project Nbr		
VARIOUS	DISTRICT-WIDE	BRIDGE DECK SEALING	STP, S	66,000	BRIDGE DECK SEALING PRESERVATION - BRIDGES	2-93010-0000		
VARIOUS GENESEO MOLINE	HENRY ROCK ISLAND	BRIDGE DECK SEALING (SOUTHWEST) (Bridges: 037-0169, 037-0170, 081-0030, 081-0031, 081-0107)	STP, S	28,000	BRIDGE DECK SEALING	2-93010-1000		
					PRESERVATION - BRIDGES			
VARIOUS COAL VALLEY MOLINE ROCK FALLS STERLING MORRISON FULTON	HENRY ROCK ISLAND WHITESIDE	BRIDGE DECK SEALING (SOUTHWEST) (Bridges: 037-0128, 081-0163, 081-0176, 098-0095, 098-0096, 098-0097, 098-0109, 098-0104, 098-0101, 098-0106, 098-0107, 098-0108, 098-0109, 098-0110, 098-0108, 098-0113, 098-0114, 098-0115, 098-0118, 098-0119, 098-6000, 098-6001)	STP, S	232,000	BRIDGE DECK SEALING	2-93010-1001		
					PRESERVATION - BRIDGES			
VARIOUS CHERRY VALLEY SOUTH BELOIT	WINNEBAGO	BRIDGE DECK SEALING (WINNEBAGO COUNTY) (Bridges: 101-0067, 101-0068, 101-0069, 101-0070, 101-0071, 101-0072, 101-0169, 101-0170, 101-0193, 101-0194)	STP, S	47,000	BRIDGE DECK SEALING	2-93010-2000		
VARIOUS ROCKFORD ROCKTON NEW MILLFORD MACHESNEY PARK DURAND	WINNEBAGO	BRIDGE DECK SEALING (WINNEBAGO COUNTY) (Bridges: 101-0046, 101-0047, 101-0048, 101-0049, 101-0050, 101-0051, 101-0052, 101-0053, 101-0054, 101-0061, 101-0062, 101-0066, 101-0101, 101-0102, 101-0127, 101-0128, 101-0151, 101-0154, 101-0157, 101-0158, 101-0160, 101-0163, 101-0164, 101-0165, 101-0166, 101-0167, 101-0174, 101-0175, 101-0176, 101-0177, 101-0178, 101-0190, 101-0191, 101-6133, 101-6201)	STP, S	147,000	BRIDGE DECK SEALING PRESERVATION - BRIDGES	2-93010-2001		

District 2

Route/ City	County	Location	Type Of Funds	Estimated Cost (Dollars)	Type of Work / TAMP	Project Nbr
VARIOUS	LEE LASALLE	BRIDGE DECK SEALING (VARIOUS COUNTIES) (Bridges: 052-0050, 052-0051, 052-0054, 052-0055, 052-0058, 052-0059)	STP, S	44,000	BRIDGE DECK SEALING	2-93010-3000
					PRESERVATION - BRIDGES	
VARIOUS	CARROLL	BRIDGE DECK SEALING (VARIOUS COUNTIES)	STP, S	106,000	BRIDGE DECK SEALING	2-93010-3001
HANOVER BYRON	JO DAVIESS	(Bridges: 008-0005, 008-0015, 008-0031, 008-0032, 008-0049, 008-0050,				
	LEE	008-0051, 043-0036, 043-0042,				
	OGLE	043-0050, 043-0080, 052-0063, 052-0080, 052-0081, 052-1005, 071-0040)				
					PRESERVATION - BRIDGES	
VARIOUS	DISTRICT-WIDE	ENVIRONMENTAL MAINTENANCE & TREE MITIGATION	S	50,000	MISCELLANEOUS	2-21511-0220
					MISCELLANEOUS IMPROVEM	ENTS
VARIOUS	DISTRICT-WIDE	HIGHWAY SAFETY IMPROVEMENT PROGRAM PROJECTS	HSIP, S	27,000	SAFETY IMPROVEMENTS	2-97460-1224
					MISCELLANEOUS IMPROVEM	ENTS
VARIOUS	DISTRICT-WIDE	MISCELLANEOUS UTILITY ADJUSTMENTS	S	50,000	UTILITY ADJUSTMENT MISCELLANEOUS IMPROVEM	2-99902-0000 ENTS

#### STATE ENGINEERING PROJECTS

Interstates

I 39 ROCHELLE	OGLE	UP RR 0.7 MI S OF ILL 38 (Bridges: 071-0059, 071-0060)	NHPP, S	300,000	P.E. (PHASE I) PRESERVATION - BRIDGES	2-20189-0101
I 39 US 20 ROCKFORD BYP ROCKFORD CHERRY VALLEY	WINNEBAGO	I-39: 0.8 MI N OF BLACKHAWK RD TO I-90 & US 20: I-39 TO 0.3 MI E OF KISHWAUKEE RIVER & HARRISON AVE: BELL SCHOOL RD TO I-39 (Bridges: 101-0067, 101-0068, 101-0069, 101-0070, 101-0071, 101-0072, 101-0131, 101-0136, 101-0139, 101-0140, 101-0141, 101-2025)	NHPP, S	1,913,000	P.E. (PHASE II) RECONSTRUCTION - BRIDGES	2-15970-0014

**District 2** 

Route/ City	County	Location	Type Of Funds	Estimated Cost (Dollars)	Type of Work / TAMP	Project Nbr
I 39 US 20 ROCKFORD BYP ROCKFORD CHERRY VALLEY	WINNEBAGO	I-39: 0.8 MI N OF BLACKHAWK RD TO I-90 & US 20: I-39 TO 0.3 MI E OF KISHWAUKEE RIVER & HARRISON AVE: BELL SCHOOL RD TO I-39 (Bridges: 101-0067, 101-0068, 101-0069, 101-0070, 101-0071, 101-0072, 101-0131, 101-0136, 101-0139, 101-0140, 101-0141, 101-2025)	S	600,000	RR ENGINEERING	2-15970-0011
					RECONSTRUCTION - BRIDGES	;
80   74   280	HENRY	AT INTCHG I-74/80/280 (Bridges: 037-0031, 037-0032)	NHPP, S	1,400,000	P.E. (PHASE II)	2-20078-0102
COLONA					RECONSTRUCTION - BRIDGES	;
U.S. Routes						_
US 20 HARRISON AVE CHERRY VALLEY	WINNEBAGO	I-39: 0.8 MI N OF BLACKHAWK RD TO I-90 & US 20: I-39 TO 0.3 MI E OF KISHWAUKEE RIVER & HARRISON AVE: BELL SCHOOL RD TO I-39 (Bridges: 101-0073, 101-0074, 101-1015)	NHPP, S	217,000	P.E. (PHASE II)	2-15970-0403
		(Bildges. 101-0073, 101-0074, 101-1013)			RECONSTRUCTION - PAVEMEN	ITS
Illinois Routes						
ILL 2 BYRON	OGLE WINNEBAGO	ILL 72 (E) IN BYRON TO BELTLINE RD S OF ROCKFORD (Bridges: 071-9904)	NHPP, S	200,000	P.E. (PHASE I) P.E. (CONSULTANT TSL)	2-06140-0209
					RECONSTRUCTION - PAVEMEN	ITS
ILL 2 BYRON	OGLE WINNEBAGO	ILL 72 (E) IN BYRON TO BELTLINE RD S OF ROCKFORD (Bridges: 071-1095, 071-1097, 071-1098, 071-1099, 071-1100, 071-1101, 071-9903, 071-9904, 101-1017, 101-1018, 101-1019, 101-1021, 101-1022)	NHPP, S	5,000,000	P.E. (PHASE II)	2-06140-0202
		,			RECONSTRUCTION - PAVEMEN	NTS
ILL 2 ILL 75 SOUTH BELOIT	WINNEBAGO	PRAIRIE HILL RD TO WISCONSIN STATE LINE IN SOUTH BELOIT	NHPP, S	500,000	P.E. (PHASE I)	2-29295-0107
					REHABILITATION - PAVEMENTS	3
ILL 81 KEWANEE	HENRY	0.1 MI W OF UNION ST TO 0.3 MI W OF ILL 78 IN KEWANEE	STP, S	400,000	P.E. (PHASE II)	2-00820-0102
					RECONSTRUCTION - PAVEMEN	ITS

**District 2** 

		District 2				-
Route/ City	County	Location	Type Of Funds	Estimated Cost (Dollars)	Type of Work / TAMP	Project Nbr
ILL 84	WHITESIDE	JOHNSON CREEK 2.5 MI N OF ILL 136 & BNSF RR 2 MI S OF CARROLL CO LINE (Bridges: 098-0095, 098-0096)	S	50,000	RR ENGINEERING	2-46100-0005
					PRESERVATION - BRIDGES	
ILL 92 EAST MOLINE MOLINE	ROCK ISLAND	ILL 84 (N) IN SILVIS TO 48TH ST IN MOLINE	NHPP, S	2,000,000	P.E. (PHASE I)	2-98500-0002
MOLINE					RECONSTRUCTION - PAVEMEI	NTS
ILL 173 POPLAR GROVE CAPRON	BOONE	0.4 MI E OF ILL 76 TO MCHENRY CO LINE	NHPP, S	1,000,000	P.E. (PHASE II)	2-11030-0104
OALKON					REHABILITATION - PAVEMENTS	3
ILL 251 HARRISON AVE ROCKFORD	WINNEBAGO	KISHWAUKEE ST TO E OF 9TH ST IN ROCKFORD	NHPP, S	550,000	P.E. (PHASE I)	2-24300-0101
RUCKFURD					RECONSTRUCTION - PAVEMEI	NTS
Other Roads & Stre	ets					
SPRINGFIELD AVE	WINNEBAGO	N FORK KENT CREEK 0.5 MI S OF ILL 70	NHPP, S	150,000	P.E. (PHASE II)	2 20447 0402
ROCKFORD	WINNEBAGO	(Bridges: 101-0100)	NHFF, 3	150,000	P.E. (CONSULTANT TSL)	2-20117-0102
					RECONSTRUCTION - BRIDGES	8
VARIOUS	DISTRICT-WIDE	SURVEY & RIGHT-OF-WAY DOCUMENTS	S	500,000	P.E. (ROW) P.E. SURVEYS (ROW)	2-49992-0300
					MISCELLANEOUS IMPROVEME	
VARIOUS	DISTRICT-WIDE	ON-CALL ENGINEERING STRUCTURES	S	500,000	P.E. (PHASE II) MISCELLANEOUS IMPROVEME	2-21006-0100 ENTS
VARIOUS	DISTRICT-WIDE	ON-CALL ENGINEERING	S	500,000	P.E. (PHASE I) P.E. (PHASE II)	2-20327-0001
					P.E. (CONSULTANT PLANS) MISCELLANEOUS IMPROVEME	ENTS
VARIOUS	DISTRICT-WIDE	ON-CALL ENGINEERING	S	500,000	P.E. (PHASE I) P.E. (PHASE II)	2-20329-0001
					P.E. (CONSULTANT PLANS) MISCELLANEOUS IMPROVEME	INTS
VARIOUS	DISTRICT-WIDE	ON-CALL ENGINEERING	S	500,000	P.E. (PHASE I) P.E. (PHASE II) P.E. (CONSULTANT PLANS) MISCELLANEOUS IMPROVEME	2-20974-0001

District 2

Route/ City	County	Location	Type Of Funds	Estimated Cost (Dollars)	Type of Work / TAMP	Project Nbr
/ARIOUS	DISTRICT-WIDE	ON-CALL ENGINEERING	S	500,000	P.E. (PHASE I) P.E. (PHASE II) P.E. (CONSULTANT PLANS) MISCELLANEOUS IMPROVEM	2-20976-0000
/ARIOUS	DISTRICT-WIDE	ON-CALL ENGINEERING	S	500,000	P.E. (PHASE I) P.E. (PHASE II) P.E. (CONSULTANT PLANS) MISCELLANEOUS IMPROVEM	2-20977-0000
/ARIOUS	DISTRICT-WIDE	ON-CALL ENGINEERING	S	500,000	P.E. (PHASE I) P.E. (PHASE II) P.E. (CONSULTANT PLANS) MISCELLANEOUS IMPROVEM	2-20978-0000
/ARIOUS	DISTRICT-WIDE	ON-CALL ENGINEERING	S	500,000	P.E. (PHASE I) P.E. (PHASE II) P.E. (CONSULTANT PLANS) MISCELLANEOUS IMPROVEM	2-20979-0000
/ARIOUS	DISTRICT-WIDE	ON-CALL ENGINEERING	S	500,000	P.E. (PHASE I) P.E. (PHASE II) P.E. (CONSULTANT PLANS) MISCELLANEOUS IMPROVEM	2-20980-0000
/ARIOUS	DISTRICT-WIDE	ON-CALL ENGINEERING	S	500,000	P.E. (PHASE I) P.E. (PHASE II) P.E. (CONSULTANT PLANS) MISCELLANEOUS IMPROVEM	2-20981-0000
/ARIOUS	DISTRICT-WIDE	ON-CALL ENGINEERING	S	500,000	P.E. (PHASE I) P.E. (PHASE II) P.E. (CONSULTANT PLANS) MISCELLANEOUS IMPROVEM	2-20982-0000
/ARIOUS	DISTRICT-WIDE	CONSTRUCTION ENGINEERING	S	1,000,000	CONSTRUCTION ENGINEERING MISCELLANEOUS IMPROVEM	2-30122-0000
/ARIOUS	DISTRICT-WIDE	CONSTRUCTION ENGINEERING	S	1,500,000	CONSTRUCTION ENGINEERING	2-30068-0000
/ARIOUS	DISTRICT-WIDE	CONSTRUCTION ENGINEERING	S	1,000,000	MISCELLANEOUS IMPROVEM CONSTRUCTION ENGINEERING MISCELLANEOUS IMPROVEM	2-30069-0000

#### **District 2**

		Page

Route/ City	County	Location	Type Of Funds	Estimated Cost (Dollars)	Type of Work / TAMP	Project Nbr
		STATE LAND ACQUISITIC	N PROJE	CTS		
U.S. Routes						
US 6	HENRY	0.3 MI W TO 0.5 MI E OF OSCO RD	S	20,000	LAND ACQUISITION MISCELLANEOUS IMPROVEM	2-20268-0003 ENTS
US 20 STOCKTON	JO DAVIESS	0.2 MI W OF LOGEMANN RD TO RUSH ST IN STOCKTON (Bridges: 043-1102, 043-1104, 043-1105, 043-1106, 043-C006, 043-1110, 043-1107, 043-0036, 043-1026)	S	470,000	LAND ACQUISITION	2-97140-0303
					RECONSTRUCTION - PAVEME	NTS
US 20 ILL 73	STEPHENSON	US 20: 0.4 MI W OF ILL 73 TO 1 MI E (REES RD) & ILL 73: 0.4 MI N TO 0.2 MI S OF US 20 (Bridges: 089-1133, 089-1075, 089-1139, 089-1140, 089-1032)	S	270,000	LAND ACQUISITION	2-77140-0104
		,			MISCELLANEOUS IMPROVEM	ENTS
US 20	BOONE	0.4 MI W OF WHEELER RD TO 0.1 MI E OF IPSEN RD (Bridges: 004-9900, 004-0004)	S	250,000	LAND ACQUISITION	2-30177-0103
					RECONSTRUCTION - PAVEME	NTS
US 67 ROCK ISLAND	ROCK ISLAND	2ND AVE TO 5TH AVE IN ROCK ISLAND	S	25,000	LAND ACQUISITION	2-53514-0003 ENTS
Illinois Routes					h	
ILL 2 ROCKFORD	WINNEBAGO	0.2 MI S OF CLIFTON AVE TO POND ST IN ROCKFORD	S	10,000	LAND ACQUISITION	2-20218-0103
					PRESERVATION - PAVEMENTS	8
ILL 2 ROCKTON	WINNEBAGO	ROCK RIVER IN ROCKTON (Bridges: 101-0125, 101-0126)	S	50,000		2-16270-0107
					RECONSTRUCTION - BRIDGE	
ILL 38 ROCHELLE	OGLE	DEMENT RD E OF ROCHELLE TO 0.5 MI W OF MULFORD RD	S	500,000	LAND ACQUISITION	2-20430-0103

District 2

Route/ City	County	Location	Type Of Funds	Estimated Cost (Dollars)	Type of Work / TAMP	Project Nbr
ILL 78 MOUNT CARROLL	CARROLL	CARROLL CREEK IN MT CARROLL TO US 52 / ILL 64	S	100,000	LAND ACQUISITION	2-11080-0101
					MAINTENANCE - PAVEMENTS	
ILL 78	HENRY	COAL CREEK	S	20,000	LAND ACQUISITION MAINTENANCE - PAVEMENTS	2-20275-0003
ILL 81 KEWANEE	HENRY	0.1 MI W OF UNION ST TO 0.3 MI W OF ILL 78 IN KEWANEE	S	400,000	LAND ACQUISITION	2-00820-0103
					RECONSTRUCTION - PAVEMEN	ITS
ILL 84 CLEVELAND RD COLONA	HENRY	ILL 84: ROCK RIVER AT ROCK ISLAND CO LINE TO 0.2 MI N OF US 6 & CLEVELAND RD: ILL 84 TO 0.2 MI E	STP, S	539,000	LAND ACQUISITION	2-30062-0101
					RECONSTRUCTION - PAVEMEN	ITS
ILL 92 ANDALUSIA ROCK ISLAND	ROCK ISLAND	115TH ST (W) IN ANDALUSIA TO 0.4 MI E OF ILL 92 (N)	S	150,000	LAND ACQUISITION	2-07860-0103
					REHABILITATION - PAVEMENTS	5
ILL 136 FULTON	WHITESIDE	4TH ST TO 0.1 MI W OF ILL 84 IN FULTON	S	20,000	LAND ACQUISITION	2-53511-0003
					MISCELLANEOUS IMPROVEME	NTS
Other Roads & Stre	<u>ets</u>					
VARIOUS	DISTRICT-WIDE	MISCELLANEOUS LAND ACQUISITION FOR ADA RAMPS	S	50,000	LAND ACQUISITION	2-23045-0100
					MISCELLANEOUS IMPROVEME	NTS
VARIOUS	DISTRICT-WIDE	PRE-LAND ACQUISITION ACTIVITY	S	50,000	PRE-ACQUISITION ACTIVITY	2-96001-0700
					MISCELLANEOUS IMPROVEME	NTS
VARIOUS	DISTRICT-WIDE	POST-LAND ACQUISITION ACTIVITY	S	50,000	POST-ACQUISITION ACTIVITY	2-97001-0700
					MISCELLANEOUS IMPROVEME	NTS

#### District 0

Route/

City

County

District 2				
Location	Type Of Funds	Estimated Cost (Dollars)	Type of Work / TAMP	Project Nbr

#### LOCAL CONSTRUCTION PROJECTS

7TH ST MOLINE	ROCK ISLAND	12TH AVE TO 16TH AVE (Sec. # 19-00269-00-RS)	STP, L	540,000	STANDARD OVERLAY 0.24 Miles	2-10580-0000
					REHABILITATION - PAVEMENTS	
31ST AVE ROCK ISLAND	ROCK ISLAND	ILL 92 TO US 67 (Sec. # 19-00197-00-RS)	STP, L	2,000,000	STANDARD OVERLAY 1.10 Miles	2-10582-0000
					<b>REHABILITATION - PAVEMENTS</b>	
48TH ST 53RD ST MOLINE	ROCK ISLAND	48TH ST: 0.1 MI S OF 12TH AVE TO 53RD ST; 53RD ST: 48TH ST TO 19TH AVE (Sec. # 19-00273-00-SW)	L	85,000	SIDEWALKS	2-10606-0000
					MISCELLANEOUS IMPROVEME	NTS
AVE OF THE CITIES MOLINE	ROCK ISLAND	34TH ST TO 41ST ST (Sec. # 19-00270-00-RS)	STP, L	636,000	STANDARD OVERLAY 0.49 Miles	2-10581-0000
					<b>REHABILITATION - PAVEMENTS</b>	7
CENTER ST DURAND	WINNEBAGO	NORTH ST TO HOWARD ST (Sec. # 18-00026-00-SW)	L	43,000	SIDEWALKS	2-10585-0000
		, , , , , , , , , , , , , , , , , , ,			MISCELLANEOUS IMPROVEME	NTS
CH 5 MASSBACH RD	JO DAVIESS	AT SCRUB CREEK 6 MI SE OF DERINDA CENTER (Bridges: 043-3022) (Sec. # 12-00144-00-BR)	STP, L	600,000	BRIDGE REPLACEMENT	2-10463-0000
					<b>RECONSTRUCTION - BRIDGES</b>	
CH 6 WILLOW RD	JO DAVIESS	AT MUDDY PLUM RIVER 5.5 MI SE OF STOCKTON (Bridges: 043-3018) (Sec. # 12-00143-00-BR)	STP, L	600,000	BRIDGE REPLACEMENT	2-10462-0000
					<b>RECONSTRUCTION - BRIDGES</b>	
CH 14 CH 41	HENRY	CH 14: CH 5 TO ILL 78; CH 41: ILL 82 TO ILL 81 (Sec. # 19-00162-00-RS)	STP, L	830,000	COLD IN-PLACE RECYCLING	2-10569-0000
CAMBRIDGE					PRESERVATION - PAVEMENTS	1
011 40	0755115110.011					]
CH 19 MCCONNELL RD	STEPHENSON	AT CEDAR CREEK 2.5 MI N OF DAKOTA (Bridges: 089-5007) (Sec. # 19-00187-00-BR)	STP, L	500,000	BRIDGE REPLACEMENT	2-10596-0000
					<b>RECONSTRUCTION - BRIDGES</b>	

District 2

Route/ City	County	Location	Type Of Funds	Estimated Cost (Dollars)	Type of Work / TAMP	Project Nbr
CH 35 MT MORRIS RD	OGLE	ILL 72 TO NCL OF MT MORRIS (Sec. # 17-00318-00-RS)	STP, L	770,000	STANDARD OVERLAY 4.41 Miles	2-10547-0000
					<b>REHABILITATION - PAVEMENTS</b>	
CH 35 FAIRGROUNDS RD FREEPORT	STEPHENSON	S OF FOREST RD TO ILL 26 (Sec. # 20-00185-09-PP)	STP, L	209,000	COLD IN-PLACE RECYCLING	2-10597-0000
					PRESERVATION - PAVEMENTS	
DENNY RD	BOONE	AT PISCASAW CREEK BRANCH 3.5 MI SE OF POPLAR GROVE (Bridges: 004-3055) (Sec. # 20-03121-00-BR)	STP, L	404,000	BRIDGE REPLACEMENT	2-10591-0000
		``````````````````````````````````````			<b>RECONSTRUCTION - BRIDGES</b>	]
DENNY RD	BOONE	AT PISCASAW CREEK BRANCH 3.5 MI SE OF POPLAR GROVE (Bridges: 004-3055) (Sec. # 20-03121-00-BR)	HIP	96,000	BRIDGE REPLACEMENT	2-10591-0010
					<b>RECONSTRUCTION - BRIDGES</b>	]
DIVISION ST FARGO AVE DIXON	LEE	DIVISION ST: GALENA AVE (ILL 26) TO FARGO AVE; FARGO AVE: DIVISION ST TO US 52 (Sec. # 19-00181-00-SW)	STP, L	760,000	STANDARD OVERLAY 0.51 Miles	2-10593-0000
					<b>REHABILITATION - PAVEMENTS</b>	
DIXON AVE ROCK FALLS	WHITESIDE	ILL 40 TO I&M FEEDER CANAL (Sec. # 18-00136-00-FP)	STP, L	1,500,000	RECONSTRUCTION 0.53 Miles	2-10562-0000
					RECONSTRUCTION - PAVEMEN	ITS
DIXON AVE	WHITESIDE	AT HOWLAND CREEK 2.6 MI E OF ROCK FALLS (Bridges: 098-3001) (Sec. # 17-00228-00-BR)	STP, L	1,600,000	BRIDGE REPLACEMENT	2-10576-0000
					<b>RECONSTRUCTION - BRIDGES</b>	]
GAP RD FRANKLIN RD FRANKLIN GROVE	LEE	GAP RD: ILL 38 TO FRANKLIN RD; FRANKLIN RD: WCL VILLAGE OF FRANKLIN GROVE TO US 30	STP, L	1,013,000	STANDARD OVERLAY 6.18 Miles	2-10594-0000
		(Sec. # 20-00345-00-RS)			REHABILITATION - PAVEMENTS	;
GLEASMAN RD	WINNEBAGO	AT UNNAMED CREEK 0.2 MI E OF ROCKTON AVE & AT UNNAMED CREEK 0.1 MI E OF RIVERVIEW TRAIL (Bridges: 101-5016, 101-5167) (Sec. # 17-00654-00-BR)	STP, L	630,000	CULVERT REPLACEMENT	2-10544-0000
					<b>RECONSTRUCTION - BRIDGES</b>	

Page 2 - 15

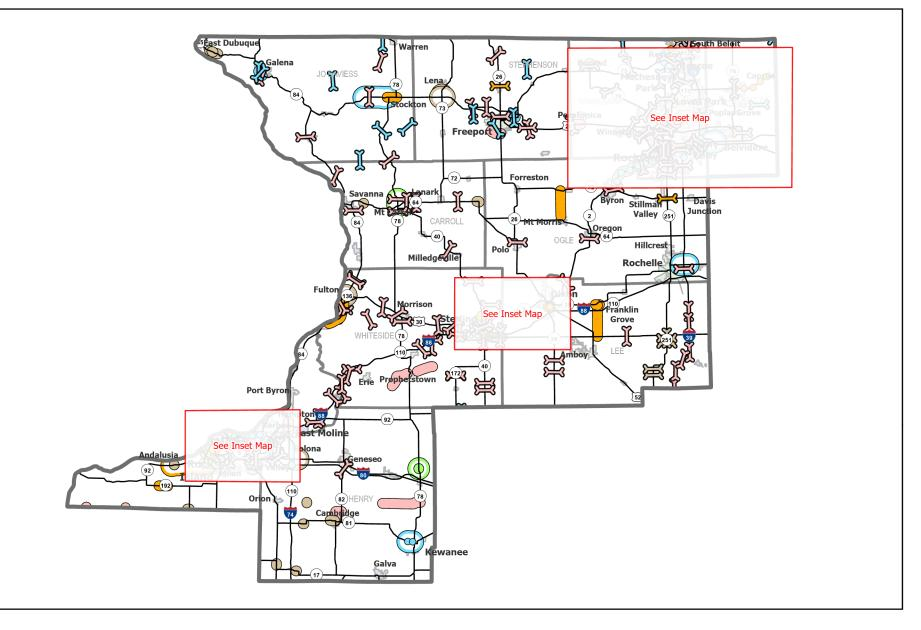
**RECONSTRUCTION - BRIDGES** 

District 2

Route/ City	County	Location	Type Of Funds	Estimated Cost (Dollars)	Type of Work / TAMP	Project Nbr
PARK CT FREEPORT	STEPHENSON	AT YELLOW CREEK AT KRAPE PARK (Bridges: 089-6003) (Sec. # 17-00164-00-BR)	STP, L	1,900,000	BRIDGE REPLACEMENT	2-10538-0000
					RECONSTRUCTION - BRIDGES	
RIVER DR MOLINE	ROCK ISLAND	34TH ST TO 41ST ST (Sec. # 19-00272-00-RS)	STP, L	645,000	STANDARD OVERLAY 0.50 Miles	2-10561-0000
					REHABILITATION - PAVEMENTS	5
SCHAPVILLE RD	JO DAVIESS	AT MILL CREEK 6 MI N OF ELIZABETH (Bridges: 043-3030) (Sec. # 09-00132-00-BR)	STP, L	400,000	BRIDGE REPLACEMENT	2-10432-0000
		(, , , , , , , , , , , , , , , , ,			RECONSTRUCTION - BRIDGES	
SPRING HILL RD STAR RD PROPHETSTOWN	WHITESIDE	SPRING HILL RD: HENRY RD TO PROPHETSTOWN WCL; STAR RD: PROPHETSTOWN ECL TO YORKTOWN RD (Sec. # 20-00253-00-RS)	STP, L	1,865,000	COLD IN-PLACE RECYCLING	2-10599-0000
					PRESERVATION - PAVEMENTS	]
STAGECOACH TRAIL RD	JO DAVIESS	AT CLEAR CREEK 1 MI W OF WARREN (Bridges: 043-3005) (Sec. # 11-00139-00-BR)	STP, L	600,000	BRIDGE REPLACEMENT	2-10436-0000
					<b>RECONSTRUCTION - BRIDGES</b>	
TR 199 PRESTON RD	STEPHENSON	AT PRESTON CREEK 1 MI S OF US 20 (Bridges: 089-3150) (Sec. # 20-06122-00-BR)	STP, L	350,000	BRIDGE REPLACEMENT	2-10595-0000
					RECONSTRUCTION - BRIDGES	
VARIOUS	STEPHENSON	VARIOUS LOCATIONS IN STEPHENSON CO (Sec. # 20-00185-10-PP)	STP	312,000	CHIP SEAL-A1 CHIP SEAL-A2	2-10598-0000
					PRESERVATION - PAVEMENTS	
W LE FEVRE RD STERLING	WHITESIDE	AVE L TO ILL 40 (Sec. # 16-00151-00-PV)	STP, L	1,200,000	RECONSTRUCTION 0.69 Miles	2-10520-0000
					RECONSTRUCTION - PAVEMEN	ITS
YALE BRIDGE RD	WINNEBAGO	AT SUGAR CREEK 6 MI NE OF DURAND (Bridges: 101-5162) (Sec. # 19-00671-00-BR)	STP, L	311,000	BRIDGE REPLACEMENT	2-10579-0000
					RECONSTRUCTION - BRIDGES	

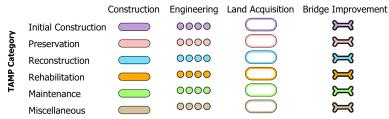
#### District 2

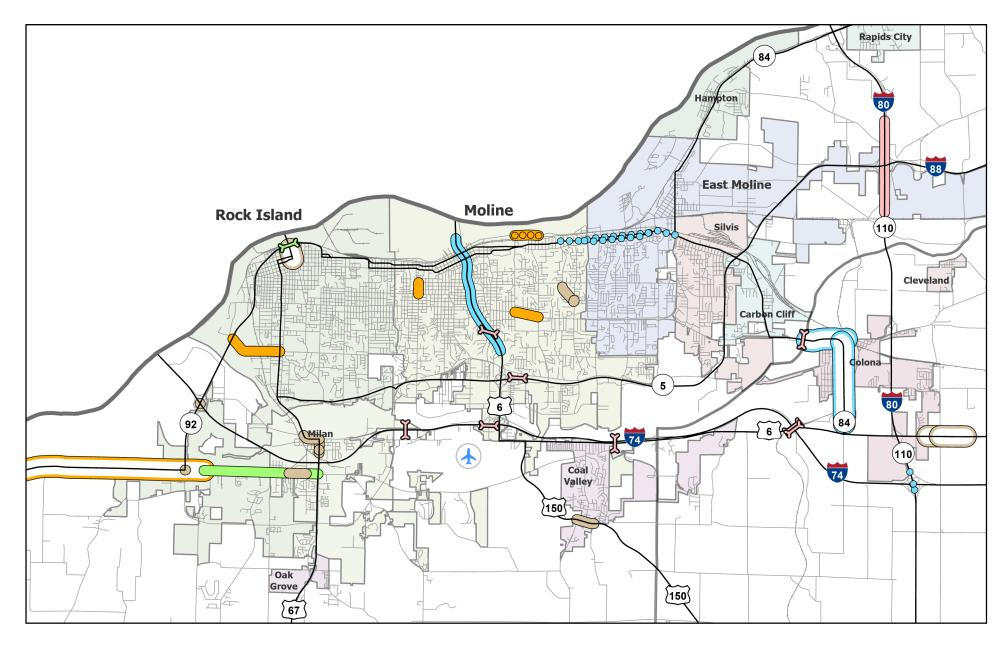
Route/ City	County	Location	Type Of Funds	Estimated Cost (Dollars)	Type of Work / TAMP	Project Nbr
		LOCAL ENGINEERING	PROJEC <sup>.</sup>	TS		
8TH AVE ROCKFORD	WINNEBAGO	AT KEITH CREEK E OF KISHWAUKEE (Bridges: 101-6043) (Sec. # 20-00637-00-BR)	STP	100,000	P.E. (PHASE II) P.E. (PHASE I)	2-10578-0011
					<b>RECONSTRUCTION - BRIDGES</b>	
DAGGERT RD	CARROLL	AT E JOHNSON CREEK 3 MI S OF MT CARROLL (Bridges: 008-3705) (Sec. # 20-08126-00-BR)	STP	144,000	P.E. (PHASE I) P.E. (PHASE II)	2-10592-0001
					RECONSTRUCTION - BRIDGES	
DIVISION ST FARGO AVE DIXON	LEE	DIVISION ST: GALENA AVE (ILL 26) TO FARGO AVE; FARGO AVE: DIVISION ST TO US 52 (Sec. # 19-00181-00-SW)	STP	32,000	CONSTRUCTION ENGINEERING	2-10593-0003
Bixon		(Sec. # 13-00101-00-3W)			REHABILITATION - PAVEMENTS	5
DIXON AVE ROCK FALLS	WHITESIDE	ILL 40 TO I&M FEEDER CANAL (Sec. # 18-00136-00-FP)	STP	96,000	CONSTRUCTION ENGINEERING	2-10562-0003
					RECONSTRUCTION - PAVEMEN	ITS
E KELTNER RD	CARROLL	AT E FORK PLUM RIVER 0.5 MI S OF STEPHENSON CO LINE (Bridges: 008-3201) (Sec. # 18-04120-00-BR)	STP	128,000	P.E. (PHASE I) P.E. (PHASE II)	2-10552-0001
		•			<b>RECONSTRUCTION - BRIDGES</b>	
PARK CT FREEPORT	STEPHENSON	AT YELLOW CREEK AT KRAPE PARK (Bridges: 089-6003) (Sec. # 17-00164-00-BR)	STP	80,000	CONSTRUCTION ENGINEERING	2-10538-0003
					<b>RECONSTRUCTION - BRIDGES</b>	
RIVER DR MOLINE	ROCK ISLAND	34TH ST TO 41ST ST (Sec. # 19-00272-00-RS)	STP	40,000	CONSTRUCTION ENGINEERING	2-10561-0003
					REHABILITATION - PAVEMENTS	5
YALE BRIDGE RD	WINNEBAGO	AT SUGAR CREEK 6 MI NE OF DURAND (Bridges: 101-5162) (Sec. # 19-00671-00-BR)	STP	20,000	CONSTRUCTION ENGINEERING	2-10579-0003
					RECONSTRUCTION - BRIDGES	
						_





Region 2 Engineer, Masood Ahmad 819 Depot Avenue Dixon, Illinois 61021-3500

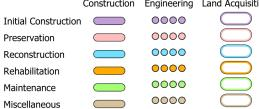


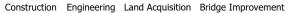


ROCK ISLAND - MOLINE AND VICINITY Region 2 Engineer, Masood Ahmad 819 Depot Avenue Dixon, Illinois 61021-3500 Airport 🔥

Category

TAMP





¥

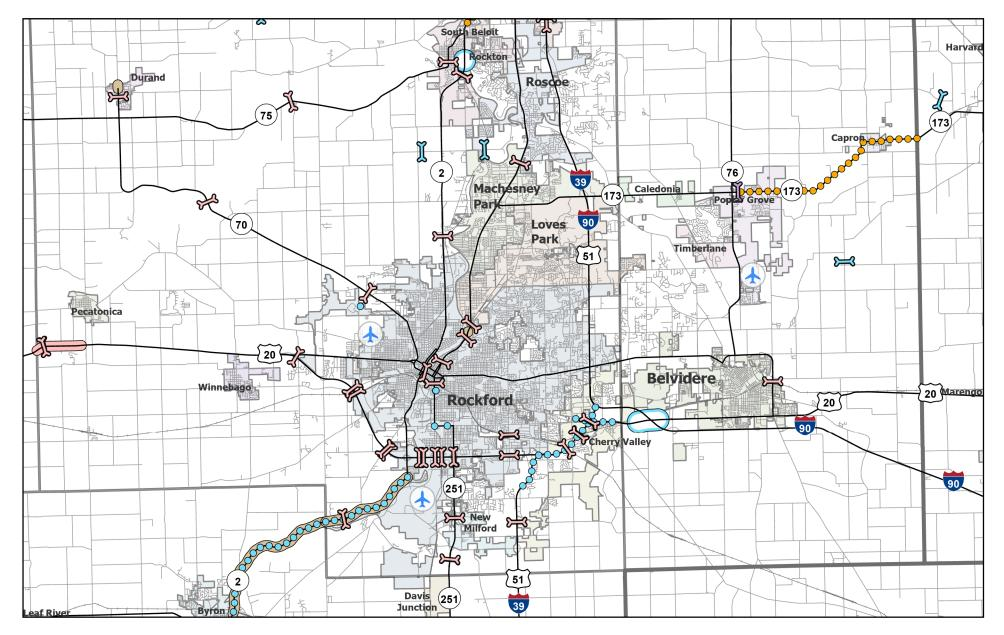
3

¥

≍

3

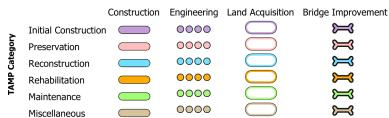
Ĩ



**ROCKFORD AND VICINITY** 

Region 2 Engineer, Masood Ahmad 819 Depot Avenue Dixon, Illinois 61021-3500





۳

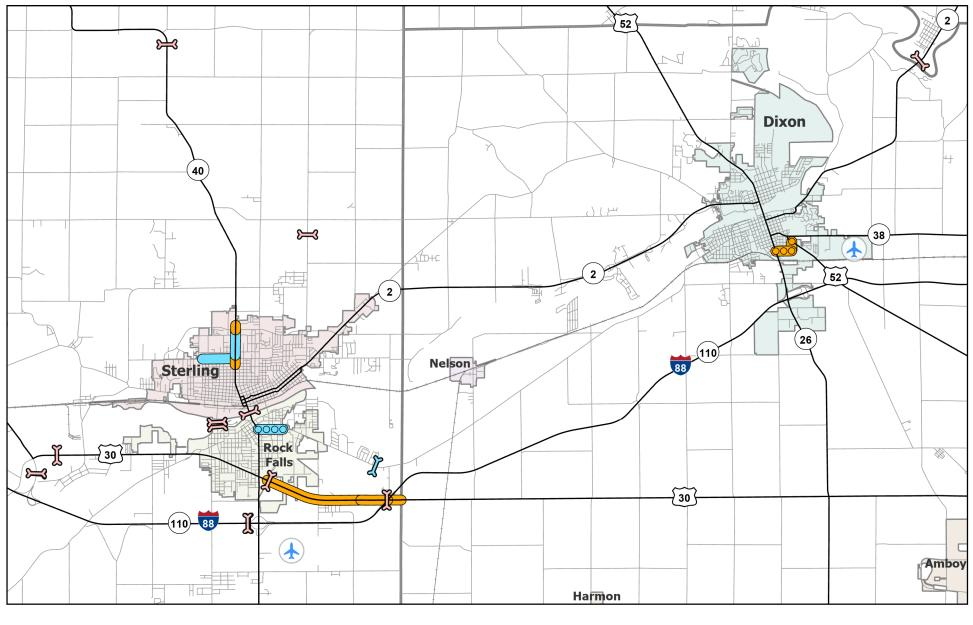
3

¥

×

3

Ĩ





# REGION 2 DISTRICT 3

#### **District 3**

		Bistrict				
Route/ City	County	Location	Type Of Funds	Estimated Cost (Dollars)	Type of Work / TAMP	Project Nbr

#### STATE CONSTRUCTION PROJECTS

#### Interstates

I 39 US 51 (SOUTHBOUND)	LASALLE	TOMAHAWK CREEK 3.5 MI N OF I-80 (Bridges: 050-0173)	NHPP, S	350,000	BRIDGE DECK OVERLAY BRIDGE JOINT REPLACE/REPAIR BRIDGE DECK REPAIRS PRESERVATION - BRIDGES	3-50173-0000
I 39 US 51 (NORTHBOUND)	LASALLE	TOMAHAWK CREEK 3.5 MI N OF I-80 (Bridges: 050-0174)	NHPP, S	350,000	BRIDGE DECK OVERLAY BRIDGE JOINT REPLACE/REPAIR BRIDGE DECK REPAIRS PRESERVATION - BRIDGES	3-50174-0000
I 55 (SOUTHBOUND)	LIVINGSTON	ROOKS CREEK 3 MI SW OF PONTIAC (Bridges: 053-0124)	NHPP, S	650,000	BRIDGE DECK OVERLAY BRIDGE JOINT REPLACE/REPAIR BRIDGE DECK REPAIRS PRESERVATION - BRIDGES	3-53124-0000
I 55 (NORTHBOUND)	LIVINGSTON	ROOKS CREEK 3 MI SW OF PONTIAC (Bridges: 053-0125)	NHPP, S	650,000	BRIDGE DECK OVERLAY BRIDGE JOINT REPLACE/REPAIR BRIDGE DECK REPAIRS PRESERVATION - BRIDGES	3-53125-0000
I 57	IROQUOIS	0.7 MI S OF BUCKLEY INTCHG TO 2 MI S OF ILL 54	NHPP, S	17,500,000	DESIGNED OVERLAY RESURFACING (INT-2ND) 6.70 Miles REHABILITATION - PAVEMENTS	3-05738-0130
I 80 (EASTBOUND)	BUREAU	MAPLE GROVE CREEK 2 MI N OF WYANET (Bridges: 006-0014)	NHPP, S	1,100,000	BRIDGE SUPERSTRUCTURE	3-06014-0000
I 80 (WESTBOUND)	BUREAU	MAPLE GROVE CREEK 2 MI N OF WYANET (Bridges: 006-0015)	NHPP, S	1,100,000	BRIDGE SUPERSTRUCTURE REHABILITATION - BRIDGES	3-06015-0000
I 80	GRUNDY	UNDER NETTLE CREEK RD 8.2 MI W OF ILL 47 (Bridges: 032-0052)	NHPP, S	300,000	BRIDGE REMOVAL/DEMOLITION MISCELLANEOUS IMPROVEMEN	3-32052-0100

Page 3 - 1

**District 3** 

Route/ City	County	Location	Type Of Funds	Estimated Cost (Dollars)	Type of Work / TAMP	Project Nbr
U.S. Routes						
US 6 MINERAL	BUREAU	1 MI E OF HENRY CO LINE TO US 34 (S) IN SHEFFIELD	STP, S	2,800,000	DESIGNED OVERLAY 4.71 Miles	3-00606-0100
					<b>REHABILITATION - PAVEMENTS</b>	
US 6 CHANNAHON MINOOKA	GRUNDY	0.7 MI W OF MCLINDON RD TO 0.5 MI E OF MCLINDON RD IN CHANNAHON	STP, S	800,000	DESIGNED OVERLAY 1.15 Miles	3-00632-0020
					<b>REHABILITATION - PAVEMENTS</b>	7
US 6 CHANNAHON MINOOKA	GRUNDY	0.5 MI E OF MCLINDON RD IN CHANNAHON TO 0.2 MI W OF WILL CO LINE	STP, S	1,700,000	STANDARD OVERLAY ADA IMPROVEMENTS 1.36 Miles	3-00632-0050
					<b>REHABILITATION - PAVEMENTS</b>	
US 24 FORREST CHATSWORTH	LIVINGSTON	0.3 MI E OF ILL 47 IN FORREST TO FORD CO LINE	NHPP, S	4,700,000	DESIGNED OVERLAY 8.75 Miles	3-02453-0040
					<b>REHABILITATION - PAVEMENTS</b>	
US 24 ILL 1 WATSEKA	IROQUOIS	SUGAR CREEK W OF ILL 1 (N) TO ILL 1 (S) IN WATSEKA	HIP	2,700,000	DESIGNED OVERLAY ADA IMPROVEMENTS 3.01 Miles	3-02438-0000
					<b>REHABILITATION - PAVEMENTS</b>	
US 34	LASALLE	SUTPHENS RUN 0.6 MI E OF E 12TH RD (Bridges: 050-0039)	STP, S	1,800,000	BRIDGE REPLACEMENT	3-50039-0100
					<b>RECONSTRUCTION - BRIDGES</b>	
US 34	LASALLE	ILL 23 (N) TO ILL 23 (S)	STP, S	2,300,000	DESIGNED OVERLAY 4.13 Miles	3-03450-0030
					<b>REHABILITATION - PAVEMENTS</b>	
US 34 SANDWICH SOMONAUK	DEKALB	0.2 MI E OF SOMONAUK RD IN SOMONAUK TO 0.1 MI E OF GLETTY RD IN SANDWICH	HIP	1,200,000	DESIGNED OVERLAY 1.58 Miles	3-03419-0000
					REHABILITATION - PAVEMENTS	
US 34 SANDWICH PLANO	DEKALB KENDALL	0.1 MI E OF GLETTY RD IN SANDWICH TO CHILTON WAY IN PLANO	STP, S	3,100,000	DESIGNED OVERLAY ADA IMPROVEMENTS 3.83 Miles	3-03419-0060
					REHABILITATION - PAVEMENTS	

Page 3-2

Page 3-3

**District 3** 

Route/ City	County	Location	Type Of	Estimated Cost		
			Funds	(Dollars)	Type of Work / TAMP	Project Nbr
US 45 US 52	KANKAKEE	N BRANCH ROCK CREEK 1.5 MI N OF MANTENO RD (Bridges: 046-0046)	NHPP, S	1,700,000	BRIDGE REPLACEMENT	3-46046-0100
					<b>RECONSTRUCTION - BRIDGES</b>	
US 45 US 52	KANKAKEE	S BRANCH ROCK CREEK 0.5 MI N OF 7000 N RD (Bridges: 046-0047)	NHPP, S	800,000	BRIDGE SUBSTRUCTURE	3-46047-0000
					REHABILITATION - BRIDGES	
US 45 DANFORTH GILMAN	IROQUOIS	NORTH ST IN DANFORTH TO US 24	STP, S	2,100,000	DESIGNED OVERLAY ADA IMPROVEMENTS 4.09 Miles	3-04538-0080
					<b>REHABILITATION - PAVEMENTS</b>	
US 52 ILL 251 MENDOTA	LASALLE	US 52 TO US 34 IN MENDOTA	STP, S	600,000	DESIGNED OVERLAY ADA IMPROVEMENTS 0.95 Miles	3-05250-0040
					RECONSTRUCTION - PAVEMEN	ITS
US 52 ILL 251 MENDOTA	LASALLE	US 34 TO 0.3 MI S OF BN RR IN MENDOTA	STP, S	1,300,000	DESIGNED OVERLAY ADA IMPROVEMENTS 0.77 Miles	3-05250-0050
					REHABILITATION - PAVEMENTS	
US 52 DONOVAN	IROQUOIS	ILL 1 TO SCL OF DONOVAN	STP, S	3,800,000	DESIGNED OVERLAY ADA IMPROVEMENTS 6.82 Miles	3-05238-0000
					<b>REHABILITATION - PAVEMENTS</b>	
US 52 IROQUOIS	IROQUOIS	SCL OF DONOVAN TO US 24 IN SHELDON	STP, S	4,200,000	DESIGNED OVERLAY ADA IMPROVEMENTS 7.71 Miles	3-05238-0020
					REHABILITATION - PAVEMENTS	
Illinois Routes						
ILL 1	IROQUOIS	COON CREEK 5.4 MI S OF US 24 (Bridges: 038-0023)	NHPP, S	1,700,000	BRIDGE REPLACEMENT	3-40090-0100
					RECONSTRUCTION - BRIDGES	
ILL 1	IROQUOIS	GAY CREEK 0.2 MI S OF WELLINGTON (Bridges: 038-0028)	NHPP, S	900,000	BRIDGE REPLACEMENT	3-38028-0000
					RECONSTRUCTION - BRIDGES	]

District 3

		District 5				
Route/ City	County	Location	Type Of Funds	Estimated Cost (Dollars)	Type of Work / TAMP	Project Nbr
ILL 9	FORD	STOCKHOLM RD IN PAXTON TO VERMILION CO LINE	STP, S	4,000,000	DESIGNED OVERLAY 7.68 Miles	3-00927-0030
					REHABILITATION - PAVEMENTS	3
ILL 17 KANKAKEE	KANKAKEE	0.3 MI W OF ROOSEVELT AVE TO US 45/52 IN KANKAKEE	STP, S	900,000	SMART OVERLAY 1.57 Miles	3-01746-0120
					PRESERVATION - PAVEMENTS	
ILL 17 ILL 1 SUN RIVER TERRACE	KANKAKEE	0.1 MI E OF LOWE RD E OF KANKAKEE TO 0.5 MI E OF ILL 1 IN SUN RIVER TERRACE	NHPP, S	1,700,000	SMART OVERLAY 5.01 Miles	3-01746-0130
SUN RIVER TERRACE					PRESERVATION - PAVEMENTS	7
ILL 23 OTTAWA	LASALLE	US 52 (W) TO 0.2 MI N OF I-80 IN OTTAWA	HIP	4,000,000	DESIGNED OVERLAY 6.33 Miles	3-02350-0020
					REHABILITATION - PAVEMENTS	6
ILL 26 OHIO	BUREAU	STREAM 0.2 MI S OF ILL 92 (Bridges: 006-2515)	NHPP, S	406,000	CULVERT REPLACEMENT	3-06026-2515
					MISCELLANEOUS IMPROVEME	INTS
ILL 29	BUREAU	UNNAMED STREAM 0.5 MI W OF DEPUE RD (Bridges: 006-C001)	STP, S	300,000	CULVERT REPLACEMENT	3-00629-0000
					MISCELLANEOUS IMPROVEME	NTS
ILL 29	BUREAU	UNNAMED STREAM 0.4 MI W OF DEPUE RD (Bridges: 006-2535)	STP, S	600,000	CULVERT REPLACEMENT	3-00629-2535
					MISCELLANEOUS IMPROVEME	INTS
ILL 29	BUREAU	UNNAMED STREAM 0.3 MI W OF DEPUE RD (Bridges: 006-2536)	STP, S	600,000	CULVERT REPLACEMENT	3-00629-2536
					MISCELLANEOUS IMPROVEME	NTS
ILL 29 DE PUE	BUREAU	UNNAMED STREAM 0.2 MI W OF DEPUE RD (Bridges: 006-2537)	STP, S	500,000	CULVERT REPLACEMENT	3-00629-2537
		( <b>)</b>			MISCELLANEOUS IMPROVEME	INTS
ILL 29	BUREAU	UNNAMED STREAM 0.1 MI W OF DEPUE RD (Bridges: 006-2538)	STP, S	400,000	CULVERT REPLACEMENT	3-00629-2538
					MISCELLANEOUS IMPROVEME	NTS
ILL 29 DE PUE	BUREAU	UNNAMED STREAM 0.1 MI E OF DEPUE RD (Bridges: 006-2540)	STP, S	600,000	CULVERT REPLACEMENT	3-00629-2540
					MISCELLANEOUS IMPROVEME	NTS

District 3

Route/ City	County	Location	Type Of Funds	Estimated Cost (Dollars)	Type of Work / TAMP	Project Nbr
LL 29 SPRING VALLEY	BUREAU	NEGRO CREEK NEAR DEPUE TO ILL 89 IN SPRING VALLEY	STP, S	700,000	SMART OVERLAY 3.18 Miles	3-02906-0040
					PRESERVATION - PAVEMENTS	
LL 38 DEKALB	DEKALB	JOHN HUBER PKWY (S) TO ILL 23 IN DEKALB	NHPP, S	2,800,000	STANDARD OVERLAY ADA IMPROVEMENTS 2.48 Miles	3-03819-0040
					<b>REHABILITATION - PAVEMENTS</b>	
LL 38 MAPLE PARK DEKALB CORTLAND	DEKALB	ILL 23 TO PEACE RD IN DEKALB & 0.1 MI W OF LOVES RD IN CORTLAND TO KANE CO LINE	STP, NHPP, S	5,000,000	DESIGNED OVERLAY ADA IMPROVEMENTS 7.29 Miles	3-03819-0010
CORTLAND					REHABILITATION - PAVEMENTS	
LL 38 DEKALB CORTLAND	DEKALB	PEACE RD IN DEKALB TO 0.1 MI W OF LOVES RD IN CORTLAND	HIP	900,000	DESIGNED OVERLAY	3-03819-0030
001112112					MAINTENANCE - PAVEMENTS	
LL 47 FORREST STRAWN	LIVINGSTON	US 24 IN FORREST TO FORD CO LINE	NHPP, S	5,100,000	DESIGNED OVERLAY ADA IMPROVEMENTS 9.35 Miles	3-04753-0000
					<b>REHABILITATION - PAVEMENTS</b>	
LL 47 SIBLEY GIBSON CITY	FORD	LIVINGSTON CO LINE TO 9TH ST IN GIBSON CITY	NHPP, S	3,000,000	SMART OVERLAY 10.58 Miles	3-04727-0050
					PRESERVATION - PAVEMENTS	
LL 54 ONARGA	IROQUOIS	0.4 MI W OF I-57 TO US 45 IN ONARGA	STP, S	1,400,000	DESIGNED OVERLAY ADA IMPROVEMENTS 1.55 Miles	3-05438-0020
					<b>REHABILITATION - PAVEMENTS</b>	
LL 54 THAWVILLE	FORD IROQUOIS	ILL 115 IN ROBERTS TO SPRING CREEK	S	100,000	CRACK & JOINT SEALING	3-64720-2201
					PRESERVATION - PAVEMENTS	
LL 64 SYCAMORE	DEKALB	CLARE RD TO 0.4 MI W OF ILL 23 (S) IN SYCAMORE	STP, S	3,800,000	DESIGNED OVERLAY 6.59 Miles	3-06419-0020
					<b>REHABILITATION - PAVEMENTS</b>	]

**District 3** 

		District S				
Route/ City	County	Location	Type Of Funds	Estimated Cost (Dollars)	Type of Work / TAMP	Project Nbr
ILL 71 NEWARK YORKVILLE	KENDALL	LASALLE CO LINE TO 0.2 MI W OF ILL 47 IN YORKVILLE	HIP	6,600,000	DESIGNED OVERLAY ADA IMPROVEMENTS 10.24 Miles	3-07147-0050
					REHABILITATION - PAVEMENTS	
LL 71 YORKVILLE OSWEGO	KENDALL	0.5 MI E OF ILL 126 TO W OF ORCHARD RD W OF OSWEGO (Bridges: 047-0059, 047-2528, 047-2529, 047-2569)	NHPP, S	20,000,000	ADDITIONAL LANES 0.01 Miles	3-07147-0200
					INITIAL CONSTRUCTION - PAVE	MENTS
ILL 71 YORKVILLE OSWEGO	KENDALL	0.5 MI E OF ILL 126 TO W OF ORCHARD RD W OF OSWEGO (Bridges: 047-0059, 047-2528, 047-2529, 047-2569)	NHPP, HIP, S	17,000,000	RECONSTRUCTION BRIDGE REPLACEMENT CULVERT REPLACEMENT 3.72 Miles	3-07147-0210
					RECONSTRUCTION - PAVEMEN	ITS
LL 71 OSWEGO YORKVILLE	KENDALL	0.5 MI E OF ILL 126 TO W OF ORCHARD RD W OF OSWEGO	S	1,000,000	UTILITY ADJUSTMENT	3-07147-0205
IONWELL					INITIAL CONSTRUCTION - PAVE	MENTS
ILL 72 KINGSTON KIRKLAND GENOA	DEKALB	BULL RUN CREEK IN KIRKLAND TO STATE ST IN GENOA	STP, S	4,600,000	DESIGNED OVERLAY ADA IMPROVEMENTS 8.12 Miles	3-07219-0020
GENOA					REHABILITATION - PAVEMENTS	
LL 89 LAMOILLE ARLINGTON CHERRY	BUREAU	US 34 IN LAMOILLE TO 0.2 MI S OF PLANK RD IN CHERRY	STP, S	4,400,000	DESIGNED OVERLAY ADA IMPROVEMENTS 7.55 Miles	 3-08906-0010
CHERRI					REHABILITATION - PAVEMENTS	
LL 92	BUREAU	I&M FEEDER CANAL 1 MI E OF ILL 172 (Bridges: 006-0096)	STP, S	1,600,000	BRIDGE REPLACEMENT	3-06096-0000
		( <b>)</b>			<b>RECONSTRUCTION - BRIDGES</b>	
LL 92 OHIO LAMOILLE	BUREAU	ILL 26 IN OHIO TO US 34 N OF LAMOILLE	STP, S	5,000,000	DESIGNED OVERLAY ADA IMPROVEMENTS 10.07 Miles	3-09206-0000
					REHABILITATION - PAVEMENTS	
ILL 102 BOURBONNAIS	KANKAKEE	WILL CO LINE TO US 45/52 IN BOURBONNAIS	STP, S	5,000,000	DESIGNED OVERLAY ADA IMPROVEMENTS 8.14 Miles	3-10246-0010
					REHABILITATION - PAVEMENTS	
					h	

**District 3** 

		2.00.000				
Route/ City	County	Location	Type Of Funds	Estimated Cost (Dollars)	Type of Work / TAMP	Project Nbr
ILL 113 COAL CITY DIAMOND	GRUNDY	LINCOLN ST IN COAL CITY TO WILL CO LINE	STP, S	1,200,000	DESIGNED OVERLAY ADA IMPROVEMENTS 1.58 Miles	3-11332-0060
					<b>REHABILITATION - PAVEMENTS</b>	;
ILL 115	FORD	SCL OF CABERY TO ILL 116	STP, S	3,400,000	DESIGNED OVERLAY 7.83 Miles	3-11527-0040
					<b>REHABILITATION - PAVEMENTS</b>	
ILL 116 PONTIAC	LIVINGSTON	ILL 23 TO PEARL ST IN PONTIAC	STP, S	2,100,000	DESIGNED OVERLAY ADA IMPROVEMENTS 1.72 Miles	3-11653-0040
					<b>REHABILITATION - PAVEMENTS</b>	;
Other Roads & Stre	ets					
MAIN ST OLD US 45 CHEBANSE	IROQUOIS	FIRST SOUTH ST IN CHEBANSE TO THIRD AVE IN CLIFTON	STP, S	2,900,000	DESIGNED OVERLAY ADA IMPROVEMENTS 4.73 Miles	3-04538-0110
CLIFTON					REHABILITATION - PAVEMENTS	;
MAIN ST CLIFTON	IROQUOIS	THIRD AVE TO CH 4 IN CLIFTON	STP, S	1,000,000	RECONSTRUCTION 0.46 Miles	3-04538-0150
					RECONSTRUCTION - PAVEMEN	ITS
MOREY RD SENECA RD	GRUNDY	MOREY RD: NETTLE CREEK RD TO SENECA RD; SENECA RD: MOREY RD TO 0.3 MI S	S	500,000	STANDARD OVERLAY	3-32052-0110
					MAINTENANCE - PAVEMENTS	
VARIOUS	DISTRICT-WIDE	BRIDGE DECK SEALING	STP, S	495,000	BRIDGE DECK SEALING PRESERVATION - BRIDGES	3-27357-2200
VARIOUS	DISTRICT-WIDE	HIGHWAY SAFETY IMPROVEMENT PROGRAM	HSIP, S	5,148,000	SAFETY IMPROVEMENTS	3-47470-2200
		PROJECTS			MISCELLANEOUS IMPROVEME	NTS
VARIOUS	DISTRICT-WIDE	DISTRICT MISCELLANEOUS	S	400,000	MISCELLANEOUS PROJECTS	3-64720-2200
VARIOUS	DISTRICT-WIDE	MISCELLANEOUS RR CROSSING	S	300,000	RR CROSSING IMPROVEMENT	-
		IMPROVEMENTS			MISCELLANEOUS IMPROVEME	NTS

#### **District 3**

		2.00.1000				
Route/ City	County	Location	Type Of Funds	Estimated Cost (Dollars)	Type of Work / TAMP	Project Nbr
		STATE ENGINEERING	PROJECT	ſS		
Interstates						
I 57 KANKAKEE	KANKAKEE	AT US 45/52 INTCHG IN KANKAKEE (Bridges: 046-0052)	NHPP, S	337,000	P.E. (PHASE I)	3-46052-0007
					<b>RECONSTRUCTION - PAVEME</b>	ENTS
I 57 KANKAKEE	KANKAKEE	AT US 45/52 INTCHG IN KANKAKEE (Bridges: 046-0052)	NHPP, S	1,500,000	P.E. (PHASE II)	3-46052-0002
		(,			RECONSTRUCTION - PAVEME	ENTS
I 57 KANKAKEE	KANKAKEE	0.9 MI N OF ILL 17 TO S OF WALDRON RD (Bridges: 046-0005, 046-0006, 046-0007)	NHPP, S	1,500,000	P.E. (PHASE II)	3-05746-0012
					RECONSTRUCTION - PAVEME	ENTS
U.S. Routes						
US 6 MORRIS	GRUNDY	ASHTON RD TO ILL 47 IN MORRIS	STP, S	300,000	P.E. (PHASE I)	3-36940-0113
					INITIAL CONSTRUCTION - PA	/EMENTS
Illinois Routes						
ILL 47 YORKVILLE	KENDALL	S OF GALENA RD TO KENNEDY RD IN YORKVILLE (Dridgog) 047 2512)	NHPP, S	1,304,000	P.E. (PHASE II)	3-37560-0123
		(Bridges: 047-2512)			INITIAL CONSTRUCTION - PA	/EMENTS
ILL 50 ILL 50 A	KANKAKEE	S OF BROOKMONT BLVD TO N OF US 45/52 & INDIANA AVE TO FAIR ST IN KANKAKEE	NHPP, S	1,000,000	P.E. (PHASE I)	3-05046-0071
KANKAKEE						
					RECONSTRUCTION - PAVEME	ENTS
ILL 71 OSWEGO YORKVILLE	KENDALL	0.5 MI E OF ILL 126 TO W OF ORCHARD RD W OF OSWEGO	NHPP, S	2,000,000	CONSTRUCTION ENGINEERING	3-07147-0204
					INITIAL CONSTRUCTION - PA	/EMENTS
ILL 113 KANKAKEE	KANKAKEE	N 3320W RD (W) IN LIMESTONE TO INDIAN TRAIL IN KANKAKEE	STP, S	1,000,000	P.E. (PHASE I)	3-11346-0041
					<b>RECONSTRUCTION - PAVEME</b>	ENTS

Page 3-8

RECONSTRUCTION - PAVEMENTS

**District 3** 

Route/ City	County	Location	Type Of Funds	Estimated Cost (Dollars)	Type of Work / TAMP	Project Nbr
ILL 114 MOMENCE	KANKAKEE	ILL 1/17 TO INDIANA STATE LINE	STP, S	1,000,000	P.E. (PHASE I)	3-11446-0001
					<b>RECONSTRUCTION - PAVEMENT</b>	TS .
ILL 115 KANKAKEE	KANKAKEE	US 45/52 (WATER ST) TO JEFFERY ST IN KANKAKEE	STP, S	1,000,000	P.E. (PHASE I)	3-11546-0301
					<b>RECONSTRUCTION - PAVEMENT</b>	ſS
Other Roads & Stree	<u>ets</u>					
VARIOUS	DISTRICT-WIDE	ON-CALL ENGINEERING	S	1,000,000	PRELIMINARY ENGINEERING	3-73000-2200
					MISCELLANEOUS IMPROVEMEN	ITS
VARIOUS	DISTRICT-WIDE	ON-CALL ENGINEERING	S	1,000,000	PRELIMINARY ENGINEERING	3-73000-2201
					MISCELLANEOUS IMPROVEMEN	ITS
VARIOUS	DISTRICT-WIDE	ON-CALL ENGINEERING	S	1,300,000	PRELIMINARY ENGINEERING	3-73000-2202
					MISCELLANEOUS IMPROVEMEN	ITS
VARIOUS	DISTRICT-WIDE	LOCAL ROADS CONSULTANT	S	500,000	P.E. PROJECT MANAGERS	3-73057-2200
					MISCELLANEOUS IMPROVEMEN	ITS
VARIOUS	DISTRICT-WIDE	SUBSURFACE UTILITY ENGINEERING	S	400,000	P.E. SUBSURFACE UTILITIES	3-73783-2000
					MISCELLANEOUS IMPROVEMEN	ITS
VARIOUS	DISTRICT-WIDE	ON-CALL ENGINEERING	S	500,000	P.E. SOILS (PHASE I)	3-62857-2200
					MISCELLANEOUS IMPROVEMEN	ITS
VARIOUS	DISTRICT-WIDE	ON-CALL ENGINEERING	S	2,000,000	CONSTRUCTION ENGINEERING	3-73003-2210
					MISCELLANEOUS IMPROVEMEN	ITS
VARIOUS	DISTRICT-WIDE	ON-CALL ENGINEERING	S	2,000,000	CONSTRUCTION ENGINEERING	3-73003-2211
					MISCELLANEOUS IMPROVEMEN	ITS
VARIOUS	DISTRICT-WIDE	ON-CALL ENGINEERING	S	2,000,000	CONSTRUCTION ENGINEERING	3-73003-2212
					MISCELLANEOUS IMPROVEMEN	ITS

#### District 3

Route/ City	County	Location	Type Of Funds	Estimated Cost (Dollars)	Type of Work / TAMP	Project Nbr
		STATE LAND ACQUISITIC	IN PROJE	CTS		
Interstates 1 57 MANTENO	KANKAKEE	MANTENO INTCHG N OF KANKAKEE (Bridges: 046-0058, 046-8802)	S	1,000,000	LAND ACQUISITION RECONSTRUCTION - PAVEMEN	3-37250-0109 ITS
Other Roads & Stre	<u>eets</u>					
VARIOUS	DISTRICT-WIDE	MISCELLANEOUS LAND ACQUISITION	S	100,000	LAND ACQUISITION MISCELLANEOUS IMPROVEME	3-52003-2200 NTS
		LOCAL CONSTRUCTION	I PROJE	CTS		
1000 E RD	LIVINGSTON	AT MUD CREEK 2.5 MI SE OF MANVILLE (Bridges: 053-3182) (Sec. # 18-17119-02-BR)	STP, L	350,000	BRIDGE REPLACEMENT	3-10648-0000
2900 E RD	LIVINGSTON	AT DRAINAGE DITCH 2.5 MI N OF EMINGTON (Bridges: 053-3371) (Sec. # 18-29131-00-BR)	STP, L	350,000	RECONSTRUCTION - BRIDGES	3-10649-0000
					RECONSTRUCTION - BRIDGES	
AUTUMNWOOD DR EVANS ST OTTAWA	LASALLE	N 30TH RD TO BLUFF ST (Sec. # 17-00169-00-PV)	STP, L	1,400,000	RECONSTRUCTION 0.58 Miles	3-10660-0000
					RECONSTRUCTION - PAVEMEN	ITS

BONFIELD RD KANKAKEE CH 6 TO ILL 17 (Sec. # 16-00218-02-RS) CH 6 TO ILL 17 (Sec. # 16-00218-02-R

**District 3** 

Route/ City	County	Location	Type Of Funds	Estimated Cost (Dollars)	Type of Work / TAMP	Project Nbr
BRISBIN RD	GRUNDY	AT COLLINS RUN 1.4 MI S OF MINOOKA RD (Bridges: 032-3911) (Sec. # 19-00177-00-BR)	STP, L	550,000	BRIDGE REPLACEMENT	3-10680-0000
					<b>RECONSTRUCTION - BRIDGES</b>	]
CH 4	IROQUOIS	AT PIKE CREEK 3.3 MI W OF ILL 1 (Bridges: 038-4500) (Sec. # 11-00047-01-BR)	STP, L	700,000	BRIDGE REPLACEMENT	3-10441-0000
					RECONSTRUCTION - BRIDGES	]
CH 4 ELLIOTT RD 1000 E RD ELLIOTT	FORD	ILL 54 TO ILL 9 (Sec. # 20-00141-00-RS)	STP, S	1,550,000	STANDARD OVERLAY 6.40 Miles	3-10706-0000
					REHABILITATION - PAVEMENTS	;
CH 10 WESTON RD PONTIAC	LIVINGSTON	TORRANCE AVE TO MCLEAN CO LINE (Sec. # 18-00120-03-RS)	STP, S, L	1,750,000	STANDARD OVERLAY 7.54 Miles	3-10681-0000
					REHABILITATION - PAVEMENTS	;
CH 22 BUCKLEY RD	FORD	ILL 54 TO IROQUOIS CO LINE (Sec. # 18-00125-00-RS)	STP, S, L	800,000	DESIGNED OVERLAY 4.04 Miles	3-10640-0000
					REHABILITATION - PAVEMENTS	
CH 34C DUPONT RD	GRUNDY	AT WAUPECAN CREEK (Bridges: 032-3130) (Sec. # 19-00173-00-BR)	STP, L	850,000	BRIDGE REPLACEMENT	3-10659-0000
					<b>RECONSTRUCTION - BRIDGES</b>	]
CH 42 1000 E RD	IROQUOIS	AT TRIB LITTLE MUD CREEK 3 MI NW OF CISSNA PARK (Bridges: 038-3008) (Sec. # 17-00234-00-BR)	STP, L	550,000	BRIDGE REPLACEMENT	3-10641-0000
					<b>RECONSTRUCTION - BRIDGES</b>	]
CH 57 E 1251ST RD	LASALLE	AT VERMILION RIVER 1.2 MI N OF 18TH RD (Bridges: 050-3150) (Sec. # 15-00760-00-BR)	STP, L	4,140,000	BRIDGE REPLACEMENT	3-10525-0000
					RECONSTRUCTION - BRIDGES	1
E 1250TH RD	LASALLE	AT TRIB INDIAN CREEK 0.5 MI N OF EARLVILLE (Bridges: 050-3451) (Sec. # 18-09808-00-BR)	STP, L	470,000	BRIDGE REPLACEMENT	3-10644-0000
					RECONSTRUCTION - BRIDGES	]

Page 3 - 12

**District 3** 

Route/ City	County	Location	Type Of Funds	Estimated Cost (Dollars)	Type of Work / TAMP	Project Nbr
HOBBIE AVE KANKAKEE	KANKAKEE	ILL 50 TO ILL 17 (Sec. # 15-00278-00-FP)	STP, L	5,500,000	RECONSTRUCTION 0.83 Miles	3-10554-0000
					RECONSTRUCTION - PAVEMEN	ITS
LUCINDA AVE N 1ST ST DEKALB	DEKALB	LUCINDA AVE AT S BRANCH KISHWAUKEE RIVER 0.7 MI E OF ANNIE GLIDDEN RD; N 1ST ST AT S BRANCH KISHWAUKEE RIVER 0.6 MI N OF ILL 38 (Bridges: 019-6002, 019-6000) (Sec. # 18-00193-00-BR)	STP, L	5,601,000	BRIDGE REPLACEMENT	3-10606-0000
		X · · · ·			RECONSTRUCTION - BRIDGES	]
MAPLE AVE MANLIUS	BUREAU	AT HICKORY CREEK IN MANLIUS (Bridges: 006-6200) (Sec. # 18-00267-00-BR)	STP, L	1,256,000	BRIDGE REPLACEMENT	3-10607-0000
		X · · · ·			RECONSTRUCTION - BRIDGES	]
N 1ST ST DEKALB	DEKALB	OLD STATE RD TO BETHANY RD (Sec. # 19-00118-01-RS)	STP, L	821,000	DESIGNED OVERLAY 2.41 Miles	3-10691-0000
					REHABILITATION - PAVEMENTS	;
N LATHAM ST SANDWICH	DEKALB	SANDHURST DR TO CENTER ST (Sec. # 20-00046-00-FP)	STP, L	1,315,000	RECONSTRUCTION 0.86 Miles	3-10705-0000
					RECONSTRUCTION - PAVEMEN	ITS
NEW LEBANON RD	DEKALB	AT COON CREEK 0.3 MI S OF ILL 72 (Bridges: 019-4207) (Sec. # 17-06123-00-BR)	STP, L	450,000	BRIDGE REPLACEMENT	3-10639-0000
		•			RECONSTRUCTION - BRIDGES	]
PERU RD SEATONVILLE	BUREAU	AT NEGRO CREEK 0.1 MI S OF US 6 (Bridges: 006-6020) (Sec. # 20-00008-00-BR)	L	35,000	BRIDGE REPAIR	3-10726-0000
					UNASSIGNED	
SUYDAM RD	DEKALB	ROLLO RD TO ILL 23 (Sec. # 14-00246-00-RS)	STP, L	1,500,000	STANDARD OVERLAY 7.71 Miles	3-10540-0000
					REHABILITATION - PAVEMENTS	
VARIOUS DEKALB	DEKALB	VARIOUS LOCATIONS AT NORTHERN ILLINOIS UNIVERSITY (Sec. # 08-00003-00-PV)	HPP, L	331,000	STANDARD OVERLAY SIDEWALKS 0.29 Miles REHABILITATION - PAVEMENTS	3-10200-0040

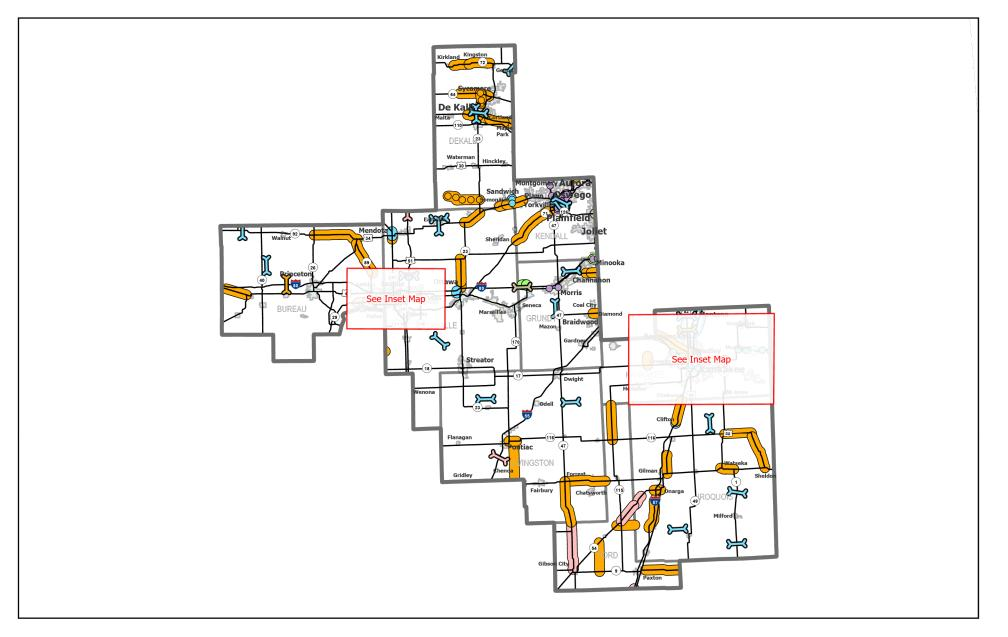
#### **District 3**

Route/ City	County	Location	Type Of Funds	Estimated Cost (Dollars)	Type of Work / TAMP	Project Nbr
		LOCAL ENGINEERING	PROJEC	TS		
CH 57 E 1251ST RD	LASALLE	AT VERMILION RIVER 1.2 MI N OF 18TH RD (Bridges: 050-3150) (Sec. # 15-00760-00-BR)	STP	272,000	CONSTRUCTION ENGINEERING	3-10525-0003
		, , , , , , , , , , , , , , , , , , ,			RECONSTRUCTION - BRIDGES	]
E 1250TH RD	LASALLE	AT TRIB INDIAN CREEK 0.5 MI N OF EARLVILLE (Bridges: 050-3451) (Sec. # 18-09808-00-BR)	STP	56,000	CONSTRUCTION ENGINEERING	3-10644-0003
					RECONSTRUCTION - BRIDGES	]
HOBBIE AVE KANKAKEE	KANKAKEE	ILL 50 TO ILL 17 (Sec. # 15-00278-00-FP)	STP	480,000	CONSTRUCTION ENGINEERING	3-10554-0003
					RECONSTRUCTION - PAVEMEN	ITS
LUCINDA AVE N 1ST ST DEKALB	DEKALB	LUCINDA AVE AT S BRANCH KISHWAUKEE RIVER 0.7 MI E OF ANNIE GLIDDEN RD; N 1ST ST AT S BRANCH KISHWAUKEE RIVER 0.6 MI N OF ILL 38 (Bridges: 019-6002, 019-6000) (Sec. # 18-00193-00-BR)	STP	237,000	CONSTRUCTION ENGINEERING	3-10606-0003
		N			RECONSTRUCTION - BRIDGES	]
MAPLE AVE MANLIUS	BUREAU	AT HICKORY CREEK IN MANLIUS (Bridges: 006-6200) (Sec. # 18-00267-00-BR)	STP	120,000	CONSTRUCTION ENGINEERING	3-10607-0003
					RECONSTRUCTION - BRIDGES	]
N 1ST ST DEKALB	DEKALB	OLD STATE RD TO BETHANY RD (Sec. # 19-00118-01-RS)	STP	33,000	CONSTRUCTION ENGINEERING	3-10691-0003
					REHABILITATION - PAVEMENTS	;
N LATHAM ST SANDWICH	DEKALB	SANDHURST DR TO CENTER ST (Sec. # 20-00046-00-FP)	STP	98,000	CONSTRUCTION ENGINEERING	3-10705-0003
					RECONSTRUCTION - PAVEMEN	ITS
NEW LEBANON RD	DEKALB	AT COON CREEK 0.3 MI S OF ILL 72 (Bridges: 019-4207) (Sec. # 17-06123-00-BR)	STP	20,000	CONSTRUCTION ENGINEERING	3-10639-0003
		``````````````````````````````````````			RECONSTRUCTION - BRIDGES	]

Page 3 - 14

#### **District 3**

Route/ City	County	Location	Type Of Funds	Estimated Cost (Dollars)	Type of Work / TAMP	Project Nbr
PEARL ST KIRKLAND	DEKALB	AT S BRANCH KISHWAUKEE RIVER 0.3 MI N OF ILL 72 (Bridges: 019-4008) (Sec. # 21-00143-01-EG)	STP	240,000	P.E. (PHASE I) P.E. (PHASE II)	3-10571-0001
					RECONSTRUCTION - BRIDGES	
SUYDAM RD	DEKALB	ROLLO RD TO ILL 23 (Sec. # 14-00246-00-RS)	STP	60,000	CONSTRUCTION ENGINEERING REHABILITATION - PAVEMENTS	3-10540-0003

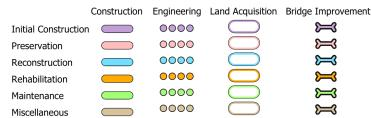


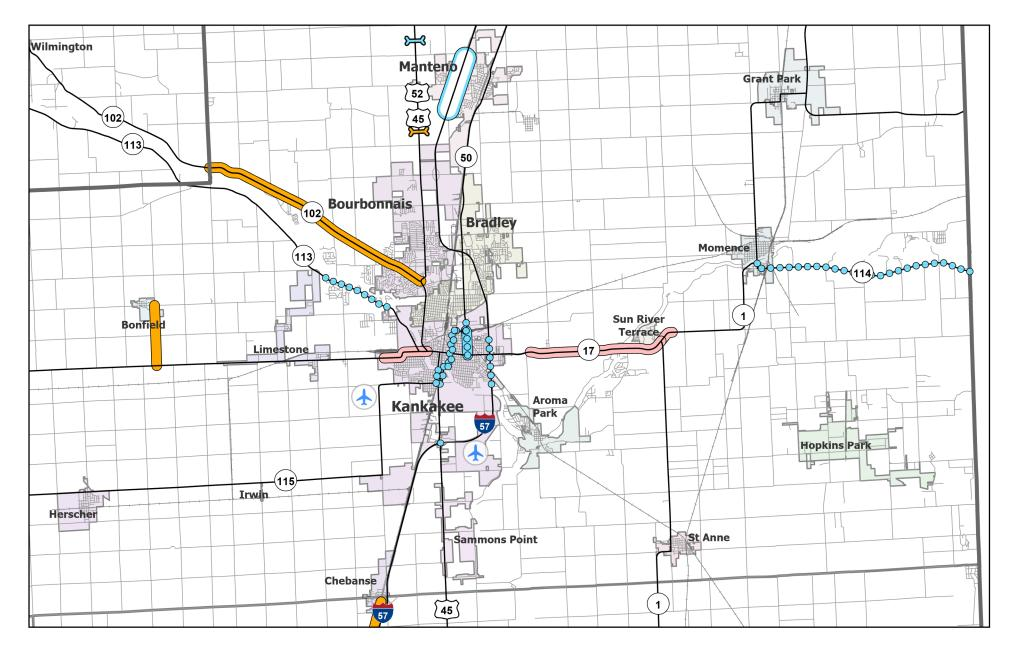
TAMP Category



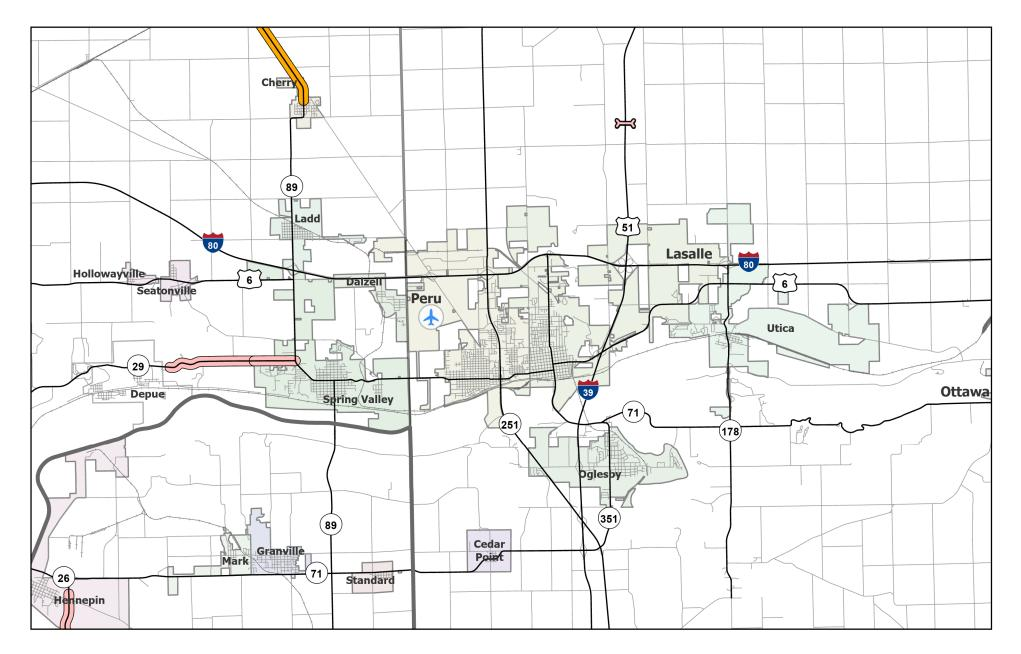


Region 2 Engineer, Masood Ahmad 700 East Norris Drive Ottawa, Illinois 61350-0697









# **DISTRICT 3**

#### LA SALLE-PERU AND VICINITY

Region 2 Engineer, Masood Ahmad 700 East Norris Drive Ottawa, Illinois 61350-0697



# REGION 3 DISTRICT 4

#### District 4

		District 4				
Route/ City	County	Location	Type Of Funds	Estimated Cost (Dollars)	Type of Work / TAMP	Project Nbr
		STATE CONSTRUCTION		TS		

Interstates

I 74 GALESBURG	KNOX	OVER E MAIN ST IN GALESBURG (Bridges: 048-0009, 048-0010)	NHPP, S	1,350,000	BRIDGE DECK OVERLAY BRIDGE JOINT REPLACE/REPAIR BRIDGE REPAIR PRESERVATION - BRIDGES	4-04820-0100
I 74 MORTON	TAZEWELL	0.8 MI E OF MORTON AVE TO WOODFORD CO LINE	NHPP, S	21,000,000	STANDARD OVERLAY RESURFACING (INT-4TH) 6.46 Miles	4-09019-0600
					<b>REHABILITATION - PAVEMENTS</b>	]
l 155	TAZEWELL	AT TOWNLINE RD (Bridges: 090-0136)	NHPP, S	400,000	BRIDGE JOINT REPLACE/REPAIR BRIDGE DECK REPAIRS BRIDGE REPAIR PRESERVATION - BRIDGES	4-09017-4700
					PRESERVATION - BRIDGES	
I 474 PEORIA	PEORIA	AT INTCHG I-74/474 & ILL 6 (Bridges: 072-0106, 072-0107, 072-0108, 072-0109, 072-0110, 072-0111)	NHPP, S	4,010,000	BRIDGE DECK OVERLAY BRIDGE JOINT REPLACE/REPAIR BRIDGE REPAIR	4-01481-0360
					MAINTENANCE - BRIDGES	
I 474 US 24 BELLEVUE PEORIA BARTONVILLE	PEORIA	I-74 TO ILLINOIS RIVER	NHPP, S	22,857,000	DESIGNED OVERLAY RESURFACING (INT-2ND) RAMP REPAIR 14.24 Miles	4-01481-0350
					<b>REHABILITATION - PAVEMENTS</b>	]
I 474 BELLEVUE	PEORIA	I-74 TO ILLINOIS RIVER (VARIOUS STRUCTURES) (Bridges: 072-0112, 072-0113, 072-0116, 072-0117, 072-0118, 072-0121, 072-0122, 072-0124, 072-0125, 072-0119, 072-0120, 072-0123)	NHPP, S	1,155,000	BRIDGE REPAIR BRIDGE DECK REPAIRS BRIDGE JOINT REPLACE/REPAIR BRIDGE DECK OVERLAY PIER REPAIR MAINTENANCE - BRIDGES	4-07217-0150

District 4

Route/ City	County	Location	Type Of Funds	Estimated Cost (Dollars)	Type of Work / TAMP	Project Nbr
U.S. Routes						
US 34 ILL 9 BLANDINSVILLE	HENDERSON MCDONOUGH	US 34: PD CREEK TO W END OF BIGGSVILLE BYP; ILL 9: HANCOCK CO LINE TO W OF US 67	STP, NHPP, S	900,000	CRACK & JOINT SEALING	4-02024-2104
DEANDINGVILLE					PRESERVATION - PAVEMENTS	]
US 67 ILL 110 US 34	WARREN	N OF JCT US 34 (W) TO N OF 90TH AVE N OF ROSEVILLE	HIP	15,800,000	DESIGNED OVERLAY 9.25 Miles	4-40721-0000
03 34					REHABILITATION - PAVEMENTS	;
US 67 ILL 110	WARREN	AT S HENDERSON CREEK & PICAYUNE CREEK (Bridges: 094-0045, 094-0046, 094-0035, 094-0042)	NHPP, S	1,297,000	BRIDGE DECK OVERLAY BRIDGE APPROACH ROADWAY	4-09421-0100
		094-0042)			PRESERVATION - BRIDGES	
US 67 ILL 110	MCDONOUGH	ILL 9 TO N OF ILL 336	NHPP, S	1,150,000	CAPE SEAL 2.95 Miles	4-02024-2106
					PRESERVATION - PAVEMENTS	
Illinois Routes						
ILL 8	KNOX	HICKORY CREEK 0.7 MI E OF ILL 97 (Bridges: 048-0017)	STP, S	1,000,000	BRIDGE REPLACEMENT	4-00145-0200
					RECONSTRUCTION - BRIDGES	]
ILL 8	PEORIA	AT NIXON RUN CREEK (Bridges: 072-0164)	STP, S	500,000	BRIDGE DECK OVERLAY BRIDGE JOINT REPLACE/REPAIR PRESERVATION - BRIDGES	4-07220-0100
ILL 8	PEORIA	AT WARSAW RUN & AT KICKAPOO CREEK	STP, S	400,000	BRIDGE DECK OVERLAY	4-07220-0300
		TRIB (Bridges: 072-0165, 072-0166)	- , -	,		
					PRESERVATION - BRIDGES	
ILL 8	PEORIA	OVER BNSF RR AT EDWARDS (Bridges: 072-0049)	STP, S	13,200,000	RECONSTRUCTION BRIDGE REPLACEMENT 0.01 Miles	4-09300-0100
					RECONSTRUCTION - PAVEMEN	ITS
ILL 8 ILL 116 CEDAR ST EXT EAST PEORIA	TAZEWELL	OVER TAZEWELL & PEORIA RR (TZPR) & ILL 29 IN EAST PEORIA (Bridges: 090-0034, 090-0035)	S	500,000	RR FLAGGER	4-00052-0001
						1

Page 4 - 2

**RECONSTRUCTION - BRIDGES** 

District 4

<b></b>	1	1	-	Estimate -		i
Route/ City	County	Location	Type Of Funds	Estimated Cost (Dollars)	Type of Work / TAMP	Project Nbr
ILL 8 ILL 116 CEDAR ST EXT EAST PEORIA	TAZEWELL	OVER TAZEWELL & PEORIA RR (TZPR) & ILL 29 IN EAST PEORIA (Bridges: 090-0034, 090-0035)	S	500,000	UTILITY ADJUSTMENT	4-00052-0006
					<b>RECONSTRUCTION - BRIDGES</b>	]
ILL 9 US 24 ILL 29 BARTONVILLE CREVE COEUR MARQUETTE HEIGHTS	PEORIA TAZEWELL	US 24: BARTONVILLE TO S OF ILL 9; ILL 29: MARQUETTE HEIGHTS TO CREVE COEUR	NHPP, S	440,000	CRACK & JOINT SEALING	4-02024-2103
MARQUETTE REIGHTS					PRESERVATION - PAVEMENTS	1
ILL 9 TREMONT	TAZEWELL	CHESTNUT ST IN TREMONT TO PRAIRIE CREEK	STP, NHPP, S	1,800,000	STANDARD OVERLAY 1.26 Miles	4-00132-0150
					<b>REHABILITATION - PAVEMENTS</b>	
ILL 17 ALEDO	MERCER	E OF ILL 94 (N) IN ALEDO TO 220TH ST	STP, S	517,000	MICROSURFACING 1 PASS 3.36 Miles	4-02024-2107
					PRESERVATION - PAVEMENTS	
ILL 17 ILL 91	STARK	SPOON RIVER 0.6 MI W OF WYOMING (Bridges: 088-0002)	STP, S	5,300,000	BRIDGE REPLACEMENT BRIDGE APPROACH ROADWAY	
					RECONSTRUCTION - BRIDGES	
ILL 17 ILL 91	STARK	SPOON RIVER 0.6 MI W OF WYOMING (Bridges: 088-0002)	S	100,000	UTILITY ADJUSTMENT	4-09095-0011
					RECONSTRUCTION - BRIDGES	
ILL 17	MARSHALL	ILLINOIS RIVER BRIDGE AT LACON (Bridges: 062-0003)	STP, S	8,000,000	BRIDGE PAINTING BRIDGE JOINT REPLACE/REPAIR PIER REPAIR BRIDGE REPAIR NAVIGATION LIGHTNG REPAIRS PRESERVATION - BRIDGES	4-00143-0450
ILL 26 HENNEPIN	PUTNAM	S OF ILL 71 TO ILL 18	STP, S	1,700,000	CHIP SEAL-A2 FOG SEAL 10.86 Miles PRESERVATION - PAVEMENTS	4-02024-1920

District 4

Route/ City	County	Location	Type Of Funds	Estimated Cost (Dollars)	Type of Work / TAMP	Project Nbr
ILL 41	FULTON	0.3 MI N OF HATCH RD TO 0.2 MI N OF CAPP RD	STP, S	750,000	CULVERT EXTENSION CULVERT REPAIR SLOPE STABILIZATION	4-02919-0300
					MISCELLANEOUS IMPROVEME	NTS
ILL 41	FULTON	0.3 MI N OF HATCH RD TO 0.2 MI N OF CAPP RD	S	350,000	UTILITY ADJUSTMENT	4-02919-0350
					MISCELLANEOUS IMPROVEME	NTS
ILL 94	MERCER	CAMP CREEK 5 MI N OF ALEDO (Bridges: 066-0007)	STP, S	450,000	BRIDGE JOINT REPLACE/REPAIR BRIDGE PAINTING BRIDGE REPAIR PRESERVATION - BRIDGES	4-06617-0100
ILL 97	FULTON	CULVERT 1 MI N OF CUBA	STP, S	400,000	SLOPE STABILIZATION DRAINAGE MISCELLANEOUS IMPROVEME	4-02919-0500
ILL 116 MEDIA	HENDERSON WARREN	950 N RD NEAR MEDIA TO US 67	STP, S	1,500,000	CHIP SEAL-A2 FOG SEAL 9.84 Miles	4-02024-2108
					PRESERVATION - PAVEMENTS	]
ILL 116 FARMINGTON	PEORIA	ILL 78(N) IN FARMINGTON TO EDEN RD	NHPP, S	1,255,000	MICROSURFACING 1 PASS 8.06 Miles	4-02024-2109
					PRESERVATION - PAVEMENTS	]
ILL 116 HARMON HWY BELLEVUE	PEORIA	OVER BNSF RR, UP RR & KICKAPOO CREEK 0.1 MI E OF AIRPORT RD (Bridgog: 072.0027)	S	200,000	UTILITY ADJUSTMENT	4-08440-0140
DELECTOR		(Bridges: 072-0037)			RECONSTRUCTION - BRIDGES	1
ILL 116 ILL 117	WOODFORD	ILL 117(N) TO I-39	STP, S	922,000	CAPE SEAL 5.37 Miles	4-02024-2105
BENSON					PRESERVATION - PAVEMENTS	1
ILL 135 ILL 94	WARREN	HENDERSON CREEK 2 MI N OF LITTLE YORK (Bridges: 094-0016)	STP, S	517,000	BRIDGE JOINT REPLACE/REPAIR BRIDGE REPAIR PRESERVATION - BRIDGES	4-09417-0300

**District 4** 

Route/ City	County	Location	Type Of Funds	Estimated Cost (Dollars)	Type of Work / TAMP	Project Nbr
Other Roads & Stree	<u>ets</u>					
VARIOUS	DISTRICT-WIDE	BRIDGE DECK SEALING	STP, S	350,000	BRIDGE DECK SEALING PRESERVATION - BRIDGES	4-00201-0011
VARIOUS	DISTRICT-WIDE	ADA IMPROVEMENTS	STP, S	200,000	ADA IMPROVEMENTS MISCELLANEOUS IMPROVEME	4-00004-2200
VARIOUS	DISTRICT-WIDE	DISTRICT MISCELLANEOUS	S	500,000	MISCELLANEOUS PROJECTS MISCELLANEOUS IMPROVEME	<b>4-00001-2200</b> NTS
VARIOUS	DISTRICT-WIDE	PATCHING	S	2,000,000	PATCHING MISCELLANEOUS IMPROVEME	<b>4-00001-2210</b> NTS
VARIOUS	DISTRICT-WIDE	UTILITY ADJUSTMENTS	S	200,000	UTILITY ADJUSTMENT MISCELLANEOUS IMPROVEME	<b>4-00009-2200</b> NTS
VARIOUS	DISTRICT-WIDE	HIGHWAY SAFETY IMPROVEMENT PROGRAM PROJECTS	HSIP, S	3,235,000	SAFETY IMPROVEMENTS	4-40610-2022
		STATE ENGINEERING	PROJEC	ſS		
Interstates						
l 155	TAZEWELL	AT MACKINAW RIVER (Bridges: 090-0092, 090-0100)	NHPP, S	910,000	P.E. (PHASE I) P.E. (PHASE II) REHABILITATION - BRIDGES	4-09017-1920
474	PEORIA	KICKAPOO CREEK & BN RR E OF I-74 INTCHG (Bridges: 072-0114, 072-0115)	NHPP, S	800,000	P.E. (PHASE I) P.E. (PHASE II) REHABILITATION - BRIDGES	4-00181-0020
U.S. Routes						
US 150 GALESBURG	KNOX	MAIN ST: ALLENS AVE TO GRAND AVE & GRAND AVE: MAIN ST TO CH 32	STP, S	1,200,000	P.E. (PHASE I)	4-04819-0015

RECONSTRUCTION - PAVEMENTS

District 4

Route/ City	County	Location	Type Of Funds	Estimated Cost (Dollars)	Type of Work / TAMP	Project Nbr
US 150 WAR MEMORIAL DR (EASTBOUND) PEORIA	PEORIA TAZEWELL	ILLINOIS RIVER (Bridges: 090-0070)	NHPP, S	3,000,000	CONSTRUCTION ENGINEERING	4-00174-0021
					RECONSTRUCTION - BRIDGES	
US 150 (WESTBOUND) PEORIA	PEORIA	OVER ILL 29 (Bridges: 072-0168)	NHPP, S	275,000	P.E. (PHASE II)	4-00174-0521
					REHABILITATION - BRIDGES	
US 150 (WESTBOUND) PEORIA	TAZEWELL PEORIA	ILLINOIS RIVER (Bridges: 090-0115)	NHPP, S	825,000	P.E. (PHASE II)	4-00174-0520
0					PRESERVATION - BRIDGES	
Illinois Routes						
ILL 8 PEORIA	PEORIA	FARMINGTON RD TO ILL 116 / LINCOLN AVE (EB)	STP, S	600,000	P.E. (PHASE I) P.E. (PHASE II)	4-08150-0210
					RECONSTRUCTION - PAVEMEN	ITS
ILL 8 ILL 116 CEDAR ST EXT EAST PEORIA	TAZEWELL	OVER TAZEWELL & PEORIA RR (TZPR) & ILL 29 IN EAST PEORIA (Bridges: 090-0034, 090-0035)	NHPP, S	1,700,000	P.E. (PHASE II)	4-00052-0016
					RECONSTRUCTION - BRIDGES	
ILL 8 ILL 116 CEDAR ST EXT EAST PEORIA	TAZEWELL	OVER TAZEWELL & PEORIA RR (TZPR) & ILL 29 IN EAST PEORIA (Bridges: 090-0034, 090-0035)	NHPP, S	800,000	CONSTRUCTION ENGINEERING	4-00052-0005
					RECONSTRUCTION - BRIDGES	•
ILL 29 N GALENA RD PEORIA	PEORIA	N OF GARDNER LN TO MCCLUGAGE BRIDGE IN PEORIA	NHPP, S	1,500,000	P.E. (PHASE I) P.E. (PHASE II)	4-80170-0211
PEORIA HEIGHTS					RECONSTRUCTION - PAVEMEN	ITS
ILL 116 HARMON HWY BELLEVUE	PEORIA	OVER BNSF RR, UP RR & KICKAPOO CREEK 0.1 MI E OF AIRPORT RD (Bridges: 072-0037)	NHPP, S	400,000	CONSTRUCTION ENGINEERING	4-08440-0130
		,			RECONSTRUCTION - BRIDGES	ì

**District 4** 

Route/ City	County	Location	Type Of Funds	Estimated Cost (Dollars)	Type of Work / TAMP	Project Nbr
Other Roads & Stree	<u>ets</u>					
ADAMS ST PEORIA	PEORIA	OVER BNSF RR & UP RR AT WCL OF PEORIA (Bridges: 072-0012, 072-0133)	NHPP, S	1,000,000	P.E. (PHASE II)	4-00080-0020
					RECONSTRUCTION - BRIDGES	
VARIOUS	DISTRICT-WIDE	ON-CALL CONSTRUCTION INSPECTION	S	1,000,000	CONSTRUCTION ENGINEERING	4-00003-1301
					MISCELLANEOUS IMPROVEME	INTS
VARIOUS	DISTRICT-WIDE	ON-CALL CONSTRUCTION INSPECTION	S	200,000	CONSTRUCTION ENGINEERING	4-00003-1320
					MISCELLANEOUS IMPROVEME	NTS
VARIOUS	DISTRICT-WIDE	MISCELLANEOUS SURVEY ENGINEERING	S	500,000	P.E. SURVEYS (PHASE I) P.E. SURVEYS (PHASE II) P.E. SURVEYS (ROW)	4-00003-1321
					MISCELLANEOUS IMPROVEME	INTS
VARIOUS	DISTRICT-WIDE	ON-CALL ENGINEERING	S	1,000,000	P.E. (PHASE I) P.E. (PHASE II) P.E. SOILS (PHASE I)	4-00086-0201
					MISCELLANEOUS IMPROVEME	NTS
VARIOUS	DISTRICT-WIDE	ON-CALL ENGINEERING FOR MAINTENANCE SERVICES	S	1,800,000	P.E. (PHASE I) P.E. (PHASE II) CONSTRUCTION ENGINEERING	4-00086-0221
					MISCELLANEOUS IMPROVEME	INTS
VARIOUS	DISTRICT-WIDE	ON-CALL ENGINEERING	S	1,000,000	P.E. (PHASE I) P.E. (PHASE II) P.E. SOILS (PHASE I)	4-00086-0225
					MISCELLANEOUS IMPROVEME	NTS
VARIOUS	DISTRICT-WIDE	MISCELLANEOUS SURVEY ENGINEERING	S	500,000	P.E. SURVEYS (PHASE I) P.E. SURVEYS (PHASE II) P.E. SURVEYS (ROW) MISCELLANEOUS IMPROVEME	<b>4-00003-1322</b>

#### District 4

STATE LAND ACQUISITIC BANNER TO E OF ROMINE RD (Bridges: 029-0002, 029-8502, 029-8503, 029-8504)	ON PROJE		LAND ACQUISITION	4 04540 0404	
(Bridges: 029-0002, 029-8502, 029-8503, 029-8504)	S	700,000	LAND ACQUISITION	4-04510-0101	
(Bridges: 029-0002, 029-8502, 029-8503, 029-8504)	S	700,000	LAND ACQUISITION	4 04540 0404	
				4-04510-0101	
			INITIAL CONSTRUCTION - PAVEMENTS		
N OF WESLEY RD TO S OF CAMP ST	S	500,000	LAND ACQUISITION	4-09710-0471	
			RECONSTRUCTION - PAVEME	NTS	
ILL 135 / ALEXIS RD TO US 34 AT MONMOUTH	S	545,000	LAND ACQUISITION	<b>4-40720-025</b> 1	
MISCELLANEOUS LAND ACQUISITION	S	200,000	LAND ACQUISITION	4-00001-2022	
				ILL 135 / ALEXIS RD TO US 34 AT MONMOUTH S 545,000 LAND ACQUISITION REHABILITATION - PAVEMENT	

Page 4 - 8

MISCELLANEOUS IMPROVEMENTS

#### District 4

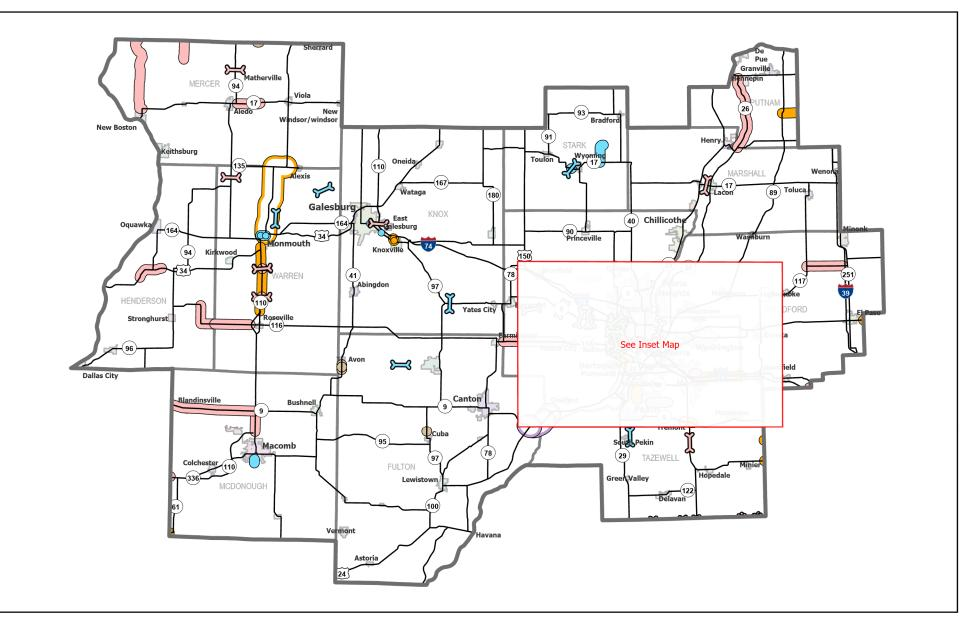
Route/ City	County	Location	Type Of Funds	Estimated Cost (Dollars)	Type of Work / TAMP	Project Nbr
		LOCAL CONSTRUCTION	N PROJE	стѕ		
BROADWAY RD	TAZEWELL	VETERANS DR TO SPRINGFIELD RD (Sec. # 13-00089-02-SD)	STP, L	5,434,000	DRAINAGE SHOULDER REPAIR MISCELLANEOUS IMPROVEME	4-10533-0000
CH 1 S CASTLETON RD	STARK	CASTLETON RD TO ILL 17 (Sec. # 13-00168-00-RS)	STP, S, L	280,000	RECONSTRUCTION 2.86 Miles	4-10524-0000
					RECONSTRUCTION - PAVEMEN	ITS
CH 2	FULTON	AT COAL CREEK (Bridges: 029-3011) (Sec. # 20-00130-14-BR)	STP, S, L	1,250,000	BRIDGE REPLACEMENT	4-10673-0000
		(0001			<b>RECONSTRUCTION - BRIDGES</b>	]
CH 4 155TH ST	WARREN	AT HENDERSON CREEK 4.5 MI SE OF ALEXIS (Bridges: 094-3009) (Sec. # 17-00137-00-BR)	STP, L	1,771,000	BRIDGE REPLACEMENT	4-10618-0000
					<b>RECONSTRUCTION - BRIDGES</b>	1
CH 7 225TH AVE	WARREN	AT CEDAR CREEK 3.4 MI NE OF MONMOUTH (Bridges: 094-3014) (Sec. # 17-00138-00-BR)	STP, L	530,000	BRIDGE REPLACEMENT	4-10626-0000
					<b>RECONSTRUCTION - BRIDGES</b>	]
CH 7 225TH AVE	WARREN	AT CEDAR CREEK 3.4 MI NE OF MONMOUTH (Bridges: 094-3014) (Sec. # 17-00138-00-BR)	HIP	120,000	BRIDGE REPLACEMENT	4-10626-0010
		(,			<b>RECONSTRUCTION - BRIDGES</b>	]
CH 9 JOY RD	MERCER	ROCK ISLAND CO LINE TO 0.4 MI S OF 155TH AVE (Sec. # 19-00117-03-PV)	STP, S, L	800,000	COLD IN-PLACE RECYCLING	4-10667-0000
		(000. # 10 00111 001 0)			PRESERVATION - PAVEMENTS	1
CH 11 MCNABB BLKTP RD	PUTNAM	ILL 89 TO LA SALLE CO LINE (Sec. # 20-00031-00-RS)	STP, S, L	588,000	STANDARD OVERLAY 2.27 Miles	4-10684-0000
					REHABILITATION - PAVEMENTS	5
CH 11 MCNABB BLKTP RD	PUTNAM	ILL 89 TO LA SALLE CO LINE (Sec. # 20-00031-00-RS)	HIP	55,000	STANDARD OVERLAY 2.27 Miles	4-10684-0010
					REHABILITATION - PAVEMENTS	;

District 4

		District 4				
Route/ City	County	Location	Type Of Funds	Estimated Cost (Dollars)	Type of Work / TAMP	Project Nbr
CH 14 45TH ST NEW BOSTON BLKTP	MERCER	ROCK ISLAND CO LINE TO ILL 17 (Sec. # 22-00000-00-PP)	STP	200,000	CHIP SEAL-A2 10.98 Miles	4-10676-0000
					PRESERVATION - PAVEMENTS	]
CH 23R DOGTOWN LN	PEORIA	AT W FORK KICKAPOO CREEK SE OF ELMWOOD (Bridges: 072-3105) (Sec. # 17-00132-00-BR)	STP, L	1,700,000	BRIDGE REPLACEMENT	4-10652-0000
					RECONSTRUCTION - BRIDGES	
E COURTLAND ST MORTON	TAZEWELL	WALTON AVE TO N MAIN ST (Sec. # 19-00128-00-PV)	STP, L	2,650,000	ADDITIONAL LANES 0.49 Miles	4-10662-0000
					INITIAL CONSTRUCTION - PAVE	MENTS
FURROW RD	TAZEWELL	AT LOST CREEK 0.5 MI E OF SOUTH PEKIN (Bridges: 090-3101) (Sec. # 16-02126-00-BR)	STP, L	1,000,000	BRIDGE REPLACEMENT	4-10590-0000
		(,			<b>RECONSTRUCTION - BRIDGES</b>	]
HENDERSON RD KNOXVILLE	KNOX	S COUNTY FAIRGROUNDS TO POPLAR ST (Sec. # 20-00028-00-RS)	STP, L	320,000	STANDARD OVERLAY 0.30 Miles	4-10675-0000
					REHABILITATION - PAVEMENTS	;
HENDERSON RD KNOXVILLE	KNOX	S COUNTY FAIRGROUNDS TO POPLAR ST (Sec. # 20-00028-00-RS)	HIP	10,000	STANDARD OVERLAY 0.30 Miles	4-10675-0010
					REHABILITATION - PAVEMENTS	;
PARKWAY DR PEKIN	TAZEWELL	NCL OF PEKIN TO WILLOW ST (Sec. # 19-00194-00-RS)	STP, L	1,230,000	STANDARD OVERLAY 1.55 Miles	4-10663-0000
					REHABILITATION - PAVEMENTS	
S JOHNSON ST MACOMB	MCDONOUGH	GRANT ST TO HARMONY LN (Sec. # 19-00155-00-PV)	STP, L	3,100,000	RECONSTRUCTION 0.54 Miles	4-10646-0000
					RECONSTRUCTION - PAVEMEN	ITS
VARIOUS	MCDONOUGH	VARIOUS LOCATIONS IN MCDONOUGH CO (Sec. # 22-00000-00-PP)	STP	600,000	CHIP SEAL-A1 CHIP SEAL-A2 5.00 Miles	4-10622-0000
					PRESERVATION - PAVEMENTS	]
W HARLEM AVE MONMOUTH	WARREN	US 34 TO N MAIN ST (Sec. # 17-00081-01-RP)	STP, L	2,600,000	RECONSTRUCTION SIDEWALKS DRAINAGE 0.77 Miles	4-10625-0000
					RECONSTRUCTION - PAVEMEN	ITS

#### District 4

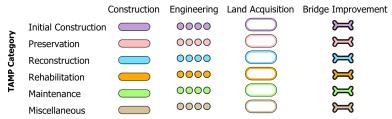
Route/ City	County	Location	Type Of Funds	Estimated Cost (Dollars)	Type of Work / TAMP	Project Nbr
		LOCAL ENGINEERING	PROJEC <sup>-</sup>	TS		
CH 2	FULTON	AT COAL CREEK (Bridges: 029-3011) (Sec. # 20-00130-14-BR)	STP	100,000	CONSTRUCTION ENGINEERING	4-10673-0003
					RECONSTRUCTION - BRIDGES	
CH 2	FULTON	AT OTTER CREEK 4 MI N OF ASTORIA (Bridges: 029-3016) (Sec. # 20-00130-15-BR)	STP	100,000	P.E. (PHASE I)	4-10674-0001
					<b>RECONSTRUCTION - BRIDGES</b>	
CH 4 155TH ST	WARREN	AT HENDERSON CREEK 4.5 MI SE OF ALEXIS (Bridges: 094-3009) (Sec. # 17-00137-00-BR)	STP	145,000	CONSTRUCTION ENGINEERING	4-10618-0003
					<b>RECONSTRUCTION - BRIDGES</b>	]
CH 23R PULSIFER RD	PEORIA	AT TIBER CREEK (Bridges: 072-3132) (Sec. # 20-00155-00-BR)	STP	90,000	P.E. (PHASE I) P.E. (PHASE II)	4-10677-0001
					REHABILITATION - BRIDGES	
FURROW RD	TAZEWELL	AT LOST CREEK 0.5 MI E OF SOUTH PEKIN (Bridges: 090-3101) (Sec. # 16-02126-00-BR)	STP	48,000	CONSTRUCTION ENGINEERING	4-10590-0003
					RECONSTRUCTION - BRIDGES	
HENDERSON RD KNOXVILLE	KNOX	S COUNTY FAIRGROUNDS TO POPLAR ST (Sec. # 20-00028-00-RS)	STP	24,000	CONSTRUCTION ENGINEERING	4-10675-0003
					REHABILITATION - PAVEMENTS	6
W HARLEM AVE MONMOUTH	WARREN	US 34 TO N MAIN ST (Sec. # 17-00081-01-RP)	STP	288,000	CONSTRUCTION ENGINEERING	4-10625-0003
					RECONSTRUCTION - PAVEMEN	ITS

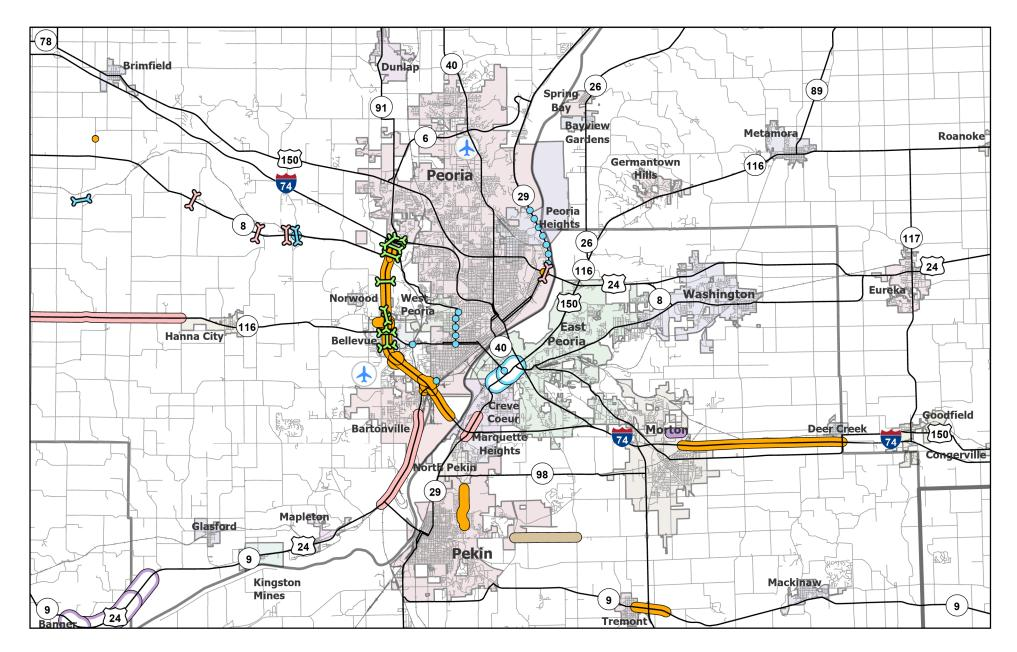






Region 3 Engineer, Kensil Garnett 401 Main Street Peoria, Illinois 61602-1111







# REGION 3 DISTRICT 5

# **District 5**

Route/ City	County	Location	Type Of Funds	Estimated Cost (Dollars)	Type of Work / TAMP	Project Nbr
		STATE CONSTRUCTION		TS		
Interstates						
I 55 CHENOA	MCLEAN	N OF LEXINGTON TO LIVINGSTON CO LINE (Bridges: 057-0152, 057-0153, 057-0173, 057-0174, 057-0178, 057-0179, 057-0182, 057-0183)	NHPP, S	5,600,000	BRIDGE DECK OVERLAY	5-53276-0000
					PRESERVATION - BRIDGES	
57	CHAMPAIGN	UNDER CH 17 1.8 MI E OF SADORUS (Bridges: 010-0124)	NHPP, S	2,500,000	BRIDGE SUPERSTRUCTURE	5-53780-0000
					REHABILITATION - BRIDGES	
I 57 I 74 CHAMPAIGN	CHAMPAIGN	AT I-74 INTCHG (Bridges: 010-0018, 010-0019)	NHPP, HIP, S	91,000,000	INTERCHANGE RECONSTRUCTION BRIDGE REPLACEMENT	5-52954-3000
					RECONSTRUCTION - PAVEMEN	TS
I 57 THOMASBORO RANTOUL	CHAMPAIGN	2 MI S OF THOMASBORO TO US 136 AT RANTOUL	HIP	12,220,000	DESIGNED OVERLAY RESURFACING (INT-3RD) 6.91 Miles	5-53087-0000
					<b>REHABILITATION - PAVEMENTS</b>	
I 57 LUDLOW RANTOUL	CHAMPAIGN	US 136 AT RANTOUL TO FORD CO LINE	NHPP, S	8,140,000	SMART OVERLAY 7.09 Miles	5-53394-0000
					PRESERVATION - PAVEMENTS	]
I 74 URBANA	CHAMPAIGN	SALINE BRANCH 1 MI E OF US 45; OVER I-74 E OF URBANA (Bridges: 010-0025, 010-0026, 010-0033)	NHPP, S	2,945,000	BRIDGE DECK OVERLAY BRIDGE REPAIR	5-53355-0000
					PRESERVATION - BRIDGES	
74	CHAMPAIGN	AT SALINE DITCH & AT SALT FORK RIVER W OF ST JOSEPH (Bridges: 010-0027, 010-0028, 010-0029, 010-0030)	NHPP, S	3,000,000	BRIDGE DECK OVERLAY BRIDGE REPAIR	5-53361-0000
		010 0000			PRESERVATION - BRIDGES	
I 74 TILTON	VERMILION	0.3 MI W OF US 150 TO N&S RR & 0.2 MI E OF US 150 TO VERMILION RIVER IN DANVILLE	NHPP, S	17,650,000	DESIGNED OVERLAY RESURFACING (INT-3RD) 4.66 Miles	5-53077-0000
					<b>REHABILITATION - PAVEMENTS</b>	

Page 5-1

District 5

		District 0				
Route/ City	County	Location	Type Of Funds	Estimated Cost (Dollars)	Type of Work / TAMP	Project Nbr
74 TILTON	VERMILION	N&S RR TO 0.2 MI E OF US 150	NHPP, S	9,600,000	RECONSTRUCTION 1.22 Miles	5-53077-2000
					RECONSTRUCTION - PAVEMEN	ITS
I 74 TILTON	VERMILION	US 150 W OF DANVILLE TO VERMILION RIVER IN DANVILLE (VARIOUS STRUCTURES) (Bridges: 092-0008, 092-0009, 092-0010, 092-0011, 092-0012, 092-0013, 092-0014, 092-0038, 092-0150)	NHPP, S	10,100,000	BRIDGE DECK OVERLAY BRIDGE DECK REPAIRS	5-53077-1000
					PRESERVATION - BRIDGES	
U.S. Routes						
JS 24 GRIDLEY	MCLEAN	WOODFORD CO LINE TO MCLEAN ST IN GRIDLEY	NHPP, S	2,507,000	STANDARD OVERLAY 5.32 Miles	5-52996-1000
					REHABILITATION - PAVEMENTS	5
JS 51 BUS NORMAL	MCLEAN	DITCH 0.1 MI N OF RAAB RD IN NORMAL (Bridges: 057-8194)	S	50,000	UTILITY ADJUSTMENT	5-52947-0200
					MISCELLANEOUS IMPROVEMENTS	
US 136 HEYWORTH MC LEAN	MCLEAN	S MAIN ST IN MCLEAN TO US 51 IN HEYWORTH	NHPP, S	4,176,000	STANDARD OVERLAY 9.44 Miles	5-53003-0000
					REHABILITATION - PAVEMENTS	5
JS 150 CARLOCK BLOOMINGTON NORMAL	MCLEAN	WOODFORD CO LINE TO ILL 9 W OF BLOOMINGTON	STP, NHPP, S	2,180,000	CAPE SEAL 9.98 Miles	5-53293-0000
					PRESERVATION - PAVEMENTS	7
US 150	PIATT	1.7 & 2.6 MI E OF DEWITT CO LINE (Bridges: 074-8052, 074-8053, 074-8054)	STP, S	750,000	CULVERT REPLACEMENT	5-53927-0000
					MISCELLANEOUS IMPROVEME	NTS
JS 150 LL 49 OGDEN	CHAMPAIGN	UP RR E OF ST JOSEPH TO VERMILION CO LINE	STP, S	1,250,000	SMART OVERLAY ADA IMPROVEMENTS 4.11 Miles	5-53161-0000
					PRESERVATION - PAVEMENTS	
JS 150 LL 49	CHAMPAIGN	US 150: CR 2650 E TO MARKET ST; ILL 49: US 150 TO PRAIRIE AVE IN OGDEN	S	250,000	UTILITY ADJUSTMENT	5-53161-0200
OGDEN					MISCELLANEOUS IMPROVEMENTS	

Page 5-2

District 5

Route/ City	County	Location	Type Of Funds	Estimated Cost (Dollars)	Type of Work / TAMP	Project Nbr
US 150 ILL 49 OGDEN	CHAMPAIGN	US 150: CR 2650 E TO MARKET ST; ILL 49: US 150 TO PRAIRIE AVE IN OGDEN	STP, S	1,020,000	DRAINAGE	5-53172-0000
OBEN					MISCELLANEOUS IMPROVEME	NTS
Illinois Routes						
ILL 10 DE LAND	PIATT DEWITT	ILL 48 AT WELDON TO I-72 (Bridges: 074-8302, 074-8025)	STP, S	7,000,000	DESIGNED OVERLAY CULVERT REPLACEMENT 13.89 Miles	5-53028-0000
					REHABILITATION - PAVEMENTS	;
ILL 49 US 136	VERMILION	US 136 (W) TO US 150 W OF FITHIAN	STP, S	7,200,000	STANDARD OVERLAY 14.42 Miles	5-53155-0000
					REHABILITATION - PAVEMENTS	;
ILL 49	VERMILION	DRAINAGE DITCH 0.5 MI N OF US 136 (E) (Bridges: 092-0060)	STP, S	1,100,000	BRIDGE REPLACEMENT	5-52949-0000
					<b>RECONSTRUCTION - BRIDGES</b>	]
ILL 122 STANFORD	MCLEAN	TAZEWELL CO LINE TO ILL 9	STP, S	3,405,000	STANDARD OVERLAY 7.69 Miles	5-53935-0000
					REHABILITATION - PAVEMENTS	
ILL 130 PHILO	CHAMPAIGN DOUGLAS	MADISON ST IN PHILO TO NCL OF VILLA GROVE	STP, S	3,262,000	SMART OVERLAY 9.19 Miles	5-53269-0000
					PRESERVATION - PAVEMENTS	
ILL 133 ARCOLA	DOUGLAS	ECL OF ARTHUR TO US 45 AT ARCOLA	STP, S	3,300,000	SMART OVERLAY 8.28 Miles	5-53031-0000
					PRESERVATION - PAVEMENTS	
Other Roads & Stre	<u>eets</u>					
OLD ILL 47 CISCO	PIATT	ILL 32 TO 600E W OF MONTICELLO	STP, S	2,908,000	DESIGNED OVERLAY 5.13 Miles	5-52982-0000
					REHABILITATION - PAVEMENTS	
OLD ROUTE 66 NORMAL	MCLEAN	S OF VETERANS PKWY TO 1.7 MI SW OF TOWANDA	STP, S	930,000	DESIGNED OVERLAY 1.62 Miles	5-53299-0000
					REHABILITATION - PAVEMENTS	

District 5

Route/ City	County	Location	Type Of Funds	Estimated Cost (Dollars)	Type of Work / TAMP	Project Nbr
OLD US 51	MCLEAN	KICKAPOO CREEK 1 MI N OF US 136 (Bridges: 057-0056)	S	50,000	UTILITY ADJUSTMENT	5-52830-0200
					REHABILITATION - BRIDGES	
SIDNEY-LONGVIEW RD SIDNEY	CHAMPAIGN	MAIN ST IN SIDNEY TO BLOCK RD	STP, S	1,411,000	STANDARD OVERLAY 4.11 Miles	5-95850-0100
					<b>REHABILITATION - PAVEMENTS</b>	;
ST JOSEPH RD 2200 E ST. JOSEPH	CHAMPAIGN	ROYAL RD TO E GRAND AVE IN ST JOSEPH	STP, S	1,775,000	DESIGNED OVERLAY 4.90 Miles	5-53071-0000
					<b>REHABILITATION - PAVEMENTS</b>	
VARIOUS	DISTRICT-WIDE	PAVEMENT PRESERVATION	STP, S	285,000	MISCELLANEOUS CRACK & JOINT SEALING	5-53348-0000
					PRESERVATION - PAVEMENTS	
VARIOUS	MCLEAN	STRUCTURE PRESERVATION	STP, S	300,000	BRIDGE DECK SEALING	5-53254-0000
					PRESERVATION - BRIDGES	
VARIOUS	DISTRICT-WIDE	HIGHWAY SAFETY IMPROVEMENT PROGRAM PROJECTS	HSIP, S	2,842,000	SAFETY IMPROVEMENTS	5-91986-2000
					MISCELLANEOUS IMPROVEME	NTS
WILBUR AVE CHAMPAIGN	CHAMPAIGN	MARKET ST TO 0.4 MI E IN CHAMPAIGN	S	990,000	JURISDICTIONAL TRANSFER	5-07430-0000
					MISCELLANEOUS IMPROVEME	NTS

#### STATE ENGINEERING PROJECTS

<u>lı</u>	<u>nterstates</u>						
I	55 MC LEAN	MCLEAN	LOGAN CO LINE TO 1.8 MI S OF SHIRLEY	NHPP, S	500,000	P.E. (PHASE I) P.E. (PHASE II) REHABILITATION - PAVEMENTS	5-53315-0100
I	55 CHENOA	MCLEAN	N OF LEXINGTON TO LIVINGSTON CO LINE (Bridges: 057-0178, 057-0179)	S	20,000	RR ENGINEERING	5-53276-0100
						PRESERVATION - BRIDGES	
I	72 CHAMPAIGN	CHAMPAIGN	OVER I-57 W OF CHAMPAIGN (Bridges: 010-0034, 010-0035)	NHPP, S	700,000	P.E. (PHASE I) P.E. (PHASE II) REHABILITATION - BRIDGES	5-50440-0001

District 5

Route/ City	County	Location	Type Of Funds	Estimated Cost (Dollars)	Type of Work / TAMP	Project Nbr
U.S. Routes						
US 45 TUSCOLA PESOTUM	CHAMPAIGN DOUGLAS	I-57 AT PESOTUM TO US 36 AT TUSCOLA	STP, S	1,000,000	P.E. (PHASE I) P.E. (PHASE II)	5-53125-0500
					REHABILITATION - PAVEMENTS	
US 150 ILL 1 PARIS	EDGAR	MOSS RD TO 0.5 MI S OF GIBSON DR S OF PARIS	NHPP, S	2,000,000	P.E. (PHASE I) P.E. (PHASE II)	5-53894-0201
					REHABILITATION - PAVEMENTS	;
Illinois Routes						
ILL 54 DE WITT CLINTON	DEWITT	ILL 10 IN CLINTON TO ILL 48	STP, S	550,000	P.E. (PHASE I) P.E. (PHASE II)	5-53911-0100
					REHABILITATION - PAVEMENTS	
Other Roads & Stree	<u>ets</u>					
CATLIN / INDIANOLA RD	VERMILION	GEORGETOWN / INDIANOLA RD TO S OF CATLIN	STP, S	750,000	P.E. (PHASE I) P.E. (PHASE II)	5-05860-0100
					REHABILITATION - PAVEMENTS	
VARIOUS	DISTRICT-WIDE	ON-CALL ENGINEERING	S	1,000,000	P.E. (PHASE I) P.E. (PHASE II)	5-50790-1800
					MISCELLANEOUS IMPROVEME	NTS
		STATE LAND ACQUISITIC	N PROJE	CTS		
Interstates						
I 55 BUS VETERANS PKWY BLOOMINGTON NORMAL	MCLEAN	CLEARWATER AVE TO OLD ROUTE 66	S	200,000	LAND ACQUISITION	5-53043-0100

**REHABILITATION - PAVEMENTS** 

**District 5** 

Route/ City	County	Location	Type Of Funds	Estimated Cost (Dollars)	Type of Work / TAMP	Project Nbr
U.S. Routes						
US 45 US 150 SPRINGFIELD AVE WRIGHT ST CHAMPAIGN	CHAMPAIGN	PROSPECT AVE TO WRIGHT ST IN CHAMPAIGN	NHPP, S	569,000	LAND ACQUISITION	5-53027-0200
					REHABILITATION - PAVEMENTS	
US 51 BUS NORMAL BLOOMINGTON	MCLEAN	COLLEGE AVE IN NORMAL TO OLIVE ST IN BLOOMINGTON	S	250,000	LAND ACQUISITION	5-53174-0200
Decommentation					<b>REHABILITATION - PAVEMENTS</b>	
US 51 BUS CENTER ST WOODLAWN AVE GRANT AVE CLINTON	DEWITT	US 51 BYP (N) TO US 51 BYP (S) IN CLINTON	S	60,000	LAND ACQUISITION	5-53008-0200
OLINION					<b>REHABILITATION - PAVEMENTS</b>	
US 136 RANTOUL GIFFORD	CHAMPAIGN	MAPLEWOOD DR IN RANTOUL TO E OF MAIN ST IN GIFFORD	S	100,000	LAND ACQUISITION	5-52975-0100
					<b>REHABILITATION - PAVEMENTS</b>	
US 150 MORRISEY AVE BLOOMINGTON	MCLEAN	OAKLAND AVE TO VETERANS PKWY IN BLOOMINGTON	S	300,000	LAND ACQUISITION	5-36080-0103
					<b>REHABILITATION - PAVEMENTS</b>	
US 150 MAHOMET MANSFIELD	CHAMPAIGN PIATT	MANSFIELD TO MAHOMET	S	280,000	LAND ACQUISITION	5-53530-0100
					<b>REHABILITATION - PAVEMENTS</b>	
Illinois Routes						
ILL 32 CISCO CERRO GORDO	PIATT	ILL 48 TO CERRO GORDO	S	25,000	LAND ACQUISITION	5-53001-0200
					<b>REHABILITATION - PAVEMENTS</b>	

Page 5-6

REHABILITATION - PAVEMENTS

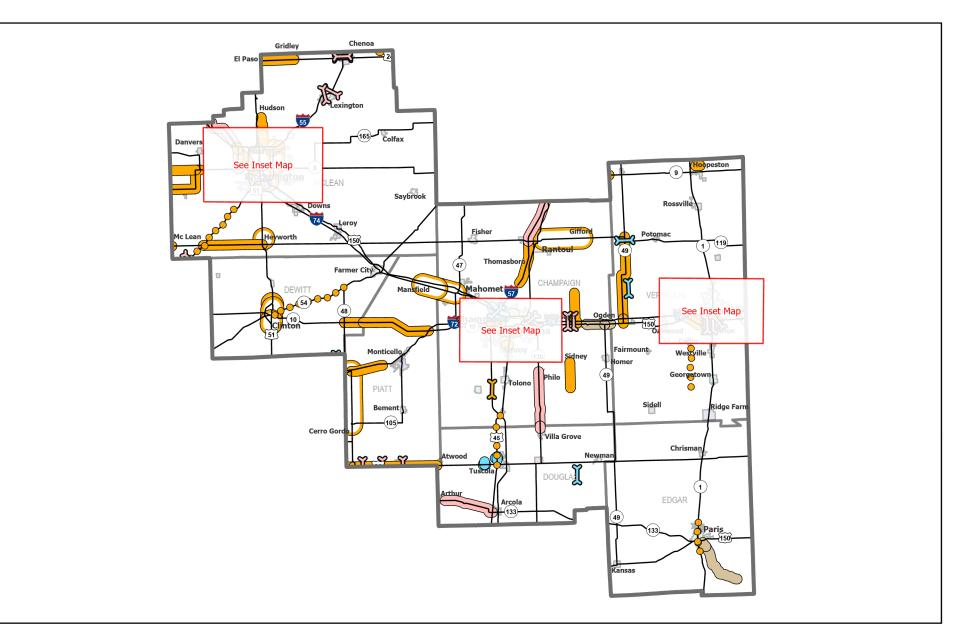
**District 5** 

Route/ City	County	Location	Type Of Funds	Estimated Cost (Dollars)	Type of Work / TAMP	Project Nbr
Other Roads & S	<u>Streets</u>					
OLD US 51	MCLEAN	KICKAPOO CREEK 1 MI N OF US 136 (Bridges: 057-0056)	S	50,000	LAND ACQUISITION	5-52830-010
					REHABILITATION - BRIDGES	
/ARIOUS	DISTRICT-WIDE	MISCELLANEOUS LAND ACQUISITION	S	1,750,000	LAND ACQUISITION	5-92060-240
					MISCELLANEOUS IMPROVEME	NTS
		LOCAL CONSTRUCTION	PROJEC	стѕ		
US 36 N 750 E RD	DOUGLAS	US 36: 0.3 MI W OF N 750 E RD TO 0.2 MI E OF N 750 E RD; N 750 E RD: CSX RR TO US 36 (Sec. # 13-00106-01-PV)	S	1,775,000	RECONSTRUCTION 0.93 Miles	5-10425-0000
					RECONSTRUCTION - PAVEMEN	ITS
US 45 E 1050 N RD N LINE ST	DOUGLAS	US 45: 0.3 MI N OF E 1050 N RD TO 0.3 MI S OF E 1050 N RD; E 1050 N RD / N LINE ST: 0.3 MI W OF US 45 TO CN RR (Sec. # 13-00106-03-PV)	S	3,270,000	RECONSTRUCTION 0.93 Miles	5-10423-0000
					RECONSTRUCTION - PAVEMEN	ITS
2250 N RD	VERMILION	AT UNNAMED STREAM 1 MI SE OF HOPE (Bridges: 092-3142) (Sec. # 18-15146-00-BR)	STP, L	360,000	BRIDGE REPLACEMENT	5-10478-0000
					RECONSTRUCTION - BRIDGES	
CH 4 LOWER TERRE HAUTE RD PARIS	EDGAR	0.3 MI S OF US 150 TO 0.1 MI E OF FERREL ST (Sec. # 18-00137-00-SP)	STP, S, L	1,925,000	SAFETY IMPROVEMENTS	5-10487-0000
PARIS					MISCELLANEOUS IMPROVEME	NTS
CH 24 E 1400 N RD	MCLEAN	TAZEWELL CO LINE TO ILL 122 (Sec. # 13-00160-02-RS)	STP, L	1,250,000	STANDARD OVERLAY 4.08 Miles	5-10393-0000
					REHABILITATION - PAVEMENTS	6
CH 37 BROADWAY ST LINDEN ST HUDSON	MCLEAN	FRANKLIN ST TO NORTHTOWN RD (Sec. # 19-00159-02-RS)	STP, L	1,711,000	STANDARD OVERLAY 4.30 Miles	5-10496-0000
HODSON					REHABILITATION - PAVEMENTS	3

Page 5-7

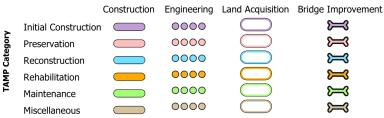
**District 5** 

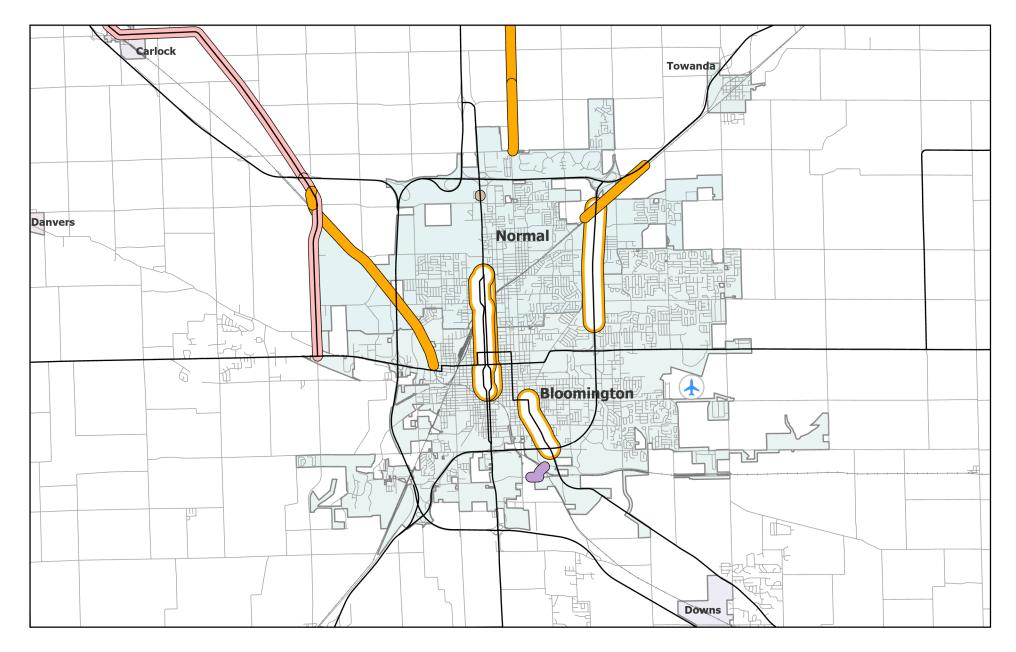
Route/ City	County	Location	Type Of Funds	Estimated Cost (Dollars)	Type of Work / TAMP	Project Nbr
CURTIS RD SAVOY	CHAMPAIGN	PROSPECT AVE TO US 45 (Sec. # 19-00374-04-WR)	STP, L	4,050,000	STANDARD OVERLAY WIDENING EXISTING PAVEMENT 0.45 Miles	5-10475-0000
					REHABILITATION - PAVEMENTS	
E 760 N RD	DOUGLAS	AT BRUSHY FORK 2.7 MI SE OF MURDOCK (Bridges: 021-4801) (Sec. # 07-08119-01-BR)	STP, L	757,000	BRIDGE REPLACEMENT	5-10484-0000
		(,			<b>RECONSTRUCTION - BRIDGES</b>	]
HAMILTON RD BLOOMINGTON	MCLEAN	0.1 MI E OF BUNN ST TO COMMERCE PKWY (Sec. # 16-00360-00-PV)	STP, L	11,266,000	NEW CONSTRUCTION 0.47 Miles	5-10453-0000
					INITIAL CONSTRUCTION - PAVE	MENTS
MABEL RD WHITE OAK RD NORMAL BLOOMINGTON	MCLEAN	US 150 TO LOCUST ST (Sec. # 20-00182-03-RS)	STP, L	2,500,000	STANDARD OVERLAY 4.50 Miles	5-10488-0000
DECOMINGTON					<b>REHABILITATION - PAVEMENTS</b>	;
THOMPSON AVE HOOPESTON	VERMILION	E ROW OF CSX RR TO 9TH ST (Sec. # 11-00052-00-RS)	STP, L	805,000	STANDARD OVERLAY 0.76 Miles	5-10387-0000
					REHABILITATION - PAVEMENTS	;





Region 3 Engineer, Kensil Garnett State Highway Building Route 133 West - PO Box 610 Paris, Illinois 61944-0610

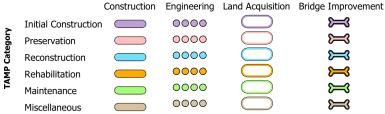




**BLOOMINGTON - NORMAL** AND VICINITY

Region 3 Engineer, Kensil Garnett State Highway Building Route 133 West - PO Box 610 Paris, Illinois 61944-0610





Ĩ

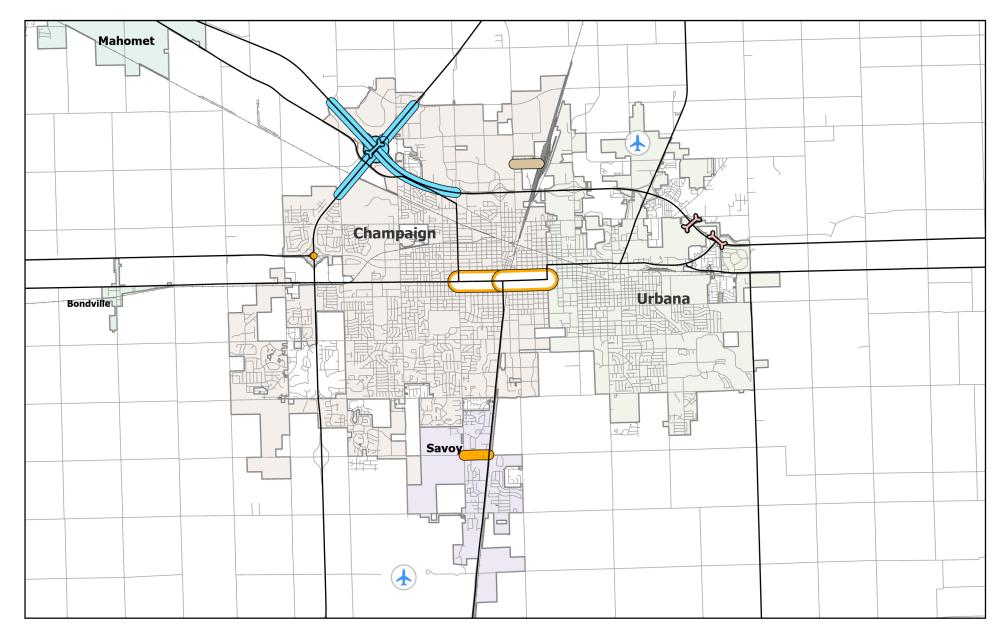
3

¥

≍

3

Ĩ

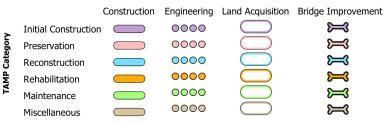


**CHAMPAIGN - URBANA** AND VICINITY

Region 3 Engineer, Kensil Garnett State Highway Building Route 133 West - PO Box 610 Paris, Illinois 61944-0610



County



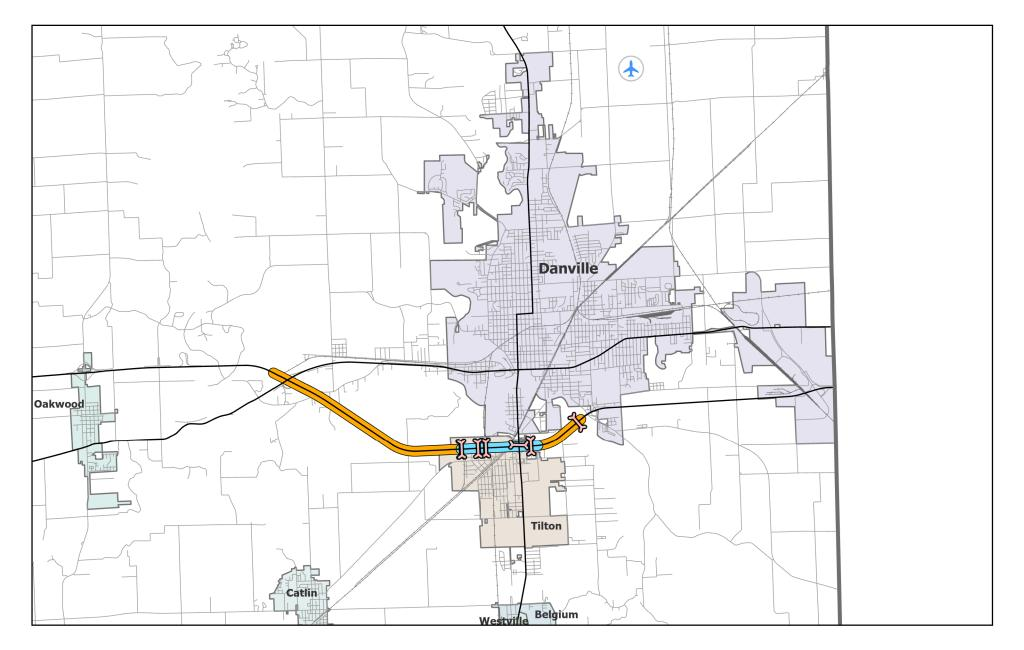
Ĩ

3

¥

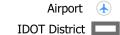
3

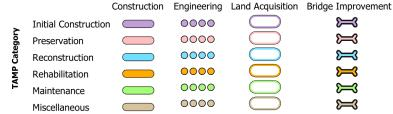
Ĩ



DANVILLE AND VICINITY

Region 3 Engineer, Kensil Garnett State Highway Building Route 133 West - PO Box 610 Paris, Illinois 61944-0610





# REGION 4 DISTRICT 6

#### **District 6**

Route/ City	County	Location	Type Of Funds	Estimated Cost (Dollars)	Type of Work / TAMP	Project Nbr
		STATE CONSTRUCTION	PROJEC	TS		
Interstates						
I 55 DIVERNON	SANGAMON MONTGOMERY	S OF SANGAMON / MONTGOMERY CO LINE TO BRUSH CREEK 0.7 MI S OF ILL 104 (Bridges: 068-0105, 084-0106)	NHPP, S	16,600,000	STANDARD OVERLAY RESURFACING (INT-2ND) RAMP REPAIR UNDERDRAINS BRIDGE PAINTING BRIDGE REPAIR BRIDGE JOINT REPLACE/REPAIR BRIDGE DECK REPAIRS DRAINS (REPLACE/REPAIR) 5.44 Miles	6-01257-0000
					REHABILITATION - PAVEMENTS	5
I 55 I 72 SPRINGFIELD	SANGAMON	OVER LOST BRIDGE TRAIL BIKE PATH 0.3 MI S OF ILL 29 / S GRAND AVE IN SPRINGFIELD (Bridges: 084-0210, 084-0211)	NHPP, S	1,800,000	BRIDGE DECK OVERLAY DRAINS (REPLACE/REPAIR)	6-01461-0000
					PRESERVATION - BRIDGES	
I 55 BUS 6TH ST STEVENSON DR SPRINGFIELD SOUTHERN VIEW	SANGAMON	I-72 TO 0.1 MI N OF STEVENSON DR IN SPRINGFIELD	S	1,000,000	UTILITY ADJUSTMENT	6-00240-0202
					RECONSTRUCTION - PAVEMEN	ITS
I 55 BUSA 5TH ST SPRINGFIELD	SANGAMON	S OF ASH ST TO N OF STANFORD AVE IN SPRINGFIELD	S, L	800,000	SMART OVERLAY PARKING IMPROVEMENT	6-01501-0000
					MAINTENANCE - PAVEMENTS	
I 72	MORGAN	OVER ILL 104 & B&N RR E OF JACKSONVILLE (Bridges: 069-0040, 069-0041)	NHPP, S	2,500,000	BRIDGE DECK OVERLAY BRIDGE REPAIR SLOPEWALL REPAIR PRESERVATION - BRIDGES	6-00721-0000
I 72 BUS	MORGAN	0.1 MI E OF ILL 104 TO 0.2 MI E OF I-72	NHPP, STP, S	2,700,000	DESIGNED OVERLAY 2.02 Miles REHABILITATION - PAVEMENTS	6-01233-0000

Page 6-2

#### **District 6**

Route/ City	County	Location	Type Of Funds	Estimated Cost (Dollars)	Type of Work / TAMP	Project Nbr		
I 72 BUS US 67 ILL 104 JACKSONVILLE	MORGAN	US 67/ILL 104: MAUVAISE TERRE CREEK 1.3 MI E OF CH 7 (CONCORD / ARENZVILLE RD) TO E OF US 67 / ILL 104 INTCHG; US 67: US 67 / ILL 104 INTCHG TO S OF I-72 BUS INTCHG; I-72 BUS: AT US 67 / I-72 BUS INTCHG (ALL W OF JACKSONVILLE)	NHPP, S	5,400,000	ULTRA-THIN BND WR COURSE BRIDGE APPROACH ROADWAY PATCHING 10.05 Miles	6-01307-0200		
		,			PRESERVATION - PAVEMENTS	]		
U.S. Routes								
US 24	ADAMS	HOMAN CREEK 0.1 MI N OF 12TH ST N OF QUINCY (Bridges: 001-0010)	NHPP, S	2,200,000	BRIDGE NEW DECK BRIDGE REPAIR BRIDGE PAINTING SLOPEWALL REPAIR	6-01053-0000		
					REHABILITATION - BRIDGES			
US 51	CHRISTIAN	1.4 MI S OF ASSUMPTION TO 2.7 MI N OF ILL 16	NHPP, S	55,000	CRACK & JOINT SEALING	6-01437-0000		
		10			PRESERVATION - PAVEMENTS	]		
US 51 PANA	CHRISTIAN	S OF COLD SPRINGS RD IN PANA TO SHELBY CO LINE	NHPP, S	1,100,000	STANDARD OVERLAY 1.99 Miles	6-01448-0000		
					<b>REHABILITATION - PAVEMENTS</b>			
US 67 ILL 100	CASS	INDIAN CREEK 3.9 MI N OF MORGAN CO LINE (Bridges: 009-0012)	NHPP, S	700,000	BRIDGE DECK OVERLAY BRIDGE JOINT REPLACE/REPAIR	6-00814-0000		
					PRESERVATION - BRIDGES			
US 136 ILL 110 ILL 336	HANCOCK	1.4 MI W OF MIDDLECREEK RD TO MCDONOUGH CO LINE	NHPP, S	2,300,000	CAPE SEAL GRINDING FOG SEAL 8.36 Miles	6-01430-0000		
					PRESERVATION - PAVEMENTS	]		
US 136	LOGAN	W OF UNION RD TO MCLEAN CO LINE	NHPP, S	3,600,000	STANDARD OVERLAY 5.56 Miles	6-01001-0000		
					<b>REHABILITATION - PAVEMENTS</b>			
US 136	LOGAN	W FORK SUGAR CREEK 2 MI E OF UNION RD & SUGAR CREEK 1.2 MI W OF MCLEAN CO LINE (Bridges: 054-0026, 054-0027)	NHPP, S	185,000	BRIDGE REPAIR BRIDGE JOINT REPLACE/REPAIR DRAINS (REPLACE/REPAIR) MAINTENANCE - BRIDGES	6-01001-0100		

**District 6** 

Route/ City	County	Location	Type Of Funds	Estimated Cost (Dollars)	Type of Work / TAMP	Project Nbr
US 136	LOGAN	DITCH 1 MI E OF ARMINGTON RD (Bridges: 054-7006)	NHPP, S	15,000	CULVERT REPAIR	6-01001-0200
					MISCELLANEOUS IMPROVEME	NTS
Illinois Routes						
ILL 4 ILL 97 OLD US 36 WABASH AVE SPRINGFIELD	SANGAMON	ILL 4: 0.3 MI SW OF ILL 29 (J DAVID JONES PKWY) TO 0.1 MI NE OF ILL 97 (JEFFERSON ST); ILL 97: 0.1 MI E OF ILL 125 TO W OF KOKE MILL RD; OLD US 36: 0.4 MI SW OF INTERNATIONAL PKWY TO I-72; WABASH AVE: I-72 TO 0.2 MI E OF KOKE MILL RD	NHPP, STP, S	100,000	CRACK & JOINT SEALING	6-01438-0000
					PRESERVATION - PAVEMENTS	
ILL 4 GIRARD	MACOUPIN	DITCH N OF W NORTH ST IN GIRARD (S OF HIGH SCHOOL ENT) (Bridges: 059-7007)	NHPP, S	1,000,000	CULVERT REPLACEMENT VERTICAL REALIGNMENT INTERSECTION IMPROVEMENT SIDEWALKS ADA IMPROVEMENTS 0.09 Miles	6-00517-0000
					MISCELLANEOUS IMPROVEME	NTS
ILL 10 MASON CITY	MASON	0.1 MI E OF ILL 29 TO E OF N WEST AVE & W OF ILLINOIS ST TO W OF PRICE AVE IN MASON CITY	STP, S	900,000	STANDARD OVERLAY DRAINAGE ADA IMPROVEMENTS 0.92 Miles	6-00274-0000
					REHABILITATION - PAVEMENTS	5
ILL 10 ILL 29 ILL 10 SPUR MASON CITY	MASON	ILL 10: DITCH 0.1 MI E OF ILL 29 & DITCH W OF PRICE AVE; ILL 29: DITCH 0.1 MI S OF ILL 10 & ILL 10 SPUR: DITCH S OF ILL 10 (ALL IN OR NEAR MASON CITY) (Bridges: 063-7037, 063-7038, 063-7039, 063-7040)	STP, S	450,000	CULVERT REPLACEMENT	6-00274-0200
					MISCELLANEOUS IMPROVEME	NTS
ILL 10 MASON CITY	MASON	E OF N WEST AVE TO W OF ILLINOIS ST IN MASON CITY	STP, S	4,300,000	RECONSTRUCTION PARKING IMPROVEMENT ADA IMPROVEMENTS 0.98 Miles	6-00274-0300
					RECONSTRUCTION - PAVEMEN	ITS
ILL 10 NEW HOLLAND	LOGAN	0.1 MI E OF MASON CO LINE TO 2.5 MI E OF NEW HOLLAND	STP, S	2,600,000	DESIGNED OVERLAY ADA IMPROVEMENTS 4.36 Miles	6-00746-0000
					REHABILITATION - PAVEMENTS	;

**District 6** 

Route/	County	Leasting	Type Of	Estimated Cost		Broject Nbr
City	County	Location	Funds	(Dollars)	Type of Work / TAMP	Project Nbr
ILL 10	LOGAN	DITCH 0.8 MI E OF MASON CO LINE (Bridges: 054-7009)	STP, S	700,000	CULVERT (NEW)	6-00429-0100
					INITIAL CONSTRUCTION - BRID	OGES
ILL 16	MACOUPIN	PIASA CREEK 0.2 MI W OF PIASA (Bridges: 059-0001)	HIP	2,100,000	BRIDGE REPLACEMENT	6-00390-0000
					RECONSTRUCTION - BRIDGES	5
ILL 16	MACOUPIN	PIASA CREEK 3.1 MI W OF SHIPMAN (Bridges: 059-0002)	HIP	1,700,000	BRIDGE REPLACEMENT DRAINAGE	6-00391-0000
					RECONSTRUCTION - BRIDGES	6
ILL 16	MONTGOMERY	DITCH 2.1 MI E & S FORK SANGAMON RIVER 2.4 MI E OF ELM ST IN NOKOMIS (Bridges: 068-0016, 068-7076)	HIP	1,300,000	BRIDGE REPLACEMENT CULVERT REPAIR	6-00205-0000
					<b>RECONSTRUCTION - BRIDGES</b>	i
ILL 16	MONTGOMERY	SANGAMON CREEK AT WCL OF OHLMAN (Bridges: 068-0017)	HIP	1,100,000	BRIDGE REPLACEMENT	6-00207-0000
					RECONSTRUCTION - BRIDGES	i
ILL 16	CHRISTIAN	DITCH 0.3 MI NE OF MONTGOMERY CO LINE (Bridges: 011-7039)	HIP	1,000,000	CULVERT (NEW)	6-00514-0000
					INITIAL CONSTRUCTION - BRID	OGES
ILL 29 SANGAMON AVE	SANGAMON	AT DIRKSEN PKWY IN SPRINGFIELD	S	1,250,000	UTILITY ADJUSTMENT	6-02384-0003
					MISCELLANEOUS IMPROVEME	NTS
ILL 29 TAYLORVILLE	CHRISTIAN	OVER ILL 48 IN TAYLORVILLE (Bridges: 011-0010)	NHPP, S	1,200,000	BRIDGE NEW DECK BRIDGE REPAIR REHABILITATION - BRIDGES	6-01055-0000
ILL 29	CHRISTIAN	FLATT BRANCH 0.7 MI SE OF ILL 48 RAMP	NHPP, S	2,600,000	BRIDGE REPLACEMENT	6-01054-0000
TAYLORVILLE		(Bridges: 011-0011)			RECONSTRUCTION - BRIDGES	i
ILL 61 PLYMOUTH AUGUSTA	HANCOCK	ILL 101 IN AUGUSTA TO MCDONOUGH CO LINE	STP, S	2,700,000	STANDARD OVERLAY ADA IMPROVEMENTS PARKING IMPROVEMENT 5.06 Miles	6-00428-0000
					REHABILITATION - PAVEMENTS	5
ILL 78	MASON	DITCH 0.8 MI S OF WHITE OAK CREEK S OF HAVANA (Dridaog, 062 7047)	HIP	400,000	CULVERT REPLACEMENT	6-00520-0000
		(Bridges: 063-7017)			MISCELLANEOUS IMPROVEME	NTS

**District 6** 

Route/ City	County	Location	Type Of Funds	Estimated Cost (Dollars)	Type of Work / TAMP	Project Nbr
ILL 78	MASON	DITCH 0.8 MI N OF ELM ST IN BATH (Bridges: 063-7020)	HIP	450,000	CULVERT REPLACEMENT	6-00521-0000
		(			MISCELLANEOUS IMPROVEME	NTS
ILL 78 CHANDLERVILLE VIRGINIA	CASS	MASON CO LINE TO 0.1 MI N OF ILL 125 IN VIRGINIA	HIP	1,300,000	CAPE SEAL GRINDING PATCHING FOG SEAL 9.24 Miles	6-01424-0000
					PRESERVATION - PAVEMENTS	]
ILL 78	CASS	LITTLE JOBS CREEK 4.5 MI N OF ILL 125 (Bridges: 009-0013)	STP, S	400,000	BRIDGE DECK OVERLAY	6-01459-0000
		ί - <sup>γ</sup>			PRESERVATION - BRIDGES	
ILL 96 HAMILTON	HANCOCK	S OF US 136 TO N OF KEOKUK JUNCTION RR IN HAMILTON	HIP	460,000	SMART OVERLAY ADA IMPROVEMENTS 0.62 Miles	6-01447-0000
					PRESERVATION - PAVEMENTS	]
ILL 96	HANCOCK	0.3 MI S OF WARSAW RD TO ADAMS CO LINE	STP, S	1,500,000	CAPE SEAL GRINDING FOG SEAL 10.81 Miles	6-01444-0000
					PRESERVATION - PAVEMENTS	
ILL 96	PIKE	TWO MILE CREEK 1.6 MI S OF US 54 & SIX MILE CREEK 1 MI NW OF PLEASANT HILL (Bridges: 075-0045, 075-0075)	STP, S	850,000	BRIDGE DECK OVERLAY	6-01460-0000
					PRESERVATION - BRIDGES	
ILL 97 A MADISON ST SPRINGFIELD	SANGAMON	OVER WALNUT ST IN SPRINGFIELD (Bridges: 084-0183)	NHPP, S	500,000	BRIDGE DECK OVERLAY BRIDGE PAINTING BRIDGE JOINT REPLACE/REPAIR PRESERVATION - BRIDGES	6-01458-0000
ILL 100 BLUFFS	SCOTT	EAGLE RUN CREEK 1.4 MI S OF MORGAN CO LINE & WOLF RUN CREEK 0.1 MI S OF NS RR IN BLUFFS (Bridges: 086-0046, 086-0006)	STP, S	800,000	BRIDGE DECK OVERLAY BRIDGE REPAIR BRIDGE JOINT REPLACE/REPAIR MISCELLANEOUS PRESERVATION - BRIDGES	6-00606-0000
ILL 100 ILL 106	SCOTT	ILLINOIS RIVER BRIDGE AT FLORENCE (Bridges: 086-0001)	S	350,000	UTILITY ADJUSTMENT	6-60403-0006
		(Bridges, 000-0001)			<b>RECONSTRUCTION - BRIDGES</b>	]

**District 6** 

Route/ City	County	Location	Type Of Funds	Estimated Cost (Dollars)	Type of Work / TAMP	Project Nbr
ILL 104	MORGAN	0.1 MI NW OF WAVERLY LAKE RD / GORDON HILL RD TO 0.2 MI E OF WOODS CREEK	HIP	4,500,000	STANDARD OVERLAY SHOULDER RECONSTRUCTION PATCHING MILLED RUMBLE STRIP 0.79 Miles	6-01108-0000
					REHABILITATION - PAVEMENTS	
LL 104	MORGAN	0.1 MI NW OF WAVERLY LAKE RD / GORDON HILL RD TO 0.2 MI E OF WOODS CREEK	S	200,000	UTILITY ADJUSTMENT	6-01108-0002
					REHABILITATION - PAVEMENTS	
LL 108	MACOUPIN	2 MI TO 2.3 MI E OF ILL 111	STP, S	550,000	SHOULDER RECONSTRUCTION DRAINAGE	6-00665-0100
					MISCELLANEOUS IMPROVEME	NTS
LL 108 CARLINVILLE	MACOUPIN	2 MI TO 2.3 MI E OF ILL 111 & 0.7 MI W OF CARLINVILLE TO E OF TAYLOR ST IN CARLINVILLE	S	100,000	UTILITY ADJUSTMENT	6-00665-0002
		O, WEIRWILLE			REHABILITATION - PAVEMENTS	
ILL 108 CARLINVILLE	MACOUPIN	0.2 MI W OF HURRICANE CREEK TO E OF TAYLOR ST IN CARLINVILLE	STP, S	1,250,000	DESIGNED OVERLAY SHOULDER RECONSTRUCTION DRAINAGE PATCHING STORM SEWER REPAIR GUARDRAIL 0.67 Miles	6-00665-0000
					<b>REHABILITATION - PAVEMENTS</b>	
ILL 110 ILL 336	ADAMS	ILL 61 TO US 24	NHPP, S	2,000,000	CAPE SEAL GRINDING FOG SEAL 8.28 Miles	6-01428-0000
					PRESERVATION - PAVEMENTS	
ILL 111	MACOUPIN	OTTER CREEK OVERFLOW 2.4 MI N OF ILL 108 (Bridges: 059-0500)	STP, S	950,000	BRIDGE DECK OVERLAY BRIDGE REPAIR BRIDGE JOINT REPLACE/REPAIR	6-01453-0000
					PRESERVATION - BRIDGES	
ILL 121	LOGAN	S OF PULASKI ST IN LINCOLN TO 0.3 MI S OF 1200 ST (CHESTERVILLE CROSSING)	NHPP, S	2,400,000	STANDARD OVERLAY 3.91 Miles	6-01056-0000
					REHABILITATION - PAVEMENTS	

**District 6** 

Route/ City	County	Location	Type Of Funds	Estimated Cost (Dollars)	Type of Work / TAMP	Project Nbr
ILL 121 MT PULASKI	LOGAN	0.3 MI S OF 1200 ST (CHESTERVILLE CROSSING) TO 0.1 MI S OF IC RR IN MT PULASKI	NHPP, S	4,100,000	STANDARD OVERLAY 6.12 Miles	6-01102-0000
					REHABILITATION - PAVEMENTS	
ILL 125 PLEASANT PLAINS	SANGAMON CASS	0.1 MI W OF SANGAMON CO LINE TO RICHLAND CREEK E OF PLEASANT PLAINS	STP, S	1,700,000	SMART OVERLAY ADA IMPROVEMENTS 4.88 Miles	6-01446-0000
					PRESERVATION - PAVEMENTS	]
ILL 138 WILSONVILLE	MACOUPIN	ILL 159 TO SAWYERVILLE HILLS RD 0.9 MI E OF WILSONVILLE	STP, S	4,200,000	STANDARD OVERLAY COLD IN-PLACE RECYCLING ADA IMPROVEMENTS 6.88 Miles	6-00432-0000
					REHABILITATION - PAVEMENTS	
ILL 267	MORGAN	1.3 MI S OF WOODSON TO GREENE CO LINE	STP, S	3,900,000	STANDARD OVERLAY NEW SHOULDERS DRAINAGE 6.43 Miles	6-00440-0000
					REHABILITATION - PAVEMENTS	
ILL 267	MORGAN	COAL CREEK 3.3 MI S OF MURRAYVILLE RD (Bridges: 069-7036)	STP, S	200,000	CULVERT REPAIR MISCELLANEOUS	6-00440-0100
					PRESERVATION - BRIDGES	
Other Roads & Stre	ets					
BROWN ST E DIVERNON RD DIVERNON	SANGAMON	E OF STATE ST IN DIVERNON TO 0.1 MI E OF SULLIVAN RD (Bridges: 084-0106)	NHPP, S	1,200,000	STANDARD OVERLAY 0.74 Miles	6-01257-0100
		()			REHABILITATION - PAVEMENTS	
I 55 E FR RD	MONTGOMERY	W WAGGONER AVE E OF WAGGONER TO MORRISONVILLE AVE S OF FARMERSVILLE	S	1,200,000	RECONSTRUCTION 3.01 Miles	6-01416-0000
					RECONSTRUCTION - PAVEMEN	TS
I 55 E FR RD	MONTGOMERY	3.5 MI N OF FARMERSVILLE TO CH 17 (MINE AVE) E OF FARMERSVILLE	S	1,400,000	DESIGNED OVERLAY 3.52 Miles	6-65740-0000
					REHABILITATION - PAVEMENTS	
I 55 E FR RD	MONTGOMERY	SANGAMON CO LINE TO 1.7 MI S	S	700,000	DESIGNED OVERLAY 1.71 Miles	6-65720-0000
					REHABILITATION - PAVEMENTS	

**District 6** 

County	Location	Type Of Funds	Estimated Cost (Dollars)	Type of Work / TAMP	Project Nbr
MONTGOMERY	W WAGGONER AVE E OF WAGGONER TO 0.1 MI S OF MACOUPIN CREEK S OF FARMERSVILLE	STP, S	2,100,000	STANDARD OVERLAY 4.08 Miles	6-01415-0000
				<b>REHABILITATION - PAVEMENTS</b>	
CHRISTIAN	W OF ILL 48 TO 0.1 MI N OF ILL 29 IN TAYLORVILLE	STP, S	400,000	STANDARD OVERLAY 0.50 Miles	6-01216-0000
				<b>REHABILITATION - PAVEMENTS</b>	
MONTGOMERY	MADISON ST TO N OF ILL 16 IN NOKOMIS	STP, S, L	500,000	SMART OVERLAY ADA IMPROVEMENTS PARKING IMPROVEMENT 0.31 Miles	6-01445-0000
				PRESERVATION - PAVEMENTS	]
LOGAN SANGAMON	VARIOUS NON-INTERSTATE LOCATIONS IN LOGAN & SANGAMON CO (OUTSIDE SPRINGFIELD MPO) (Bridges: 054-0003, 054-0004, 054-0009, 054-0021, 054-0022, 054-0024, 054-0025, 054-0026, 054-0027, 054-0031, 054-0082, 054-0083, 054-0102, 054-0103, 054-0104, 054-0105, 054-0106, 054-0503, 054-0505, 054-0507, 054-0512, 054-0514, 054-0515, 054-0516, 084-0508, 084-0067, 084-0068, 084-0097, 084-0192, 084-0173, 084-0176)	STP, S	106,000	BRIDGE DECK SEALING	6-00652-0802
	MONTGOMERY CHRISTIAN MONTGOMERY LOGAN	MONTGOMERY       W WAGGONER AVE E OF WAGGONER TO 0.1 MI S OF MACOUPIN CREEK S OF FARMERSVILLE         CHRISTIAN       W OF ILL 48 TO 0.1 MI N OF ILL 29 IN TAYLORVILLE         MONTGOMERY       MADISON ST TO N OF ILL 16 IN NOKOMIS         MONTGOMERY       MADISON ST TO N OF ILL 16 IN NOKOMIS         LOGAN SANGAMON       VARIOUS NON-INTERSTATE LOCATIONS IN LOGAN & SANGAMON CO (OUTSIDE SPRINGFIELD MPO)         (Bridges: 054-0021, 054-0022, 054-0024, 054-0025, 054-0022, 054-0024, 054-0025, 054-0023, 054-0004, 054-0009, 054-0025, 054-0013, 054-0104, 054-0105, 054-0106, 054-0503, 054-0505, 054-0106, 054-0512, 054-0514, 054-0515, 054-0515, 084-0505, 084-0505, 084-0505, 084-0505, 084-0505, 084-0505, 084-0505, 084-0067, 084-0068, 084-0097, 084-0192, 084-0173,	CountyLocationOf FundsMONTGOMERYW WAGGONER AVE E OF WAGGONER TO 0.1 MI S OF MACOUPIN CREEK S OF FARMERSVILLESTP, SCHRISTIANW OF ILL 48 TO 0.1 MI N OF ILL 29 IN TAYLORVILLESTP, SMONTGOMERYMADISON ST TO N OF ILL 16 IN NOKOMISSTP, S, LMONTGOMERYMADISON ST TO N OF ILL 16 IN NOKOMISSTP, S, LLOGAN SANGAMONVARIOUS NON-INTERSTATE LOCATIONS IN LOGAN & SANGAMON CO (OUTSIDE SPRINGFIELD MPO) (Bridges: 054-0003, 054-0004, 054-0024, 054-0021, 054-0027, 054-0027, 054-0021, 054-0103, 054-0104, 054-0105, 054-0106, 054-0503, 054-0106, 054-0503, 054-0516, 054-0516, 084-0097, 084-0173,STP, S	CountyLocationOf FundsCost (Dollars)MONTGOMERYW WAGGONER AVE E OF WAGGONER TO 0.1 MI S OF MACOUPIN CREEK S OF FARMERSVILLESTP, S2,100,000CHRISTIANW OF ILL 48 TO 0.1 MI N OF ILL 29 IN TAYLORVILLESTP, S400,000MONTGOMERYMADISON ST TO N OF ILL 16 IN NOKOMISSTP, S, L500,000MONTGOMERYMADISON ST TO N OF ILL 16 IN NOKOMISSTP, S, L500,000SANGAMONVARIOUS NON-INTERSTATE LOCATIONS IN LOGAN & SANGAMON CO (OUTSIDE SPRINGFIELD MPO) (Bridges: 054-0021, 054-0022, 054-0024, 054-0021, 054-0022, 054-0023, 054-0102, 054-0103, 054-0104, 054-0105, 054-0104, 054-0105, 054-0104, 054-0512, 054-0514, 054-0516, 084-0050, 084-0067, 084-0505, 084-0508, 084-0067, 084-068, 084-0097, 084-0173,STP, S	CountyLocationOf FundsCost (Dollars)Type of Work / TAMPMONTGOMERYW WAGGONER AVE E OF WAGGONER TO 0.1 MI S OF MACOUPIN CREEK S OF FARMERSVILLESTP, S2,100,000STANDARD OVERLAY 4.08 MilesCHRISTIANW OF ILL 48 TO 0.1 MI N OF ILL 29 IN TAYLORVILLESTP, S400,000STANDARD OVERLAY 0.50 MilesMONTGOMERYW OF ILL 48 TO 0.1 MI N OF ILL 29 IN TAYLORVILLESTP, S400,000STANDARD OVERLAY 0.50 MilesMONTGOMERYMADISON ST TO N OF ILL 16 IN NOKOMISSTP, S, L500,000SMART OVERLAY ADA IMPROVEMENTS PARKING IMPROVEMENTS 0.31 MilesLOGANVARIOUS NON-INTERSTATE LOCATIONS IN SANGAMONSTP, S, L500,000SMART OVERLAY ADA IMPROVEMENT 0.31 MilesLOGANVARIOUS NON-INTERSTATE LOCATIONS IN SANGAMONSTP, S106,000BRIDGE DECK SEALINGLOGAN SANGAMONVARIOUS NON-INTERSTATE LOCATIONS IN LOGAN & SANGAMON CO (OUTSIDE SPRINGFIELD MPO) (Bridges: 054-0013, 054-0024, 054-0027, 054-0025, 054-0026, 054-0027, 054-0025, 054-0026, 054-0027, 054-0013, 054-0104, 054-0104, 054-0105, 054-0104, 054-0104, 054-0105, 054-0104, 054-0104, 054-0105, 054-0516, 084-0057, 054-0516, 084-0057, 084-0156, 084-0057, 054-0516, 084-0057, 084-0156, 084-0057, 084-0056, 084-0057, 084-0156, 084-0056, 084-0057, 084-0152, 084-0173, 084-0186, 084-0067, 084-0172, 084-0173, 084-0186, 084-0075, 084-0172, 084-0173, 084-0186, 084

District 6

Route/ City	County	Location	Type Of Funds	Estimated Cost (Dollars)	Type of Work / TAMP	Project Nbr
VARIOUS	LOGAN SANGAMON	VARIOUS INTERSTATE LOCATIONS IN LOGAN & SANGAMON CO (OUTSIDE SPRINGFIELD MPO) (Bridges: 054-0041, 054-0042, 054-0043, 054-0048, 054-0049, 054-0047, 054-0048, 054-0049, 054-0050, 054-0053, 054-0054, 054-0055, 054-0056, 054-0057, 054-0058, 054-0060, 054-0061, 054-0063, 054-0064, 054-0065, 054-0066, 054-0073, 054-0074, 054-0076, 054-0077, 054-0080, 054-0081, 054-0038, 054-0039, 054-0040, 054-0045, 054-0052, 054-0059, 054-0069, 054-0075, 054-0078, 054-0079, 084-0107, 084-0108, 084-0163, 084-0164, 084-0155, 084-0161, 084-0162)	STP, S	202,000	BRIDGE DECK SEALING	6-00652-0803
VARIOUS	SANGAMON	VARIOUS INTERSTATE LOCATIONS IN SANGAMON CO (INSIDE SPRINGFIELD MPO) (Bridges: 084-0011, 084-0012, 084-0021, 084-0074, 084-0075, 084-0127, 084-0128, 084-0148, 084-0149, 084-0028, 084-0081, 084-0082, 084-0083, 084-0083, 084-0099, 084-0100, 084-0103, 084-0117, 084-0126, 084-0136, 084-0137, 084-0154, 084-0185)	STP, S	86,000	PRESERVATION - BRIDGES	6-00652-0800
VARIOUS	SANGAMON	VARIOUS NON-INTERSTATE LOCATIONS IN SANGAMON CO (INSIDE SPRINGFIELD MPO) (Bridges: 084-0025, 084-0031, 084-0030, 084-0039, 084-0040, 084-0042, 084-0043, 084-0044, 084-0053, 084-0134, 084-0135, 084-0138, 084-0139, 084-0179, 084-0180, 084-0181, 084-0182, 084-0183, 084-0188, 084-0189, 084-0190, 084-0191, 084-0207, 084-0208, 084-0209, 084-0507, 084-0513, 084-0518)	STP, S	106,000	BRIDGE DECK SEALING PRESERVATION - BRIDGES	6-00652-0801
VARIOUS	DISTRICT-WIDE	DISTRICT MISCELLANEOUS	S	500,000	MISCELLANEOUS PROJECTS MISCELLANEOUS IMPROVEM	6-00789-0100 ENTS

District 6

		District 0				
Route/ City	County	Location	Type Of Funds	Estimated Cost (Dollars)	Type of Work / TAMP	Project Nbr
VARIOUS	DISTRICT-WIDE	HIGHWAY SAFETY IMPROVEMENT PROGRAM PROJECTS	HSIP, S	3,575,000	SAFETY IMPROVEMENTS	6-00727-0200
					MISCELLANEOUS IMPROVEM	ENTS
VARIOUS	DISTRICT-WIDE	MISCELLANEOUS RAILROAD AGREEMENTS	S	600,000	RR FLAGGER RR ENGINEERING	6-01061-0020
					MISCELLANEOUS IMPROVEM	ENTS
VARIOUS	DISTRICT-WIDE	UTILITY ADJUSTMENTS	S	400,000	UTILITY ADJUSTMENT	6-01412-0010
					MISCELLANEOUS IMPROVEM	ENTS
VARIOUS	BROWN	VARIOUS LOCATIONS IN MOUNT STERLING &	STP, S	400,000	ADA IMPROVEMENTS	6-00784-0200
	SCHUYLER	CAMDEN				
					MISCELLANEOUS IMPROVEM	ENTS
Interstates						
I 55 I 72 US 36 SPRINGFIELD WILLIAMSVILLE SHERMAN	SANGAMON	I-55: 0.1 MI N OF TORONTO RD IN SPRINGFIELD TO 2.7 MI S OF ILL 123 IN WILLIAMSVILLE; I-72/US 36: 0.2 MI W OF ILL 4 (VETERANS PKWY) IN SPRINGFIELD TO 0.1 MI E OF OLD US 36 / MECHANICSBURG RD E OF SPRINGFIELD	NHPP, S	850,000	P.E. (PHASE I)	6-76600-0308
OHERMAN		SPRINGFIELD			RECONSTRUCTION - PAVEME	NTS
I 55 SPRINGFIELD SHERMAN	SANGAMON	0.5 MI N OF ILL 54 / SANGAMON AVE IN SPRINGFIELD TO 2.7 MI S OF ILL 123 IN WILLIAMSVILLE	NHPP, S	6,000,000	P.E. (PHASE II)	6-00200-0001
WILLIAMSVILLE					RECONSTRUCTION - PAVEME	INTS
U.S. Routes						
US 136 S SECOND ST HAMILTON	HANCOCK	MISSISSIPPI RIVER TO 0.1 MI E OF MAIN ST IN HAMILTON	NHPP, S	600,000	P.E. (PHASE II)	6-00459-0004
					RECONSTRUCTION - PAVEME	NTS

District 6

Route/ City	County	Location	Type Of Funds	Estimated Cost (Dollars)	Type of Work / TAMP Project Nbr
Illinois Routes					
ILL 57 QUINCY	ADAMS	ILL 104 (BROADWAY ST) IN QUINCY TO I-172	S	325,000	P.E. (FEASIBILITY STUDY) 6-01062-0001
					INITIAL CONSTRUCTION - PAVEMENTS
ILL 100 ILL 106	SCOTT	ILLINOIS RIVER BRIDGE AT FLORENCE (Bridges: 086-0001)	STP, S	1,200,000	P.E. (CONSULTANT PLANS) 6-60403-0012
					<b>RECONSTRUCTION - BRIDGES</b>
ILL 159 BUNKER HILL	MACOUPIN	NORTH ST TO ALTON ST IN BUNKER HILL	STP, S	450,000	P.E. (PHASE I) 6-01417-0001 P.E. (PHASE II) REHABILITATION - PAVEMENTS
Other Roads & Stree	<u>ets</u>				
VARIOUS	DISTRICT-WIDE	DESIGN SURVEYS	S	250,000	P.E. SURVEYS (PHASE I) 6-01408-0011 P.E. SURVEYS (PHASE II)
					MISCELLANEOUS IMPROVEMENTS
VARIOUS	DISTRICT-WIDE	LAND ACQUISITION (PLATS & PLANS)	S	250,000	P.E. (ROW) 6-01408-0010 P.E. SURVEYS (ROW)
					MISCELLANEOUS IMPROVEMENTS
VARIOUS	DISTRICT-WIDE	ON-CALL ENGINEERING	S	750,000	CONSTRUCTION 6-00544-1200 ENGINEERING
					MISCELLANEOUS IMPROVEMENTS
VARIOUS	DISTRICT-WIDE	ON-CALL ENGINEERING	S	1,000,000	PRELIMINARY ENGINEERING P.E. (CONSULTANT PLANS)
					MISCELLANEOUS IMPROVEMENTS
VARIOUS	DISTRICT-WIDE	ON-CALL ENGINEERING	S	1,000,000	PRELIMINARY ENGINEERING 6-00791-0110 P.E. (CONSULTANT PLANS)
					MISCELLANEOUS IMPROVEMENTS
VARIOUS	DISTRICT-WIDE	ON-CALL ENGINEERING	S	700,000	PRELIMINARY ENGINEERING P.E. (CONSULTANT PLANS)
					MISCELLANEOUS IMPROVEMENTS
VARIOUS	DISTRICT-WIDE	ON-CALL ENGINEERING	S	1,000,000	PRELIMINARY ENGINEERING 6-01409-0020 P.E. (CONSULTANT PLANS)
					MISCELLANEOUS IMPROVEMENTS
VARIOUS	DISTRICT-WIDE	ON-CALL ENGINEERING	S	875,000	PRELIMINARY ENGINEERING 6-01409-0021 P.E. (CONSULTANT PLANS)
					MISCELLANEOUS IMPROVEMENTS

#### **District 6**

Route/ City	County	Location	Type Of Funds	Estimated Cost (Dollars)	Type of Work / TAMP	Project Nbr
VARIOUS	DISTRICT-WIDE	ON-CALL ENGINEERING (GEOTECHNICAL)	S	500,000	P.E. SOILS (PHASE I) P.E. SOILS (PHASE II)	6-02383-0400
					MISCELLANEOUS IMPROVEM	ENTS
		STATE LAND ACQUISITIC	N PROJE	CTS		
Illinois Routes						
ILL 4 ILL 16 EAST GILLESPIE GILLESPIE	MACOUPIN	ILL 4: NCL OF EAST GILLESPIE TO ILL 16 & ILL 16: W OF CLAY ST IN GILLESPIE TO 0.1 MI E OF ILL 4	S	300,000	LAND ACQUISITION	6-00176-0002
					REHABILITATION - PAVEMENT	S
ILL 16 SHIPMAN	MACOUPIN	JERSEY CO LINE TO ROSE LN IN SHIPMAN	S	1,000,000	LAND ACQUISITION	6-00286-0001
SHIFMAN					REHABILITATION - PAVEMENT	S
LL 57	ADAMS	MILL CREEK AT MARBLEHEAD (Bridges: 001-0015)	S	250,000	LAND ACQUISITION	6-73450-0102
					RECONSTRUCTION - BRIDGES	8
LL 96 QUINCY	ADAMS	US 24 TO N OF KOCHS LN IN QUINCY	S	500,000	LAND ACQUISITION	6-60126-0002
					REHABILITATION - PAVEMENT	S
LL 97 LL 125	SANGAMON	0.5 MI W OF ILL 97/125 JCT TO OLD COVERED BRIDGE LN	STP, S	4,700,000	LAND ACQUISITION	6-00779-0001
					RECONSTRUCTION - PAVEME	NTS
ILL 97 JEFFERSON ST SPRINGFIELD	SANGAMON	OLD COVERED BRIDGE LN TO 0.1 MI W OF ILL 4 IN SPRINGFIELD	STP, S	5,400,000	LAND ACQUISITION	6-00780-0001
					RECONSTRUCTION - PAVEME	NTS
Other Roads & Stree	ets					
VARIOUS	DISTRICT-WIDE	MISCELLANEOUS LAND ACQUISITION	S	1,000,000	LAND ACQUISITION	6-01411-0020
		MISCELLANEOUS LAND ACQUISITION	S	1,000,000	LAND ACQUISITION MISCELLANEOUS IMPROVEM	-

#### **District 6**

Route/ City	County	Location	Type Of Funds	Estimated Cost (Dollars)	Type of Work / TAMP	Project Nbr
		LOCAL CONSTRUCTION	I PROJE	стѕ		
8TH ST SPRINGFIELD	SANGAMON	AT SPRING CREEK 0.3 MI N OF VETERANS PKWY IN SPRINGFIELD (Bridges: 084-3222) (Sec. # 15-00483-00-BR)	STP, L	1,000,000	BRIDGE REPLACEMENT	6-10740-0000
		(,			<b>RECONSTRUCTION - BRIDGES</b>	]
CH 4 NEWMANSVILLE RD	CASS	AT COX CREEK 1.5 MI SW OF NEWMANSVILLE (Bridges: 009-3017) (Sec. # 18-00080-00-BR)	STP, L	500,000	BRIDGE REPLACEMENT	6-10796-0000
					<b>RECONSTRUCTION - BRIDGES</b>	]
CH 7 N BOTTOM RD	ADAMS	N 1850TH AVE TO WESTPOINT PLEASANT RD (Sec. # 16-00164-01-PP)	STP, L	200,000	CAPE SEAL 2.34 Miles	6-10754-0000
					PRESERVATION - PAVEMENTS	
CH 8 ARENZVILLE RD BEARDSTOWN	CASS	ILL 125 TO 0.3 MI S OF PINE ST (Sec. # 18-00084-00-RS)	STP, S	675,000	STANDARD OVERLAY 0.85 Miles	6-10799-0000
					REHABILITATION - PAVEMENTS	
CH 9 ARENZVILLE RD	CASS	AT MUD CREEK 1 MI W OF ARENZVILLE (Bridges: 009-3030) (Sec. # 18-00081-00-BR)	STP, L	550,000	BRIDGE REPLACEMENT	6-10797-0000
					<b>RECONSTRUCTION - BRIDGES</b>	
CH 9 BUCKHORN RD	BROWN	US 24 TO 0.2 MI S OF 800 N RD (Sec. # 21-00078-00-SC)	STP, S	682,000	CHIP SEAL-A3 2.70 Miles	6-10882-0000
					PRESERVATION - PAVEMENTS	
CH 9 RED BALL TRAIL	MONTGOMERY	AT E FORK SHOAL CREEK 3 MI S OF COFFEEN (Bridges: 068-3034) (Sec. # 15-00138-00-BR)	STP, S, L	1,600,000	BRIDGE REPLACEMENT	6-10739-0000
					<b>RECONSTRUCTION - BRIDGES</b>	]
CH 11 MAIN ST BASCO	HANCOCK	W OF BASCO WCL TO E OF WASHINGTON ST (Sec. # 15-00127-00-RS)	STP, S	900,000	DESIGNED OVERLAY DRAINAGE SIDEWALKS 0.51 Miles	6-10721-0000
					REHABILITATION - PAVEMENTS	

**District 6** 

Route/ City	County	Location	Type Of Funds	Estimated Cost (Dollars)	Type of Work / TAMP	Project Nbr
CH 12 BROADWELL RD	LOGAN	AT LAKE FORK CREEK 1 MI E OF BROADWELL (Bridges: 054-3052) (Sec. # 17-00091-01-BR)	STP, L	600,000	BRIDGE REPLACEMENT	6-10800-0000
					<b>RECONSTRUCTION - BRIDGES</b>	
CH 14 BRIGHTON- BUNKER HILL RD	MACOUPIN	FOSTERBURG RD TO SHIPMAN CUTOFF RD (Bridges: 059-3009) (Sec. # 01-00080-00-FP)	HPP, L	2,500,000	RECONSTRUCTION BRIDGE REPLACEMENT 0.01 Miles	6-10059-0010
					RECONSTRUCTION - PAVEMEN	TS
CH 14 BRIGHTON- BUNKER HILL RD	MACOUPIN	FOSTERBURG RD TO SHIPMAN CUTOFF RD (Bridges: 059-3009) (Sec. # 01-00080-00-FP)	STP, L	926,000	RECONSTRUCTION 1.23 Miles	6-10059-0000
					RECONSTRUCTION - PAVEMEN	TS
CH 16 WALSHVILLE RD	MACOUPIN	MT. OLIVE ECL TO MONTGOMERY CO LINE (Sec. # 21-00105-00-FP)	STP, L	1,000,000	RECONSTRUCTION 1.06 Miles	6-10881-0000
					RECONSTRUCTION - PAVEMEN	TS
CH 19	HANCOCK	AT PANTHER CREEK 4 MI W OF PLYMOUTH (Bridges: 034-3190) (Sec. # 21-00139-00-BR)	STP, S	700,000	BRIDGE SUPERSTRUCTURE	6-10879-0000
					REHABILITATION - BRIDGES	
CH 20 CH 4 2800 E RD FOREST CITY	MASON	CH 20: 1950 E RD TO BROADWAY ST; CH 4 / 2800 E RD: WILLOW ST TO US 136 (Sec. # 20-00068-00-PP)	STP, S	1,295,000	CAPE SEAL 13.72 Miles	6-10856-0000
					PRESERVATION - PAVEMENTS	]
CH 37 NINE MILE RD	MACOUPIN	AT SUGAR CREEK 3.8 MI W OF VIRDEN (Bridges: 059-5001) (Sec. # 07-00091-00-BR)	STP, L	650,000	CULVERT REPLACEMENT	6-10350-0000
					<b>RECONSTRUCTION - BRIDGES</b>	
CH 48 KELLERVILLE BLKTP N 1200TH AVE	ADAMS	E 1900TH ST TO E 2200TH ST (Sec. # 19-00062-05-FP)	STP, L	1,209,000	COLD IN-PLACE RECYCLING	6-10827-0000
N 1200TH AVE					PRESERVATION - PAVEMENTS	]
DURHAM RD 2150 E RD BURNSIDE-LACROSSE RD	HANCOCK	DURHAM RD / 2150 E RD: 2900 N RD TO 0.5 MI S OF ILL 9/94 & 0.5 MI N OF 2400 N RD TO BURNSIDE-LA CROSSE RD (2100 N RD); BURNSIDE-LA CROSSE RD: 2100 E RD TO 2650 E RD	STP, S	300,000	MICROSURFACING 1 PASS 14.91 Miles	6-10854-0000
		(Sec. # 20-00137-00-PP)			PRESERVATION - PAVEMENTS	1
					I NEOLIVATION - FAVLIVIENTS	

**District 6** 

		2.00.000				
Route/ City	County	Location	Type Of Funds	Estimated Cost (Dollars)	Type of Work / TAMP	Project Nbr
E 1025 N RD	CHRISTIAN	AT BRUSH CREEK 1.5 MI NE OF CLARKSDALE (Bridges: 011-3179) (Sec. # 08-05110-00-BR)	STP, L	600,000	BRIDGE REPLACEMENT	6-10397-0000
					<b>RECONSTRUCTION - BRIDGES</b>	
E 450 N RD	CHRISTIAN	AT LAKE FORK 2 MI NW OF PANA (Bridges: 011-3242) (Sec. # 99-11113-00-BR)	STP, L	500,000	BRIDGE REPLACEMENT	6-10830-0000
					RECONSTRUCTION - BRIDGES	;
HALL RD	CASS	AT LITTLE INDIAN CREEK 2 MI SW OF PHILADELPHIA (Bridges: 009-3555) (Sec. # 12-09115-00-BR)	STP, L	415,000	BRIDGE REPLACEMENT	6-10522-0000
					RECONSTRUCTION - BRIDGES	;
HAMPSHIRE ST QUINCY	ADAMS	N 8TH ST TO N 10TH ST IN QUINCY (Sec. # 17-00330-00-PV)	STP, L	500,000	STANDARD OVERLAY PATCHING SIDEWALKS 0.18 Miles	6-10777-0000
					REHABILITATION - PAVEMENTS	3
IRON BRIDGE RD	SANGAMON	UP RR OVERPASS AT WOODSIDE RD TO 0.4 MI S IN SPRINGFIELD (Bridges: 084-9949) (Sec. # 07-00164-04-FP)	STP, S, L	4,125,000	RR GRADE SEPARATION	6-10655-0010
					INITIAL CONSTRUCTION - BRID	OGES
IRWIN BRIDGE RD	SANGAMON	AT RICHLAND CREEK 1.5 MI E OF SALISBURY (Bridges: 084-3047) (Sec. # 16-13113-00-BR)	STP, L	900,000	BRIDGE REPLACEMENT	6-10833-0000
					RECONSTRUCTION - BRIDGES	
MURRAYVILLE RD MURRAYVILLE	MORGAN	ILL 267 TO US 67 (Sec. # 19-00108-00-RS)	STP, L	1,550,000	STANDARD OVERLAY 5.03 Miles	6-10832-0000
					REHABILITATION - PAVEMENTS	3
N 1600 E RD	CHRISTIAN	AT LOCUST CREEK 2 MI W OF OWANECO (Bridges: 011-3153) (Sec. # 19-07116-00-BR)	STP	400,000	BRIDGE REPLACEMENT	6-10829-0000
		•			RECONSTRUCTION - BRIDGES	;
N 24TH AVE	CHRISTIAN MONTGOMERY	AT BEAR CREEK 2.5 MI E OF HARVEL (Bridges: 011-3076) (Sec. # 00-06112-00-BR)	STP, L	310,000	BRIDGE REPLACEMENT	6-10012-0000
		······································			<b>RECONSTRUCTION - BRIDGES</b>	;
						_

**District 6** 

Route/ City	County	Location	Type Of Funds	Estimated Cost (Dollars)	Type of Work / TAMP	Project Nbr
N 2500 E RD	CHRISTIAN	AT CORBETT BRANCH 1.5 MI NE OF PANA (Bridges: 011-5014) (Sec. # 19-11116-00-BR)	STP, L	250,000	BRIDGE REPLACEMENT	6-10851-0000
					<b>RECONSTRUCTION - BRIDGES</b>	]
N 2600 E RD	CHRISTIAN	AT BECK'S CREEK 1 MI SE OF PANA (Bridges: 011-3034) (Sec. # 19-11115-00-BR)	STP, L	400,000	BRIDGE REPLACEMENT	6-10850-0000
					RECONSTRUCTION - BRIDGES	]
N 700 E RD	CHRISTIAN	AT ACHENBACH BRANCH 3.5 MI N OF PALMER (Bridges: 011-3276) (Sec. # 06-02110-00-BR)	STP, L	260,000	BRIDGE REPLACEMENT	6-10319-0000
		(,			<b>RECONSTRUCTION - BRIDGES</b>	]
SEWARD ST HILLSBORO	MONTGOMERY	AT DITCH 0.1 MI W OF ICE PLANT RD IN HILLSBORO (Bridges: 068-6004) (Sec. # 20-00033-00-BR)	STP, L	850,000	BRIDGE REPLACEMENT	6-10857-0000
					<b>RECONSTRUCTION - BRIDGES</b>	]
STANFORD AVE SPRINGFIELD	SANGAMON	11TH ST TO FOX BRIDGE RD IN SPRINGFIELD (Sec. # 15-00467-02-PV)	STP, L	4,000,000	DESIGNED OVERLAY WIDENING EXISTING PAVEMENT BIKEWAY	6-10718-0000
					SIDEWALKS 0.61 Miles	
					REHABILITATION - PAVEMENTS	5
STAUNTON- BUNKER HILL RD	MACOUPIN	AT WEST FORK CAHOKIA CREEK 4 MI W OF STAUNTON (Bridges: 059-3235) (Sec. # 19-00102-00-BR)	STP, L	200,000	BRIDGE JOINT REPLACE/REPAIR	6-10855-0000
					PRESERVATION - BRIDGES	
UNION ST NEBO	PIKE	AT SPRING CREEK 0.4 MI S OF W BRIDGE ST IN NEBO (Bridges: 075-3191) (Sec. # 16-00001-00-BR)	STP, S	1,200,000	BRIDGE REPLACEMENT	6-10785-0000
		· /			RECONSTRUCTION - BRIDGES	]
VARIOUS SPRINGFIELD	SANGAMON	SPRINGFIELD-SANGAMON COUNTY TRANSPORTATION CENTER (Sec. # 20-00491-00-BR)	S	16,000,000	TRANSPORTATION CENTER MISCELLANEOUS	6-10872-0000
					MISCELLANEOUS IMPROVEME	NTS

**District 6** 

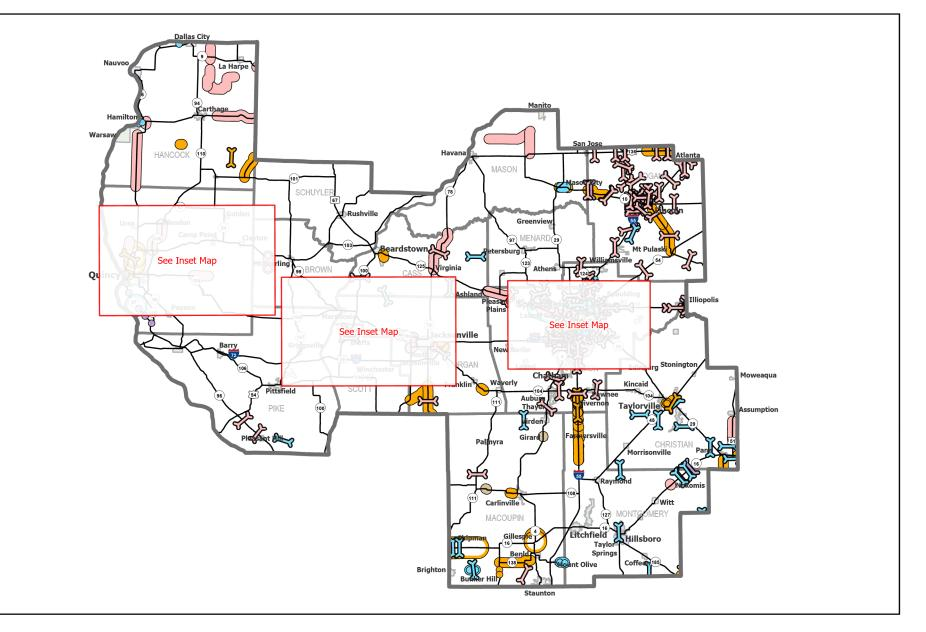
Route/ City	County	Location	Type Of Funds	Estimated Cost (Dollars)	Type of Work / TAMP	Project Nbr
VARIOUS SPRINGFIELD	SANGAMON	SPRINGFIELD-SANGAMON COUNTY TRANSPORTATION CENTER (Sec. # 20-00491-00-BR)	L	25,000,000	TRANSPORTATION CENTER MISCELLANEOUS	6-10872-0010
					MISCELLANEOUS IMPROVEME	NTS
VARIOUS	SANGAMON	VARIOUS LOCATIONS IN SANGAMON CO (Sec. # 18-00174-07-PP)	STP, L	2,055,000	COLD IN-PLACE RECYCLING	6-10826-0000
					PRESERVATION - PAVEMENTS	
W MAIN CROSS ST TAYLORVILLE	CHRISTIAN	SHUMWAY ST TO WEBSTER ST IN TAYLORVILLE (Sec. # 20-00065-00-RS)	STP, L	865,000	STANDARD OVERLAY PATCHING CURB AND GUTTER SIDEWALKS 0.24 Miles	6-10852-0000
					<b>REHABILITATION - PAVEMENTS</b>	
WOODSIDE RD	SANGAMON	0.2 MI E OF OLD CHATHAM RD TO E OF N LAKE RD (Bridges: 084-9950) (Sec. # 07-00090-08-FP)	STP, S, L	7,995,000	RR GRADE SEPARATION	6-10245-0030
					INITIAL CONSTRUCTION - BRID	GES
WOODSIDE RD IRON BRIDGE RD	SANGAMON	WOODSIDE RD: 0.2 MI E OF OLD CHATHAM RD TO E OF N LAKE RD; IRON BRIDGE RD: UP RR OVERPASS AT WOODSIDE RD TO 0.4 MI S IN SPRINGFIELD (Bridges: 084-9949) (Sec. # 07-00090-08-FP)	HPP, L	462,000	PAVING 1.53 Miles	6-10245-0200
					INITIAL CONSTRUCTION - PAVE	MENTS
		LOCAL ENGINEERING	PROJEC <sup>.</sup>	TS		
4TH ST PONTOOSUC	HANCOCK	AT SPILLING CREEK IN PONTOOSUC (Bridges: 034-6012) (Sec. # 20-00002-00-BR)	STP	80,000	P.E. (PHASE I)	6-10847-0001
		· ·			RECONSTRUCTION - BRIDGES	
8TH ST SPRINGFIELD	SANGAMON	AT SPRING CREEK 0.3 MI N OF VETERANS PKWY IN SPRINGFIELD (Bridges: 084-3222) (Sec. # 15-00483-00-BR)	STP	120,000	CONSTRUCTION ENGINEERING	6-10740-0003
		. ,			RECONSTRUCTION - BRIDGES	

**District 6** 

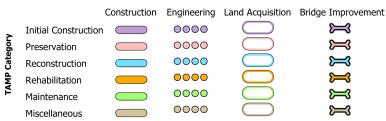
	County	Location	Of Funds	Cost (Dollars)	Type of Work / TAMP	Project Nbr
CH 4 IEWMANSVILLE RD	CASS	AT COX CREEK 1.5 MI SW OF NEWMANSVILLE (Bridges: 009-3017) (Sec. # 18-00080-00-BR)	STP	40,000	CONSTRUCTION ENGINEERING	6-10796-0003
					<b>RECONSTRUCTION - BRIDGES</b>	
CH 9 BUCKHORN RD	BROWN	US 24 TO 0.2 MI S OF 800 N RD (Sec. # 21-00078-00-SC)	STP, S	34,000	CONSTRUCTION ENGINEERING	6-10882-0003
					PRESERVATION - PAVEMENTS	
CH 9 RED BALL TRAIL	MONTGOMERY	AT E FORK SHOAL CREEK 3 MI S OF COFFEEN (Bridges: 068-3034) (Sec. # 15-00138-00-BR)	STP	77,000	CONSTRUCTION ENGINEERING	6-10739-0003
					<b>RECONSTRUCTION - BRIDGES</b>	
CH 12 BROADWELL RD	LOGAN	AT LAKE FORK CREEK 1 MI E OF BROADWELL (Bridges: 054-3052) (Sec. # 17-00091-01-BR)	STP	24,000	CONSTRUCTION ENGINEERING	6-10800-0003
					RECONSTRUCTION - BRIDGES	
CH 14 BRIGHTON- BUNKER HILL RD	MACOUPIN	FOSTERBURG RD TO SHIPMAN CUTOFF RD (Bridges: 059-3009) (Sec. # 01-00080-00-FP)	STP	280,000	CONSTRUCTION ENGINEERING	6-10059-0003
					RECONSTRUCTION - PAVEMEN	TS
CH 16 WALSHVILLE RD	MACOUPIN	MT. OLIVE ECL TO MONTGOMERY CO LINE (Sec. # 21-00105-00-FP)	STP	80,000	CONSTRUCTION ENGINEERING	6-10881-0003
					RECONSTRUCTION - PAVEMEN	TS
CH 19	HANCOCK	AT PANTHER CREEK 4 MI W OF PLYMOUTH (Bridges: 034-3190) (Sec. # 21-00139-00-BR)	STP, S	25,000	CONSTRUCTION ENGINEERING	6-10879-0003
					REHABILITATION - BRIDGES	
CH 28 NAYNESVILLE RD	LOGAN	AT KICKAPOO CREEK (Bridges: 054-3054) (Sec. # 21-00097-03-BR)	STP	120,000	P.E. (PHASE I) P.E. (PHASE II)	6-10880-0001
					<b>RECONSTRUCTION - BRIDGES</b>	
CH 37 NINE MILE RD	MACOUPIN	AT SUGAR CREEK 3.8 MI W OF VIRDEN (Bridges: 059-5001) (Sec. # 07-00091-00-BR)	STP	42,000	CONSTRUCTION ENGINEERING	6-10350-0003
					<b>RECONSTRUCTION - BRIDGES</b>	
E 1025 N RD	CHRISTIAN	AT BRUSH CREEK 1.5 MI NE OF CLARKSDALE (Bridges: 011-3179) (Sec. # 08-05110-00-BR)	STP	32,000	CONSTRUCTION ENGINEERING	6-10397-0003
					<b>RECONSTRUCTION - BRIDGES</b>	

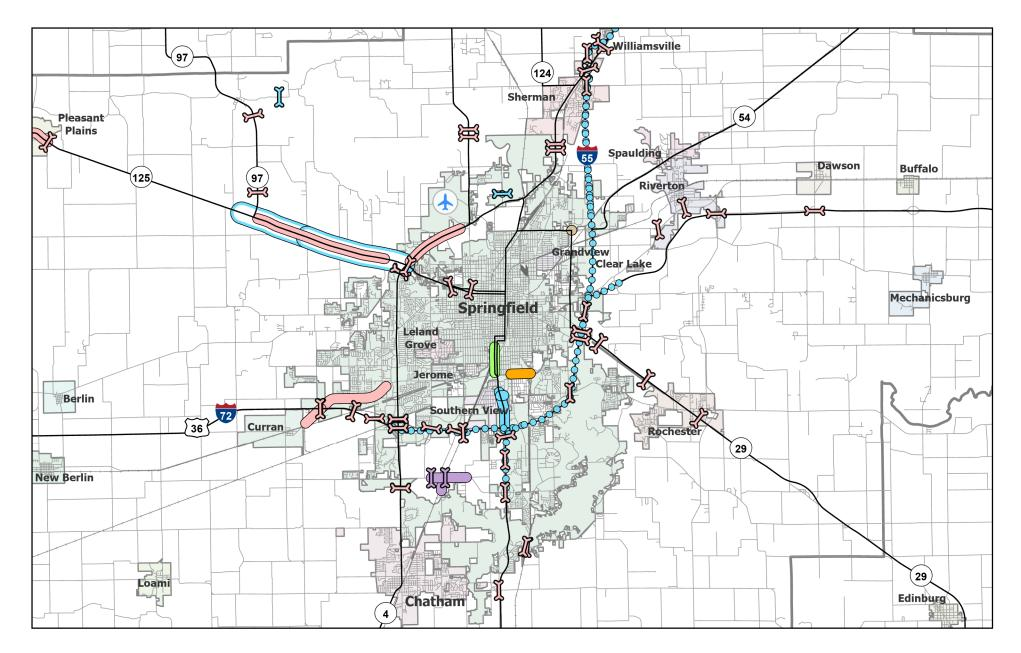
**District 6** 

Route/ City	County	Location	Type Of Funds	Estimated Cost (Dollars)	Type of Work / TAMP	Project Nbr
HALL RD	CASS	AT LITTLE INDIAN CREEK 2 MI SW OF PHILADELPHIA (Bridges: 009-3555) (Sec. # 12-09115-00-BR)	STP	32,000	CONSTRUCTION ENGINEERING	6-10522-0003
					<b>RECONSTRUCTION - BRIDGES</b>	]
N 24TH AVE	CHRISTIAN MONTGOMERY	AT BEAR CREEK 2.5 MI E OF HARVEL (Bridges: 011-3076) (Sec. # 00-06112-00-BR)	STP	32,000	CONSTRUCTION ENGINEERING	6-10012-0003
		(Sec. # 00-00112-00-BR)			RECONSTRUCTION - BRIDGES	1
N 700 E RD	CHRISTIAN	AT ACHENBACH BRANCH 3.5 MI N OF PALMER (Bridges: 011-3276) (Sec. # 06-02110-00-BR)	STP	32,000	CONSTRUCTION ENGINEERING	6-10319-0003
					<b>RECONSTRUCTION - BRIDGES</b>	]
SEWARD ST HILLSBORO	MONTGOMERY	AT DITCH 0.1 MI W OF ICE PLANT RD IN HILLSBORO (Bridges: 068-6004) (Sec. # 20-00033-00-BR)	STP	32,000	CONSTRUCTION ENGINEERING	6-10857-0003
					<b>RECONSTRUCTION - BRIDGES</b>	]
STAUNTON- BUNKER HILL RD	MACOUPIN	AT WEST FORK CAHOKIA CREEK 4 MI W OF STAUNTON (Bridges: 059-3235) (Sec. # 19-00102-00-BR)	STP	16,000	CONSTRUCTION ENGINEERING	6-10855-0003
					PRESERVATION - BRIDGES	
UNION ST NEBO	ΡΙΚΕ	AT SPRING CREEK 0.4 MI S OF W BRIDGE ST IN NEBO (Bridges: 075-3191) (Sec. # 16-00001-00-BR)	STP, S	80,000	CONSTRUCTION ENGINEERING	6-10785-0003
					RECONSTRUCTION - BRIDGES	
VARIOUS	HANCOCK	VARIOUS LOCATIONS IN HANCOCK CO (Sec. # 22-00113-07-BI)	STP, S	70,000	P.E. (BRIDGE INSPECTION)	6-10883-0000
					MISCELLANEOUS IMPROVEME	NTS
W MAIN CROSS ST TAYLORVILLE	CHRISTIAN	SHUMWAY ST TO WEBSTER ST IN TAYLORVILLE (Sec. # 20-00065-00-RS)	STP	48,000		6-10852-0003
					REHABILITATION - PAVEMENTS	



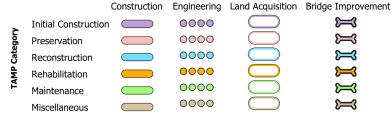


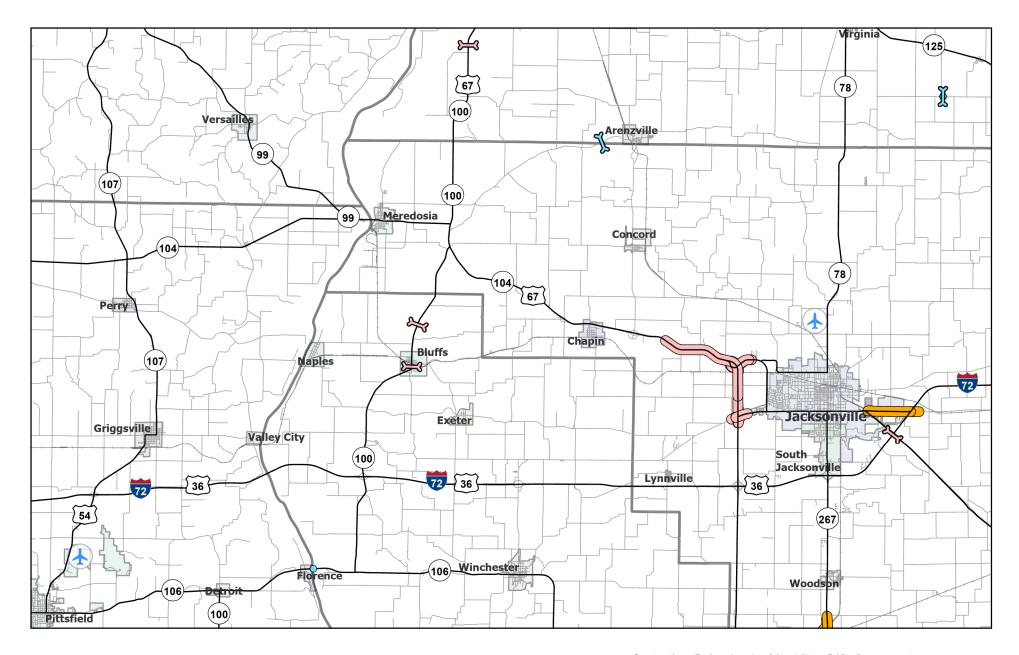




SPRINGFIELD AND VICINITY





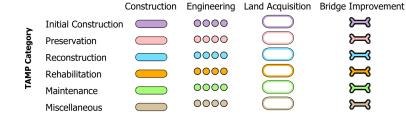


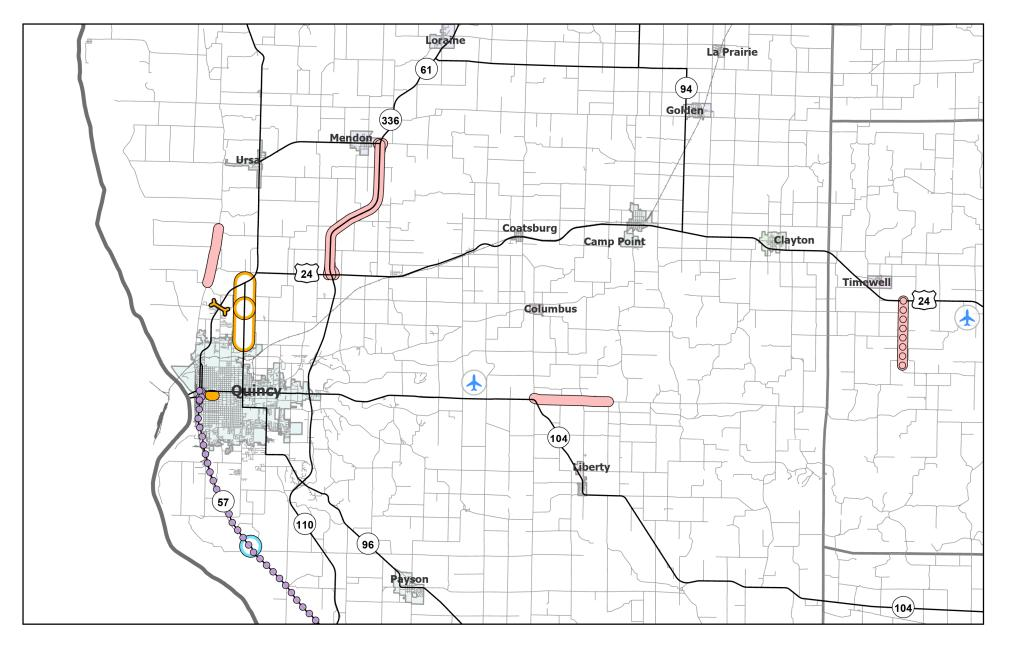
Airport 🔥

County

## DISTRICT 6

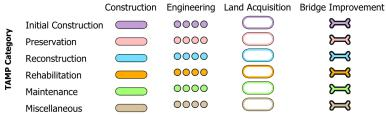
**JACKSONVILLE - PITTSFIELD AND VICINITY** 





#### **QUINCY AND VICINITY**





# REGION 4 DISTRICT 7

#### **District 7**

Route/ City County Location	Type Of Funds	Estimated Cost (Dollars)	Type of Work / TAMP	Project Nbr
--------------------------------	---------------------	--------------------------------	---------------------	-------------

#### STATE CONSTRUCTION PROJECTS

Interstates
-------------

I 57	EFFINGHAM	N TRI-LEVEL TO SHELBY CO LINE	NHPP, S	4,710,000	SMART OVERLAY 4.18 Miles PRESERVATION - PAVEMENTS	7-52761-0000
I 64	WAYNE	VARIOUS STRUCTURES (Bridges: 096-0041, 096-0042, 096-0043, 096-0044, 096-0045, 096-0046, 096-0047, 096-0048)	NHPP, S	5,840,000	BRIDGE DECK OVERLAY BRIDGE JOINT REPLACE/REPAIR BRIDGE DECK REPAIRS PRESERVATION - BRIDGES	7-52673-0000
I 70 VANDALIA	FAYETTE	UNDER US 40 AT VANDALIA INTCHG (Bridges: 026-0087)	NHPP, S	430,000	BRIDGE JOINT REPLACE/REPAIR BRIDGE REPAIR PRESERVATION - BRIDGES	7-50368-0500
I 70 (WESTBOUND)	FAYETTE	CAMP CREEK 2 MI E OF VANDALIA (Bridges: 026-0020, 026-0019)	NHPP, S	2,750,000	BRIDGE DECK OVERLAY BRIDGE JOINT REPLACE/REPAIR BRIDGE DECK REPAIRS PRESERVATION - BRIDGES	7-79290-0000
I 70 MONTROSE	EFFINGHAM	1 MI E OF I-57 INTCHG TO CUMBERLAND CO LINE (Bridges: 025-0016, 025-0017, 025-0051, 025-0052, 025-0062, 025-0064, 025-8701, 025-8703, 025-8814)	NHPP, S	49,960,000	RUBBLIZATION BRIDGE SUPERSTRUCTURE RAMP REPAIR BRIDGE DECK REPAIRS BRIDGE REPAIR CULVERT REHABILITATION CULVERT REPAIR 7.82 Miles	7-50311-4000
1 70	CLARK	2 MI E OF CUMBERLAND CO LINE TO 0.3 MI W OF MARTINSVILLE	NHPP, S	15,650,000	RECONSTRUCTION - PAVEMEN DESIGNED OVERLAY RESURFACING (INT-3RD) 5.11 Miles REHABILITATION - PAVEMENTS	TS 7-94000-0000

Page 7-2

**District 7** 

Route/ City	County	Location	Type Of Funds	Estimated Cost (Dollars)	Type of Work / TAMP	Project Nbr
I 72 US 36	MACON	SANGAMON CO LINE TO 1.4 MI W OF US 51 W OF DECATUR	HIP, NHPP, S	21,360,000	DESIGNED OVERLAY RESURFACING (INT-2ND) RAMP REPAIR 9.32 Miles	7-50863-0000
					REHABILITATION - PAVEMENTS	
I 72 US 51	MACON	OVER N WYCKLES RD 2 MI N OF HARRISTOWN (Bridges: 058-0072)	NHPP, S	830,000	BRIDGE DECK OVERLAY BRIDGE JOINT REPLACE/REPAIR BRIDGE REPAIR PRESERVATION - BRIDGES	7-52738-0000
U.S. Routes						
US 36 LONG CREEK	MACON MOULTRIE	0.4 MI E OF AIRPORT RD IN DECATUR TO 0.2 MI W OF ILL 32	NHPP, S	5,260,000	STANDARD OVERLAY 8.32 Miles	7-50913-0000
					<b>REHABILITATION - PAVEMENTS</b>	]
US 36 HAMMOND	MOULTRIE	0.2 MI W OF ILL 32 TO DOUGLAS CO LINE (Bridges: 070-8612, 070-8613, 070-8306)	NHPP, S	10,290,000	DESIGNED OVERLAY CULVERT REPLACEMENT 13.35 Miles	7-52743-0000
					<b>REHABILITATION - PAVEMENTS</b>	1
US 36	MOULTRIE	W OKAW RIVER TRIB 6 MI W OF HAMMOND, DITCH #3 2.6 MI W OF HAMMOND & HAMMOND MUTUAL DITCH 0.5 MI E OF HAMMOND (Bridges: 070-0043, 070-0047, 070-0048)	NHPP, S	500,000	BRIDGE DECK OVERLAY	7-52743-0500
					PRESERVATION - BRIDGES	
US 40 VANDALIA	FAYETTE	0.5 MI W OF I-70 INTCHG TO ILL 185 IN VANDALIA & INTCHG RAMPS	STP, NHPP, S	2,130,000	DESIGNED OVERLAY 3.36 Miles	7-50368-0000
					REHABILITATION - PAVEMENTS	
US 40 ILL 33 FAYETTE AVE EFFINGHAM	EFFINGHAM	W OF RANEY ST TO BANKER ST IN EFFINGHAM	S	2,000,000	UTILITY ADJUSTMENT	7-80450-0102
					RECONSTRUCTION - PAVEMEN	TS
US 40	CUMBERLAND	BIG MUDDY CREEK 1.3 MI E OF WOODBURY (Bridges: 018-0007)	STP, S	520,000	BRIDGE DECK REPAIRS	7-52739-0000
					PRESERVATION - BRIDGES	
US 40 CASEY	CLARK	CUMBERLAND CO LINE TO ILL 49	STP, S	950,000	DESIGNED OVERLAY 1.54 Miles	7-50273-0000
					REHABILITATION - PAVEMENTS	

District 7

		District 1				
Route/ City	County	Location	Type Of Funds	Estimated Cost (Dollars)	Type of Work / TAMP	Project Nbr
US 45 3RD ST EFFINGHAM	EFFINGHAM	S OF I-57/70 RAMP (EB) TO US 40	NHPP, S	1,910,000	DESIGNED OVERLAY ADA IMPROVEMENTS 1.59 Miles	7-50896-0000
					<b>REHABILITATION - PAVEMENTS</b>	
US 50 US 45 FLORA	CLAY	US 45 W OF FLORA TO 2.5 MI E	NHPP, S	6,200,000	DESIGNED OVERLAY 6.43 Miles	7-50930-0000
I LOIVA					REHABILITATION - PAVEMENTS	
US 50 OLNEY NOBLE	RICHLAND	1.6 MI E OF CLAY CO LINE TO 0.6 MI W OF STE MARIE RD	NHPP, S	10,750,000	DESIGNED OVERLAY 11.73 Miles	7-50395-0000
NODEL					REHABILITATION - PAVEMENTS	
US 50 LAWRENCEVILLE	LAWRENCE	OVER STATE ST IN LAWRENCEVILLE (Bridges: 051-0010)	NHPP, S	1,740,000	BRIDGE NEW DECK	7-50269-0000
					REHABILITATION - BRIDGES	
US 51 US 40 ILL 185	FAYETTE	US 51: US 40 / ILL 185 E OF VANDALIA TO SHOBONIER SPUR & US 40 / ILL 185: KASKASKIA RIVER BRIDGE TO 0.1 MI E OF US 51	NHPP, STP, S	6,140,000	DESIGNED OVERLAY CULVERT REPLACEMENT 7.38 Miles	7-50937-0000
		(Bridges: 026-8648)				_
					REHABILITATION - PAVEMENTS	
Illinois Routes						
ILL 1	CRAWFORD	SUGAR CREEK 1 MI N OF LAWRENCE CO LINE (Bridges: 017-0005)	NHPP, S	2,660,000	BRIDGE REPLACEMENT	7-78190-0000
					RECONSTRUCTION - BRIDGES	
ILL 1	LAWRENCE	BIG SLOUGH 5 MI S OF LAWRENCEVILLE (Bridges: 051-0008)	NHPP, S	990,000	BRIDGE REPLACEMENT	7-50268-0000
					RECONSTRUCTION - BRIDGES	
ILL 16 ILL 128 TOWER HILL SHELBYVILLE	SHELBY	CHRISTIAN CO LINE TO SHELBY CO AIRPORT RD (Bridges: 087-0004, 087-8660)	NHPP, S	7,630,000	DESIGNED OVERLAY CULVERT REPLACEMENT BRIDGE DECK OVERLAY BRIDGE DECK REPAIRS 10.46 Miles	7-50910-0000
					REHABILITATION - PAVEMENTS	
ILL 16 MATTOON	COLES	US 45 (S) IN MATTOON TO 0.1 MI E OF SWORDS DR	NHPP, S	3,390,000	DESIGNED OVERLAY ADA IMPROVEMENTS 2.56 Miles	7-50894-0000
					REHABILITATION - PAVEMENTS	

District 7

Route/	County	Location	Type Of	Estimated Cost	Turne of Mork ( TAMP	Project Nbr
City	County	Location	Funds	(Dollars)	Type of Work / TAMP	Project NDr
ILL 16 CHARLESTON AVE MATTOON	COLES	US 45 (S) TO LOGAN AVE IN MATTOON	HSIP, S	1,760,000	TRAF SIGNAL REPLACEMENT SAFETY IMPROVEMENTS	
					MISCELLANEOUS IMPROVEME	NTS
ILL 32	MOULTRIE	ILL 133 IN LOVINGTON TO ILL 121	STP, S	2,620,000	SMART OVERLAY 7.41 Miles	7-52775-0000
					PRESERVATION - PAVEMENTS	
ILL 32	MOULTRIE	0.4 MI N TO 0.1 MI N OF BRUCE-FINDLAY RD & 0.1 MI S OF BRUCE-FINDLAY RD TO SHELBY CO LINE	STP, S	1,190,000	STANDARD OVERLAY 2.28 Miles	7-51010-0000
					REHABILITATION - PAVEMENTS	;
ILL 33	LAWRENCE	1300N TO WESTPORT	HSIP, S	300,000	TREE REMOVAL	7-76910-8713
					MISCELLANEOUS IMPROVEME	NTS
ILL 49	COLES	ILL 16 TO CLARK CO LINE	STP, S	1,500,000	SMART OVERLAY 4.40 Miles	7-52778-0000
					PRESERVATION - PAVEMENTS	]
ILL 105 DECATUR	MACON	AT 24TH ST	STP, S	250,000	TRAF SIGNAL REPLACEMENT	7-51450-0800
					MISCELLANEOUS IMPROVEME	NTS
ILL 105 DECATUR	MACON	WILLIAM ST BRIDGE (LAKE DECATUR) IN DECATUR (Bridges: 058-0048, 058-0047)	STP, S	9,210,000	BRIDGE SUPERSTRUCTURE	7-50294-0000
		(Bhages: 000-00+0, 000-00+7)			REHABILITATION - BRIDGES	
ILL 121 MT ZION DECATUR	MACON	US 36 TO MT ZION SCL	HSIP, S	1,540,000	TRAF SIGNAL MODERNIZATION TRAF SIGNAL REPLACEMENT SAFETY IMPROVEMENTS	7-76910-8724
LONG CREEK					MISCELLANEOUS IMPROVEME	NTS
ILL 128	MOULTRIE	CREEK 3.1 MI S OF DALTON CITY	STP, S	370,000	BRIDGE SUPERSTRUCTURE	7-50351-0000
	MACON	(Bridges: 070-0038)	ž	·		
					REHABILITATION - BRIDGES	
ILL 128	MOULTRIE SHELBY	BETHANY BLKTP TO FINDLAY RD	STP, S	6,210,000	DESIGNED OVERLAY 7.01 Miles	7-50231-0000
	SHELDI				REHABILITATION - PAVEMENTS	

District 7

Route/ City	County	Location	Type Of Funds	Estimated Cost (Dollars)	Type of Work / TAMP	Project Nbr
ILL 128	EFFINGHAM	BIG MOCCASIN CREEK 4.3 MI S OF ILL 33 (Bridges: 025-0065)	STP, S	1,390,000	BRIDGE REPLACEMENT	7-50317-0000
					<b>RECONSTRUCTION - BRIDGES</b>	
ILL 130 GREENUP	CUMBERLAND	MARY LN IN GREENUP TO JASPER CO LINE	STP, S	2,030,000	SMART OVERLAY 5.59 Miles	7-52776-0000
					PRESERVATION - PAVEMENTS	]
ILL 130 ILL 250 OLNEY	RICHLAND	S OF W NORTH ST TO 0.1 MI N OF US 50 IN OLNEY	STP, S	790,000	DESIGNED OVERLAY 0.70 Miles	7-50931-0000
OLINE I					<b>REHABILITATION - PAVEMENTS</b>	7
ILL 185 VANDALIA	FAYETTE	MONTGOMERY CO LINE TO US 40 IN VANDALIA	NHPP, S	6,190,000	STANDARD OVERLAY 8.86 Miles	7-50854-0000
					<b>REHABILITATION - PAVEMENTS</b>	
Other Roads & Stre	<u>ets</u>					
900 N	COLES	RILEY CREEK 3 MI W OF CHARLESTON (Bridges: 015-0068)	STP, S	1,690,000	BRIDGE REPLACEMENT	7-50889-0000
					<b>RECONSTRUCTION - BRIDGES</b>	
DEWITT AVE MATTOON	COLES	LOGAN AVE TO LERNA RD	STP, S	590,000	SMART OVERLAY 2.26 Miles	7-52777-0000
					PRESERVATION - PAVEMENTS	]
OLD US 51 BUS ELWIN RD DECATUR	MACON	CLEVELAND AVE IN DECATUR TO US 51 1.9 MI S OF ELWIN RD	NHPP, S	7,980,000	DESIGNED OVERLAY 6.08 Miles	7-60001-4000
DEGRICIC					<b>REHABILITATION - PAVEMENTS</b>	7
OLD US 51 BUS DECATUR	MACON	OVER ILL 105 IN DECATUR (Bridges: 058-0007, 058-0008)	NHPP, S	630,000	BRIDGE JOINT REPLACE/REPAIR BRIDGE DECK OVERLAY PRESERVATION - BRIDGES	7-60001-4500
VARIOUS	DISTRICT-WIDE	TREE MITIGATION	S	20,000	MISCELLANEOUS MISCELLANEOUS IMPROVEME	7-76950-2022 NTS

District 7

Route/ City	County	Location	Type Of Funds	Estimated Cost (Dollars)	Type of Work / TAMP	Project Nbr
VARIOUS	EFFINGHAM FAYETTE	BRIDGE DECK SEALING (Bridges: 025-0001, 025-0002, 025-0007, 025-0008, 025-0018, 025-0019, 025-0034, 025-0042, 025-0067, 025-0068, 025-0069, 025-0070, 025-0071, 025-0072, 025-0099, 025-0100, 025-0102, 025-0106, 025-0107, 025-0108, 025-0111, 025-0112, 026-0003, 026-0004, 026-0005, 026-0006, 026-0007, 026-0008, 026-0009, 026-0010, 026-0013, 026-0014, 026-0022, 026-0023, 026-0024, 026-0055, 026-0071, 026-0083, 026-0084, 026-0102, 026-0103)	STP, S	215,000	BRIDGE DECK SEALING	7-50355-2022
VARIOUS	EFFINGHAM FAYETTE	BRIDGE DECK SEALING (Bridges: 025-0030, 025-0031, 025-0077, 025-0078, 025-0079, 025-0080, 025-0081, 025-0082, 025-0092, 025-0093, 025-0096, 025-0097, 025-0098, 025-0101, 025-0105, 025-2022, 025-6004, 026-0028, 026-0033, 026-0034, 026-0037, 026-0042, 026-0043, 026-0044, 026-0045, 026-0046, 026-0048, 026-0086, 026-0089, 026-0090, 026-0091, 026-0092, 026-0093, 026-0094, 026-0095, 026-0096, 026-0097, 026-0098, 026-0100, 026-0101, 026-0104)	STP, S	135,000	PRESERVATION - BRIDGES	7-50355-2122
VARIOUS	DISTRICT-WIDE	DISTRICT MISCELLANEOUS	S	220,000	MISCELLANEOUS PROJECTS MISCELLANEOUS IMPROVEMI	7-76908-2022 ENTS
VARIOUS	DISTRICT-WIDE	MISCELLANEOUS UTILITY ADJUSTMENTS	S	200,000	UTILITY ADJUSTMENT MISCELLANEOUS IMPROVEMI	7-84100-2022 ENTS
VARIOUS	DISTRICT-WIDE	MISCELLANEOUS RAILROAD FLAGGERS	S	200,000	RR FLAGGER MISCELLANEOUS IMPROVEMI	7-88000-2022 ENTS

#### **District 7**

			Туре	Estimated		
Route/ City	County	Location	Of Funds	Cost (Dollars)	Type of Work / TAMP	Project Nbr
		STATE ENGINEERING	PROJECT	S		
Interstates						
I 70 ALTAMONT	EFFINGHAM	ABANDONED RR BRIDGE AT ALTAMONT TO 0.8 MI E OF ALTAMONT INTCHG (Bridges: 025-0005, 025-0006, 025-0007, 025-0008)	NHPP, S	600,000	P.E. (PHASE I) P.E. (PHASE II) P.E. (CONSULTANT TSL) P.E. (CONSULTANT PLANS)	7-50215-5300
1 70	EFFINGHAM		6	500.000	RECONSTRUCTION - PAVEMEN	
MONTROSE	EFFINGHAM	1 MI E OF I-57 INTCHG TO CUMBERLAND CO LINE	S	520,000	P.E. (PHASE II)	7-50311-4301
					RECONSTRUCTION - PAVEMEN	
1 70	CLARK	E LITTLE CREEK 2.5 MI E OF ILL 1 (Bridges: 012-0006, 012-0007)	NHPP, S	300,000	P.E. (PHASE I) P.E. (PHASE II) P.E. (CONSULTANT TSL) P.E. (CONSULTANT PLANS) REHABILITATION - BRIDGES	7-52718-0300
U.S. Routes						
US 50	LAWRENCE	RED SKELTON WABASH RIVER BRIDGES AT VINCENNES, INDIANA (Bridges: 051-9900, 051-9901)	NHPP, S	255,000	P.E. (PHASE II) PRESERVATION - BRIDGES	7-73980-0301
Other Roads & S	treets					
OLD US 51 BUS N MAIN ST FRANKLIN ST N WATER ST DECATUR	MACON	ILL 121 TO US 36 IN DECATUR	NHPP, S	2,400,000	P.E. (PHASE I) P.E. (PHASE II)	7-50874-0302
DECALOR					REHABILITATION - PAVEMENTS	
VARIOUS	DISTRICT-WIDE	ON-CALL ENGINEERING	S	500,000	P.E. (PHASE I) P.E. (PHASE II) PRELIMINARY ENGINEERING	7-80621-0431
					MISCELLANEOUS IMPROVEME	NTS

District 7

Route/ City	County	Location	Type Of Funds	Estimated Cost (Dollars)	Type of Work / TAMP	Project Nbr
VARIOUS	DISTRICT-WIDE	ON-CALL ENGINEERING	S	500,000	P.E. (PHASE I) P.E. (PHASE II) PRELIMINARY ENGINEERING P.E. (CONSULTANT TSL) P.E. (CONSULTANT PLANS) MISCELLANEOUS IMPROVEME	7-80621-0435
VARIOUS	DISTRICT-WIDE	ON-CALL ENGINEERING	S	500,000	P.E. (PHASE I) P.E. (PHASE II) PRELIMINARY ENGINEERING P.E. (CONSULTANT TSL) P.E. (CONSULTANT PLANS) MISCELLANEOUS IMPROVEME	7-80621-0449
VARIOUS	DISTRICT-WIDE	ON-CALL ENGINEERING	S	500,000	P.E. (PHASE I) P.E. (PHASE II) PRELIMINARY ENGINEERING P.E. (CONSULTANT TSL) P.E. (CONSULTANT PLANS) MISCELLANEOUS IMPROVEME	7-80621-0450
VARIOUS	DISTRICT-WIDE	ON-CALL ENGINEERING	S	500,000	P.E. (PHASE I) P.E. (PHASE II) PRELIMINARY ENGINEERING P.E. (CONSULTANT TSL) P.E. (CONSULTANT PLANS) MISCELLANEOUS IMPROVEME	7-80621-0464
VARIOUS	DISTRICT-WIDE	ON-CALL ENGINEERING	S	500,000	CONSTRUCTION ENGINEERING MISCELLANEOUS IMPROVEME	7-80621-0439

#### STATE LAND ACQUISITION PROJECTS

Other Roads & Stree	<u>ets</u>						
VARIOUS	DISTRICT-WIDE	MISCELLANEOUS LAND ACQUISITION	S	400,000	LAND ACQUISITION	7-76920-202	2
					MISCELLANEOUS IMPROVEM	IENTS	

#### District 7

Route/ City	County	Location	Type Of Funds	Estimated Cost (Dollars)	Type of Work / TAMP	Project Nbr
		LOCAL CONSTRUCTION	N PROJE	CTS		
ILL 130 WEST ST OLNEY	RICHLAND	PARKER ST TO NORTH AVE (Sec. # 18-00083-00-SW)	L	357,000	SIDEWALKS SAFETY IMPROVEMENTS	7-10950-0000
					MISCELLANEOUS IMPROVEME	NTS
1000 N RD	SHELBY	AT JORDAN CREEK 3.4 MI SE OF SHELBYVILLE (Bridges: 087-3337) (Sec. # 18-20122-00-BR)	STP, L	300,000	BRIDGE REPLACEMENT	7-10906-0000
		<b>`</b>			RECONSTRUCTION - BRIDGES	
1200 E RD TOLEDO	CUMBERLAND	3.5 MI N OF NCL OF TOLEDO TO NCL OF TOLEDO (Sec. # 20-00083-00-FP)	STP, S	1,200,000	RECONSTRUCTION 3.50 Miles	7-10910-0000
		(,			RECONSTRUCTION - PAVEMEN	ITS
150 E RD	LAWRENCE	AT BUGABOO CREEK 4.8 MI S OF CHAUNCEY (Bridges: 051-3049) (Sec. # 18-08137-00-BR)	STP, L	500,000	BRIDGE REPLACEMENT	7-10880-0000
		· · ·			RECONSTRUCTION - BRIDGES	
1900 E RD	LAWRENCE	1150 N RD TO SUN & SAND DR (Sec. # 19-00126-00-RS)	STP, S, L	609,000	STANDARD OVERLAY 1.81 Miles	7-10903-0000
					REHABILITATION - PAVEMENTS	6
2500 E RD	WAYNE	AT POND CREEK DRAINAGE DITCH 3 MI SW OF GOLDEN GATE (Bridges: 096-3204) (Sec. # 19-15146-00-BR)	STP, L	500,000	BRIDGE REPLACEMENT	7-10907-0000
		(			RECONSTRUCTION - BRIDGES	
675 N RD	MOULTRIE	AT WHITLEY CREEK 2.5 MI N OF GAYS (Bridges: 070-4806) (Sec. # 94-08111-00-BR)	STP, L	390,000	BRIDGE REPLACEMENT	7-10848-0000
		·····			RECONSTRUCTION - BRIDGES	
CH 4 BRUCE FINDLAY RD	SHELBY MOULTRIE	0.3 MI E OF 2500 E RD TO ILL 32 (Sec. # 20-00031-00-SD)	STP, S, L	648,000	SAFETY IMPROVEMENTS	7-10931-0000
					MISCELLANEOUS IMPROVEME	NTS

District 7

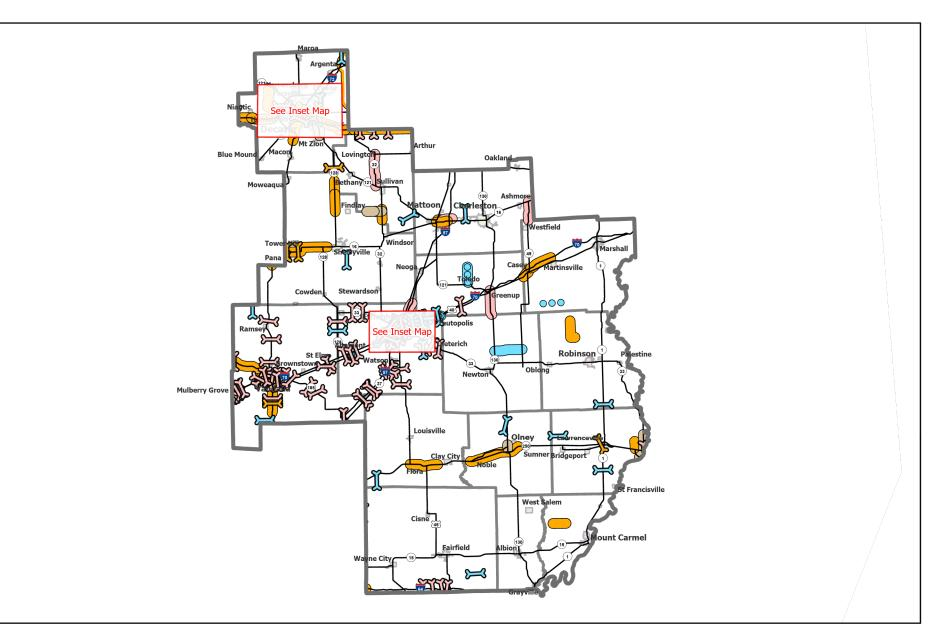
		District				
Route/ City	County	Location	Type Of Funds	Estimated Cost (Dollars)	Type of Work / TAMP	Project Nbr
CH 6 N 700 ST	CRAWFORD	ANNAPOLIS RD TO N 800TH ST (CH 13) (Sec. # 19-00105-00-RS)	STP, L	1,000,000	STANDARD OVERLAY 4.81 Miles	7-10861-0000
					REHABILITATION - PAVEMENTS	
CH 12 WABASH 17 AVE	WABASH	E 400 RD TO E 700 RD (Sec. # 20-00085-00-RS)	S	103,000	STANDARD OVERLAY 3.01 Miles	7-10932-0000
					REHABILITATION - PAVEMENTS	
CH 16 E 1000TH AVE	EFFINGHAM	AT BISHOP CREEK 3 MI W OF DIETERICH (Bridges: 025-3024) (Sec. # 17-00098-00-BR)	STP, L	600,000	BRIDGE REPLACEMENT	7-10840-0000
					RECONSTRUCTION - BRIDGES	]
CH 24 REA'S BRIDGE RD DECATUR	MACON	AT LAKE DECATUR N OF US 36 (W AND E SIDE) (Bridges: 058-3032, 058-3033) (Sec. # 12-00251-00-BR)	STP, HPP, L	15,848,000	BRIDGE REPLACEMENT	7-10673-0000
					<b>RECONSTRUCTION - BRIDGES</b>	]
CH 38 E WASHINGTON ST RD	MACON	AT FRIENDS CREEK 4.9 MI NE OF ARGENTA (Bridges: 058-3185) (Sec. # 13-00261-00-BR)	STP, L	300,000	BRIDGE REPLACEMENT	7-10882-0000
					<b>RECONSTRUCTION - BRIDGES</b>	]
DEWITT AVE MATTOON	COLES	14TH ST TO LOGAN ST (Sec. # 19-00309-00-RS)	STP, L	1,300,000	STANDARD OVERLAY 1.11 Miles	7-10925-0000
					REHABILITATION - PAVEMENTS	
E 1400 AVE	JASPER	ILL 130 TO ILL 49 (Sec. # 20-00137-00-FP)	S, L	700,000	RECONSTRUCTION 6.40 Miles	7-10901-0000
					RECONSTRUCTION - PAVEMEN	ITS
E 3200 AVE	FAYETTE	AT RAMSEY CREEK 3.5 MI NW OF RAMSEY (Bridges: 026-3039) (Sec. # 17-09121-00-BR)	STP, L	600,000	BRIDGE REPLACEMENT	7-10833-0000
		(,			RECONSTRUCTION - BRIDGES	]
HONEY LOCUST LN	CLAY	AT UNNAMED CREEK 0.5 MI W OF XENIA (Bridges: 013-3127) (Sec. # 04-12114-00-BR)	STP, L	265,000	BRIDGE REPLACEMENT	7-10320-0000
		`````			RECONSTRUCTION - BRIDGES	]
KENNEY RD	MACON	ILLINIWICK RD TO DAMON RD (Sec. # 20-00301-00-PV)	STP, L	2,500,000	STANDARD OVERLAY 4.75 Miles	7-10905-0000
					REHABILITATION - PAVEMENTS	

District 7

Route/ City	County	Location	Type Of Funds	Estimated Cost (Dollars)	Type of Work / TAMP	Project Nbr
MT GILEAD LN	RICHLAND	AT FOX RIVER 2.5 MI SW OF DUNDAS (Bridges: 080-3127) (Sec. # 05-00113-00-BR)	STP, S, L	1,200,000	BRIDGE REPLACEMENT	7-10377-0000
					RECONSTRUCTION - BRIDGES	]
N 725 ST	FAYETTE	AT STEVE BRANCH 3 MI SW OF SHOBONIER (Bridges: 026-3091) (Sec. # 19-05125-00-BR)	STP, L	290,000	BRIDGE REPLACEMENT	7-10878-0000
		``````````````````````````````````````			RECONSTRUCTION - BRIDGES	]
VARIOUS	FAYETTE	VARIOUS LOCATIONS IN FAYETTE CO (Sec. # 21-00130-00-MS)	STP, S	450,000	SCOUR MITIGATION	7-10928-0000
					PRESERVATION - BRIDGES	
		LOCAL ENGINEERING	PROJEC <sup>.</sup>	TS		
13TH ST WABASH CANNON BALL RD ST. FRANCISVILLE	LAWRENCE	13TH ST: AT CONRAIL RR; WABASH CANNON BALL RD: AT WABASH RIVER (Bridges: 051-9906, 051-6008, 051-6009, 051-6011) (Sec. # 20-00021-00-BI)	STP	112,000	P.E. (BRIDGE INSPECTION)	7-10930-0000
					MISCELLANEOUS IMPROVEME	NTS
1200 E RD TOLEDO	CUMBERLAND	3.5 MI N OF NCL OF TOLEDO TO NCL OF TOLEDO (Sec. # 20-00083-00-FP)	S	30,000	P.E. (PHASE I) P.E. (PHASE II)	7-10910-0001
					RECONSTRUCTION - PAVEMEN	ITS
150 E RD	LAWRENCE	AT BUGABOO CREEK 4.8 MI S OF CHAUNCEY (Bridges: 051-3049) (Sec. # 18-08137-00-BR)	STP	24,000	CONSTRUCTION ENGINEERING	7-10880-0003
		(,			RECONSTRUCTION - BRIDGES	]
CAMPGROUND LN	CLAY	AT BUSH CREEK 1 MI E OF XENIA (Bridges: 013-3153) (Sec. # 19-00096-00-BR)	STP	32,000	P.E. (PHASE I) P.E. (PHASE II)	7-10884-0001
		(Sec. # 10-00000-00-Eik)			RECONSTRUCTION - BRIDGES	]
E 400TH RD	CLARK	N 420TH ST TO N 820TH ST (Sec. # 20-00289-00-RS)	STP	120,000	P.E. (PHASE I) P.E. (PHASE II)	7-10923-0001
					RECONSTRUCTION - PAVEMEN	ITS
FORD AVE EXT EFFINGHAM	EFFINGHAM	0.3 MI E OF CHARLOTTE ST TO 4TH ST (Sec. # 21-00146-02-PV)	STP	261,000	P.E. (PHASE I) P.E. (PHASE II) INITIAL CONSTRUCTION - PAVE	7-10926-0001
					INITIAL CONSTRUCTION - PAVE	

**District 7** 

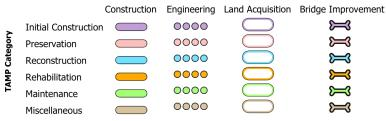
Route/ City	County	Location	Type Of Funds	Estimated Cost (Dollars)	Type of Work / TAMP	Project Nbr
HONEY LOCUST LN	CLAY	AT UNNAMED CREEK 0.5 MI W OF XENIA (Bridges: 013-3127) (Sec. # 04-12114-00-BR)	STP	16,000	CONSTRUCTION ENGINEERING	7-10320-0003
					RECONSTRUCTION - BRIDGES	6
N 400 ST	EFFINGHAM	AT WOLF CREEK 2.5 MI NE OF BEECHER CITY (Bridges: 025-3061) (Sec. # 21-05108-00-BR)	STP	36,000	P.E. (PHASE I) P.E. (PHASE II)	7-10927-0001
		(,			RECONSTRUCTION - BRIDGES	6
VARIOUS	CLAY	VARIOUS LOCATIONS IN CLAY CO (Sec. # 20-00097-00-BI)	STP	28,000	P.E. (BRIDGE INSPECTION)	7-10924-0000
					MISCELLANEOUS IMPROVEME	INTS
VARIOUS	FAYETTE	VARIOUS LOCATIONS IN FAYETTE CO (Sec. # 21-00130-00-MS)	S	80,000	CONSTRUCTION ENGINEERING	7-10928-0003
					PRESERVATION - BRIDGES	
VARIOUS	LAWRENCE	VARIOUS LOCATIONS IN LAWRENCE CO (Sec. # 19-00128-00-BI)	STP	32,000	P.E. (BRIDGE INSPECTION)	7-10904-0000
					MISCELLANEOUS IMPROVEME	INTS

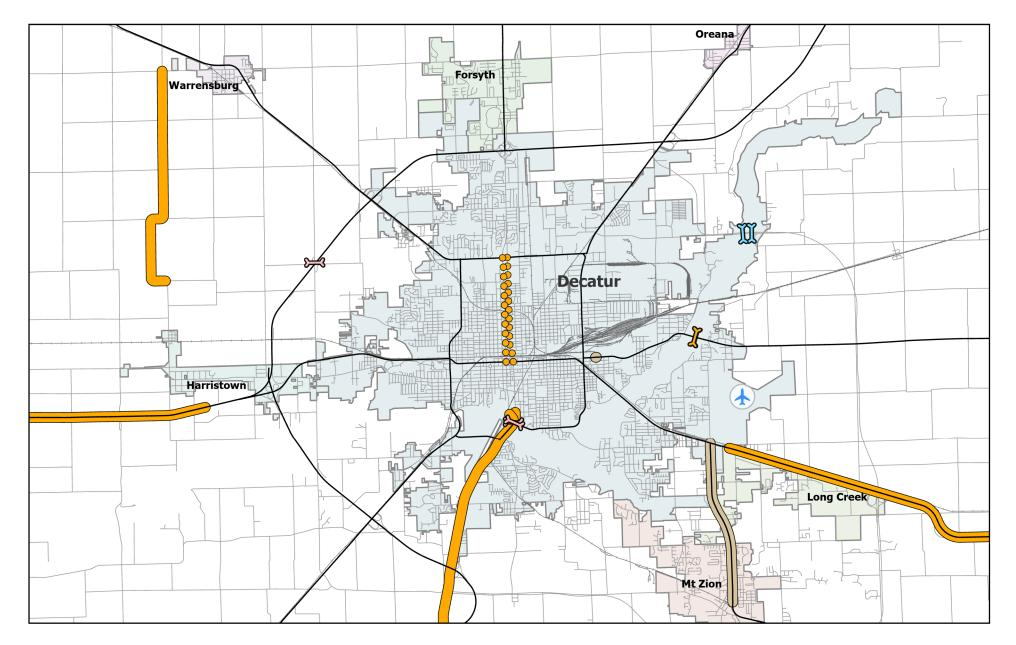




### **DISTRICT 7**

Region 4 Engineer, Jeff Myers State Highway Building 400 West Wabash Effingham, Illinois 62401-2699





### **DISTRICT 7**

Airport 🔥

**DECATUR AND VICINITY** 

Region 4 Engineer, Jeff Myers State Highway Building 400 West Wabash Effingham, Illinois 62401-2699

Category

TAMP

Miscellaneous



 $\square$ 

0000



¥

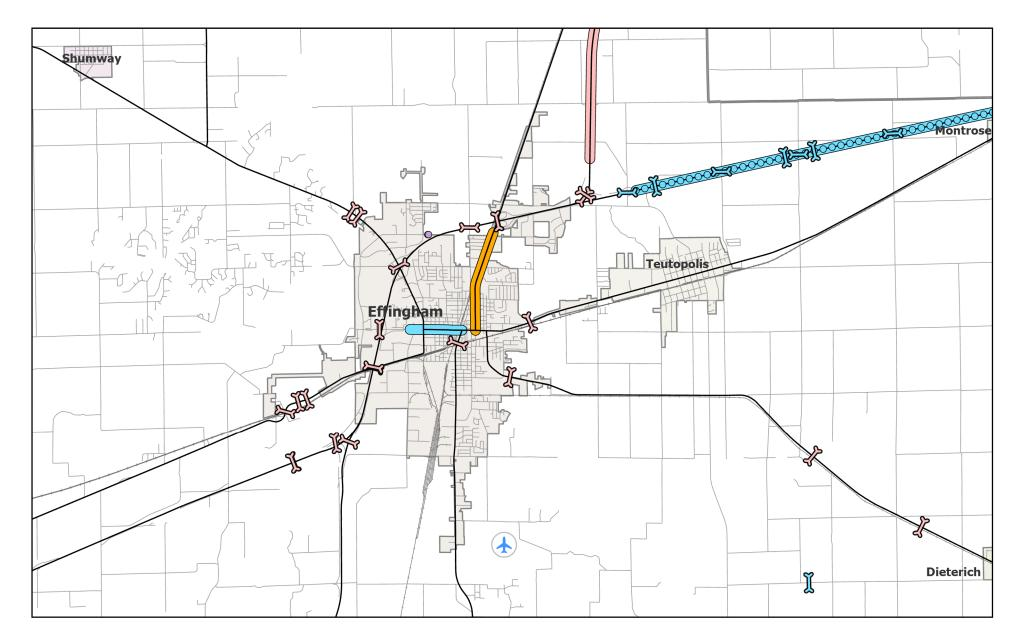
¥

¥

≍

3

¥

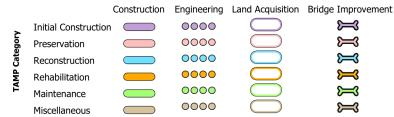


### DISTRICT 7

#### **EFFINGHAM AND VICINITY**

Region 4 Engineer, Jeff Myers State Highway Building 400 West Wabash Effingham, Illinois 62401-2699





# REGION 5 DISTRICT 8

#### **District 8**

		District 0	-			
Route/ City	County	Location	Type Of Funds	Estimated Cost (Dollars)	Type of Work / TAMP	Project Nbr
		STATE CONSTRUCTION	I PROJEC	TS		
Interstates						
I 55 I 64 US 40 ILL 3 I 70	ST. CLAIR	MISSISSIPPI RIVER TO E OF I-64 (TRI-LEVEL) INTCHG	NHPP, S	5,000,000	LIGHTING	8-89392-0000
EAST ST. LOUIS					MISCELLANEOUS IMPROVEM	ENTS
I 57	MARION	JEFFERSON CO LINE TO 0.7 MI N OF ILL 161 (Bridges: 061-0017, 061-0046, 061-2000)	NHPP, S	40,500,000	RECONSTRUCTION RAMP REPAIR BRIDGE REPAIR BRIDGE APPROACH ROADWAY CULVERT EXTENSION CULVERT REPAIR 4.85 Miles	8-00252-0000
					RECONSTRUCTION - PAVEME	NTS
57	MARION	JEFFERSON CO LINE TO 0.7 MI N OF ILL 161 (Bridges: 061-0017, 061-0046)	NHPP, S	700,000	BRIDGE PAINTING BRIDGE DECK OVERLAY BRIDGE JOINT REPLACE/REPAIR BRIDGE DECK SEALING PRESERVATION - BRIDGES	8-00252-2000
I 64 WASHINGTON PARK	ST. CLAIR	UNDER ILL 111	S	2,000,000	MISCELLANEOUS	8-00568-2200
					RECONSTRUCTION - PAVEME	NTS
I 70 BROOKLYN MADISON	ST. CLAIR	MISSISSIPPI RIVER (Bridges: 082-0318)	NHPP, S	750,000	BRIDGE JOINT REPLACE/REPAIR PRESERVATION - BRIDGES	8-90001-2200
I 255 US 50 COLUMBIA	MONROE	JEFFERSON BARRACKS BRIDGE (Bridges: 067-0019, 067-0020)	NHPP, S	18,000,000	BRIDGE PAINTING BRIDGE JOINT REPLACE/REPAIR BRIDGE DECK OVERLAY PRESERVATION - BRIDGES	8-00538-2200

District 8

Route/			Туре	Estimated		
City	County	Location	Of Funds	Cost (Dollars)	Type of Work / TAMP	Project Nbr
1 270	MADISON	MISSISSIPPI RIVER (Bridges: 060-0035)	S	500,000	UTILITY ADJUSTMENT	8-82222-0400
					RECONSTRUCTION - BRIDGES	]
<u>U.S. Routes</u>						
US 40 GREENVILLE	BOND	OVERPASS RD TO 0.3 MI W OF ILL 127	STP, S	1,200,000	SMART OVERLAY 2.73 Miles	8-00815-0000
					PRESERVATION - PAVEMENTS	
US 40 GREENVILLE SMITHBORO MULBERRY GROVE	BOND	0.3 MI W OF ILL 127 TO FAYETTE CO LINE	HIP	8,000,000	DESIGNED OVERLAY ADA IMPROVEMENTS 8.13 Miles	8-00354-0000
					REHABILITATION - PAVEMENTS	5
US 40 SMITHBORO	BOND	B&N RR AT SMITHBORO (Bridges: 003-0018)	HIP	800,000	BRIDGE DECK OVERLAY BRIDGE JOINT REPLACE/REPAIR	8-00354-1000
					PRESERVATION - BRIDGES	
<u>Illinois Routes</u>						
ILL 3 GODFREY	MADISON	AT W DELMAR AVE & PIERCE LN	S	1,500,000	UTILITY ADJUSTMENT	8-56067-0400
					MISCELLANEOUS IMPROVEME	NTS
ILL 3 GRANITE CITY	MADISON	AT 20TH ST IN GRANITE CITY	NHPP, S	6,000,000	RECONSTRUCTION 0.30 Miles	8-00703-0000
					RECONSTRUCTION - PAVEMEN	ITS
ILL 3	RANDOLPH	NINE MILE CREEK 4 MI S OF EVANSVILLE (Bridges: 079-0005)	NHPP, S	6,550,000	BRIDGE REPLACEMENT	8-00593-0000
		( ) ,			RECONSTRUCTION - BRIDGES	
ILL 3	RANDOLPH	NINE MILE CREEK 4 MI S OF EVANSVILLE (Bridges: 079-0005)	S	30,000	UTILITY ADJUSTMENT	8-00593-0400
					RECONSTRUCTION - BRIDGES	]
ILL 100 ELSAH	JERSEY	CHATAQUA & ELSAH CREEK (Bridges: 042-0013, 042-0014)	STP, S	400,000	BRIDGE PAINTING	8-00827-0000
					PRESERVATION - BRIDGES	

District 8

Route/ City	County	Location	Type Of Funds	Estimated Cost (Dollars)	Type of Work / TAMP	Project Nbr
ILL 108 ELDRED KAMPSVILLE	GREENE CALHOUN	AT KAMPSVILLE FERRY	HIP	620,000	MISCELLANEOUS	8-00599-0022
					MISCELLANEOUS IMPROVEMEN	NTS
ILL 108 ELDRED KAMPSVILLE	GREENE CALHOUN	AT KAMPSVILLE FERRY	DFB, S	1,892,000	MISCELLANEOUS	8-00599-2200
					MISCELLANEOUS IMPROVEMEN	NTS
ILL 109 JERSEYVILLE	JERSEY	US 67 IN JERSEYVILLE TO ILL 3 (Bridges: 042-2467)	HIP	6,000,000	STANDARD OVERLAY CULVERT REPLACEMENT ADA IMPROVEMENTS 8.22 Miles	8-00489-0000
					<b>REHABILITATION - PAVEMENTS</b>	
ILL 111 ILL 140 ALTON EAST ALTON	MADISON	ANNEX ST TO 0.1 MI W OF ILL 111	NHPP, S	6,500,000	SMART OVERLAY 4.61 Miles	8-00823-0000
BETHALTO					PRESERVATION - PAVEMENTS	
ILL 111 SOUTH ROXANA	MADISON	UP RR 2 MI N OF I-270 (Bridges: 060-0122)	STP, S	850,000	BRIDGE JOINT REPLACE/REPAIR BRIDGE DECK OVERLAY BRIDGE REPAIR	8-00577-0000
					PRESERVATION - BRIDGES	
ILL 111	MADISON	POAG RD & NW RR 1.2 MI N OF I-270 (Bridges: 060-0123)	STP, S	850,000	BRIDGE JOINT REPLACE/REPAIR BRIDGE DECK OVERLAY BRIDGE REPAIR PRESERVATION - BRIDGES	8-00578-0000
ILL 111 ILL 111 A PONTOON BEACH FAIRMONT CITY	MADISON	0.1 MI S OF HORSESHOE LAKE RD TO ST. CLAIR CO LINE	STP, S	5,000,000	DESIGNED OVERLAY 3.81 Miles	8-00519-1000
					REHABILITATION - PAVEMENTS	
ILL 140 ALTON	MADISON	MONUMENT AVE TO TERRA DR IN ALTON	NHPP, S	850,000	STANDARD OVERLAY 0.59 Miles	8-00467-2000
					REHABILITATION - PAVEMENTS	

**District 8** 

Route/ City	County	Location	Type Of Funds	Estimated Cost (Dollars)	Type of Work / TAMP	Project Nbr
ILL 143 ILL 160 US 40 HIGHLAND	MADISON	0.1 MI E OF ILL 143 W JCT (WALNUT ST) TO ILL 143 E JCT	NHPP, S	1,800,000	SMART OVERLAY 3.53 Miles	8-00810-0000
HIGHEAND					PRESERVATION - PAVEMENTS	
ILL 143 PIERRON	MADISON	US 40 TO BOND CO LINE	STP, S	900,000	SMART OVERLAY 1.85 Miles	8-00583-1000
					PRESERVATION - PAVEMENTS	
ILL 150	RANDOLPH	MISSISSIPPI RIVER AT CHESTER (Bridges: 079-6001)	NHPP, S	5,000,000	BRIDGE REPAIR	8-00580-2200
					MAINTENANCE - BRIDGES	
ILL 159 TROY RD MARYVILLE COLLINSVILLE GLEN CARBON	MADISON	0.1 MI N OF CENTER GROVE RD IN EDWARDSVILLE TO KINLOCH AVE IN COLLINSVILLE	NHPP, S	12,200,000	STANDARD OVERLAY ADA IMPROVEMENTS 6.82 Miles	8-00698-0000
EDWARDSVILLE					REHABILITATION - PAVEMENTS	
ILL 160	CLINTON	AT WESCLIN HIGH SCHOOL	S	500.000	UTILITY ADJUSTMENT	2 8-00788-0400
				,	MISCELLANEOUS IMPROVEME	NTS
ILL 161 FAIRVIEW HEIGHTS BELLEVILLE	ST. CLAIR	ST. CLAIR AVE TO 0.1 MI E OF DUTCH HOLLOW RD	NHPP, S	2,100,000	SMART OVERLAY 1.73 Miles	8-00824-0000
					PRESERVATION - PAVEMENTS	
ILL 161 GERMANTOWN ALBERS	CLINTON	ALBERS RD TO HANOVER ST IN GERMANTOWN	HIP	1,900,000	SMART OVERLAY	8-00854-0000
ALDENG					MAINTENANCE - PAVEMENTS	
ILL 162 ILL 157 GLEN CARBON	MADISON	ILL 157 (N JCT) RELOCATION TO ILL 157 (S JCT)	S	1,500,000	UTILITY ADJUSTMENT	8-89397-0102
GLEN CARDON					INITIAL CONSTRUCTION - PAVE	EMENTS
Other Roads & Stre	ets				h	
EAST HWY 50 WEST HWY 50	ST. CLAIR	ANNE AVE TO ILL 158	HIP	1,750,000	STANDARD OVERLAY 2.39 Miles	8-00834-0000
O'FALLON					REHABILITATION - PAVEMENTS	5

**District 8** 

Route/ City	County	Location	Type Of Funds	Estimated Cost (Dollars)	Type of Work / TAMP	Project Nbr
ILL 158 RELOCATED SHILOH	ST. CLAIR	ILL 177 TO ILL 161	S	500,000	UTILITY ADJUSTMENT	8-00479-0400
					INITIAL CONSTRUCTION - PAV	EMENTS
ILL 3 CONNECTOR EAST ST. LOUIS FAIRMONT CITY MADISON	ST. CLAIR	COLLINSVILLE RD TO ILL 3/203	S	500,000	RR FLAGGER	8-00522-0450
					INITIAL CONSTRUCTION - PAV	EMENTS
OLD US 50 BECKEMEYER	CLINTON	0.2 MI W OF CARTER ST TO 0.6 MI E OF PIPELINE RD	STP, S	1,000,000	SMART OVERLAY 2.59 Miles	8-00816-0000
					PRESERVATION - PAVEMENTS	
VARIOUS	DISTRICT-WIDE	VARIOUS ADA RAMPS	STP, S	740,000	ADA IMPROVEMENTS	8-00480-2200
					MISCELLANEOUS IMPROVEM	ENTS
VARIOUS	DISTRICT-WIDE	HIGHWAY SAFETY IMPROVEMENT PROGRAM PROJECTS	HSIP, S	6,685,000	SAFETY IMPROVEMENTS	8-08800-2900
					MISCELLANEOUS IMPROVEM	ENTS
VARIOUS VENICE EAST ST. LOUIS	MADISON ST. CLAIR	DEEP WELL & PUMP REPAIRS	S	100,000	MISCELLANEOUS	8-82930-0022
EAST ST. LOUIS	0.1.02				MISCELLANEOUS IMPROVEM	ENTS
VARIOUS	DISTRICT-WIDE	MISCELLANEOUS UTILITIES	S	200,000	UTILITY ADJUSTMENT	8-88190-0022
					MISCELLANEOUS IMPROVEME	ENTS
VARIOUS	DISTRICT-WIDE	PAVEMENT PATCHING	S	600,000	PATCHING	8-89313-2200
					MISCELLANEOUS IMPROVEM	ENTS
VARIOUS	DISTRICT-WIDE	GUARDRAIL & MEDIAN CABLE INSTALLATION	S	1,000,000	GUARDRAIL MEDIAN CABLE	8-00039-0022
					MISCELLANEOUS IMPROVEM	ENTS
VARIOUS	DISTRICT-WIDE	RR FLAGGER AGREEMENT	S	200,000	RR FLAGGER	8-00283-0022
					MISCELLANEOUS IMPROVEM	ENTS
WEST HWY 50 O'FALLON	ST. CLAIR	0.1 MI W OF SCHANTZ RD TO ANNE AVE IN O'FALLON	STP, S	1,700,000	SMART OVERLAY 1.51 Miles	8-00826-0000
					PRESERVATION - PAVEMENTS	

#### **District 8**

Route/ City	County	Location	Type Of Funds	Estimated Cost (Dollars)	Type of Work / TAMP	Project Nbr
		STATE ENGINEERING	PROJECT	S		
Interstates						
I 55 I 64 ILL 3 RAMP FROM EB I-55/64 TO SB ILL 3 EAST ST. LOUIS	ST. CLAIR	POPLAR ST COMPLEX - ILL 3 RAMPS (Bridges: 082-0143, 082-0201, 082-0202, 082-0205)	NHPP, S	3,000,000	P.E. (PHASE I) P.E. (PHASE II)	8-00840-0100
					<b>RECONSTRUCTION - BRIDGES</b>	
I 55 I 64 ILL 3 RAMP FROM NB ILL 3 TO EB I-55/64 EAST ST. LOUIS	ST. CLAIR	POPLAR ST COMPLEX - ILL 3 RAMPS (Bridges: 082-0203, 082-0204, 082-0145)	NHPP, S	3,000,000	P.E. (PHASE I) P.E. (PHASE II)	8-00841-0100
					RECONSTRUCTION - BRIDGES	
I 55 I 64 US 40 ILL 3 EAST ST. LOUIS	ST. CLAIR	MISSISSIPPI RIVER TO I-64 (TRI-LEVEL) INTCHG	NHPP, S	2,100,000	P.E. (PHASE I) P.E. (PHASE II)	8-00485-0100
LAST 51. 20015					RECONSTRUCTION - PAVEMEN	ITS
I 55 I 70 US 40 COLLINSVILLE FAIRMONT CITY PONTOON BEACH	MADISON ST. CLAIR	0.5 MI W OF ILL 203 TO FAIRMONT AVE	NHPP, S	3,000,000	P.E. (PHASE I) P.E. (PHASE II)	8-70091-0200
MADISON					REHABILITATION - PAVEMENTS	5
I 270 GRANITE CITY GLEN CARBON PONTOON BEACH MADISON	MADISON	MISSISSIPPI RIVER BRIDGE TO ILL 157	S	3,000,000	P.E. (PHASE II)	8-00747-0122

**INITIAL CONSTRUCTION - PAVEMENTS** 

Page 8-7

#### District 8

Route/ City	County	Location	Type Of Funds	Estimated Cost (Dollars)	Type of Work / TAMP	Project Nbr
Illinois Routes						
ILL 3 GRANITE CITY	MADISON	RR YARD AT ARMY DEPOT IN GRANITE CITY (Bridges: 060-0202)	NHPP, S	2,000,000	P.E. (PHASE II)	8-00335-0200
					REHABILITATION - BRIDGES	
ILL 4	MADISON	0.3 MI S OF I-55 TO 0.3 MI N OF ILL 143	NHPP, S	2,000,000	P.E. (PHASE I) P.E. (PHASE II)	8-00460-0200
	-1-				REHABILITATION - PAVEMENTS	
Other Roads & Stre	ets					
ILL 3 CONNECTOR EAST ST. LOUIS FAIRMONT CITY MADISON	ST. CLAIR	COLLINSVILLE RD TO ILL 3/203	STP, S	1,000,000	P.E. (PHASE II)	8-00522-0100
MADIOON					INITIAL CONSTRUCTION - PAVE	MENTS
VARIOUS	DISTRICT-WIDE	ON-CALL ENGINEERING	S	1,000,000	P.E. SURVEYS (PHASE I) P.E. SURVEYS (PHASE II)	8-00651-0200
					MISCELLANEOUS IMPROVEME	NTS
VARIOUS	DISTRICT-WIDE	ON-CALL ENGINEERING	S	1,000,000	P.E. SURVEYS (PHASE I) P.E. SURVEYS (PHASE II)	8-00693-0100
					MISCELLANEOUS IMPROVEME	NTS
VARIOUS	DISTRICT-WIDE	ON-CALL ENGINEERING	S	1,000,000	P.E. SURVEYS (PHASE I) P.E. SURVEYS (PHASE II)	8-00755-0000
					MISCELLANEOUS IMPROVEME	NTS
VARIOUS	DISTRICT-WIDE	ON-CALL ENGINEERING	S	500,000	P.E. (ROW)	8-00340-0100
					MISCELLANEOUS IMPROVEME	NTS
VARIOUS	DISTRICT-WIDE	ON-CALL ENGINEERING	S	1,000,000	P.E. (ROW)	8-00766-0000
					MISCELLANEOUS IMPROVEME	NTS
VARIOUS	DISTRICT-WIDE	ON-CALL ENGINEERING	S	500,000	PRELIMINARY ENGINEERING P.E. (CONSULTANT PLANS)	8-00409-0100
					MISCELLANEOUS IMPROVEME	NTS
VARIOUS	DISTRICT-WIDE	ON-CALL ENGINEERING	S	1,000,000	PRELIMINARY ENGINEERING P.E. (CONSULTANT PLANS)	8-89347-0100
					MISCELLANEOUS IMPROVEME	NTS

**District 8** 

Route/ City	County	Location	Type Of Funds	Estimated Cost (Dollars)	Type of Work / TAMP	Project Nbr
VARIOUS	DISTRICT-WIDE	ON-CALL ENGINEERING	S	1,000,000	P.E. (PHASE IÍ)	8-00133-0100
					MISCELLANEOUS IMPROVEMEN	15
/ARIOUS	DISTRICT-WIDE	ON-CALL ENGINEERING	S	1,000,000	P.E. (PHASE I) P.E. (PHASE II)	8-00340-0200
					MISCELLANEOUS IMPROVEMEN	TS
ARIOUS	DISTRICT-WIDE	ON-CALL ENGINEERING	S	1,000,000	P.E. (PHASE I) P.E. (PHASE II)	8-00340-1200
					MISCELLANEOUS IMPROVEMEN	TS
ARIOUS	DISTRICT-WIDE	ON-CALL ENGINEERING	S	500,000	P.E. (PHASE I) P.E. (PHASE II)	8-00586-0100
					MISCELLANEOUS IMPROVEMEN	TS
ARIOUS	DISTRICT-WIDE	ON-CALL ENGINEERING	S	500,000	P.E. (PHASE I) P.E. (PHASE II)	8-00586-0150
					MISCELLANEOUS IMPROVEMEN	TS
ARIOUS	DISTRICT-WIDE	ON-CALL ENGINEERING	S	1,000,000	P.E. (PHASE I) P.E. (PHASE II)	8-00644-0100
					MISCELLANEOUS IMPROVEMEN	TS
ARIOUS	DISTRICT-WIDE	ON-CALL ENGINEERING	S	1,000,000	P.E. (PHASE I) P.E. (PHASE II)	8-00688-0100
					MISCELLANEOUS IMPROVEMEN	TS
ARIOUS	DISTRICT-WIDE	ON-CALL ENGINEERING	S	1,000,000	P.E. (PHASE I) P.E. (PHASE II)	8-00696-0100
					MISCELLANEOUS IMPROVEMEN	TS
/ARIOUS	DISTRICT-WIDE	ON-CALL ENGINEERING	S	1,000,000	P.E. (PHASE I) P.E. (PHASE II)	8-02050-0200
					MISCELLANEOUS IMPROVEMEN	TS
/ARIOUS	DISTRICT-WIDE	ON-CALL ENGINEERING (Bridges: 061-0007)	S	1,000,000	P.E. (PHASE I) P.E. (PHASE II)	8-73530-0200
					MISCELLANEOUS IMPROVEMEN	TS
/ARIOUS	DISTRICT-WIDE	ON-CALL ENGINEERING	S	1,000,000	P.E. (PHASE I) P.E. (PHASE II)	8-82159-0255
					MISCELLANEOUS IMPROVEMEN	TS
/ARIOUS	DISTRICT-WIDE	ON-CALL ENGINEERING	S	500,000	P.E. SOILS (PHASE I) P.E. SOILS (PHASE II)	8-00519-0100
					MISCELLANEOUS IMPROVEMEN	TS

**District 8** 

Route/ City	County	Location	Type Of Funds	Estimated Cost (Dollars)	Type of Work / TAMP Project Nbr
VARIOUS	DISTRICT-WIDE	ON-CALL ENGINEERING	S	500,000	P.E. SOILS (PHASE I) 8-00681-0100 P.E. SOILS (PHASE II) MISCELLANEOUS IMPROVEMENTS
VARIOUS	DISTRICT-WIDE	ON-CALL ENGINEERING	S	750,000	CONSTRUCTION 8-00730-0522 ENGINEERING MISCELLANEOUS IMPROVEMENTS
VARIOUS	DISTRICT-WIDE	ON-CALL ENGINEERING	S	750,000	
VARIOUS	DISTRICT-WIDE	ON-CALL ENGINEERING	S	750,000	CONSTRUCTION 8-81081-0022 ENGINEERING
VARIOUS	DISTRICT-WIDE	LOCAL ROADS CONSULTANT	S	200,000	MISCELLANEOUS IMPROVEMENTS P.E. PROJECT MANAGERS 8-81111-0220 MISCELLANEOUS IMPROVEMENTS
VARIOUS	DISTRICT-WIDE	VARIOUS LOCATIONS (ISAS)	S	1,000,000	ARCHAEOLOGICAL SURVEY 8-00767-0000 MISCELLANEOUS IMPROVEMENTS
VARIOUS	DISTRICT-WIDE	VARIOUS LOCATIONS (ISAS)	S	1,000,000	ARCHAEOLOGICAL SURVEY 8-00778-0000 MISCELLANEOUS IMPROVEMENTS
VARIOUS	DISTRICT-WIDE	UTILITY ENGINEERING COORDINATION	S	1,000,000	P.E. SUBSURFACE UTILITIES 8-00510-0200 MISCELLANEOUS IMPROVEMENTS
VARIOUS	DISTRICT-WIDE	UTILITY ENGINEERING COORDINATION	S	1,000,000	P.E. SUBSURFACE UTILITIES 8-00764-0000 MISCELLANEOUS IMPROVEMENTS
VARIOUS	DISTRICT-WIDE	UTILITY ENGINEERING COORDINATION	S	1,000,000	P.E. SUBSURFACE UTILITIES 8-00765-0000 MISCELLANEOUS IMPROVEMENTS

#### STATE LAND ACQUISITION PROJECTS

Interstates						
I 55 I 70 US 40	MADISON	PLEASANT RIDGE RD (Bridges: 060-0172)	S	500,000	LAND ACQUISITION	8-00585-0300

Page 8-9

**RECONSTRUCTION - BRIDGES** 

District 8

Route/ City	County	Location	Type Of Funds	Estimated Cost (Dollars)	Type of Work / TAMP	Project Nbr
I 270	MADISON	MISSISSIPPI RIVER (Bridges: 060-0035)	NHPP, S	1,300,000	LAND ACQUISITION	8-82222-0300
Illinois Routes						1
ILL 3 GODFREY	MADISON	AT W DELMAR AVE & PIERCE LN	STP, S	1,500,000	LAND ACQUISITION	8-56067-0300
					MISCELLANEOUS IMPROVEME	NTS
ILL 3	RANDOLPH	NINE MILE CREEK 4 MI S OF EVANSVILLE (Bridges: 079-0005)	S	50,000	LAND ACQUISITION	8-00593-0300
					RECONSTRUCTION - BRIDGES	]
ILL 160	CLINTON	AT WESCLIN HIGH SCHOOL	S	500,000	LAND ACQUISITION	8-00788-0300 NTS
ILL 162 ILL 157	MADISON	ILL 157 (N JCT) RELOCATION TO ILL 157 (S JCT)	NHPP, STP, S	1,500,000	LAND ACQUISITION	8-89397-0101
GLEN CARBON					INITIAL CONSTRUCTION - PAVE	MENTS
Other Roads & Stree	<u>ets</u>					
ILL 158 RELOCATED SHILOH	ST. CLAIR	ILL 177 TO ILL 161	S	500,000	LAND ACQUISITION	8-00479-0300
					INITIAL CONSTRUCTION - PAVE	MENTS
VARIOUS	DISTRICT-WIDE	MISCELLANEOUS LAND ACQUISITION	S	500,000	LAND ACQUISITION MISCELLANEOUS IMPROVEME	8-88130-0220
VARIOUS	DISTRICT-WIDE	PRE-LAND ACQUISITION ACTIVITY	S	500,000	PRE-ACQUISITION ACTIVITY MISCELLANEOUS IMPROVEME	8-88140-0220
VARIOUS	DISTRICT-WIDE	POST-LAND ACQUISITION ACTIVITY	S	300,000	POST-ACQUISITION ACTIVITY MISCELLANEOUS IMPROVEME	8-88150-0220 NTS

#### **District 8**

CARL ST

COLUMBIA

Route/ City	County	Location	Type Of Funds	Estimated Cost (Dollars)	Type of Work / TAMP	Project Nbr
		LOCAL CONSTRUCTION		CTS		
I 255 DUPO	ST. CLAIR	AT IMBS STATION RD & DAVIS ST FERRY RD IN DUPO (Bridges: 082-0274) (Sec. # 05-00019-00-PV)	S	1,800,000	UTILITY ADJUSTMENT	8-88880-0400
					INITIAL CONSTRUCTION - BRID	OGES
I 255 DUPO	ST. CLAIR	AT IMBS STATION RD & DAVIS ST FERRY RD IN DUPO (Bridges: 082-0274) (Sec. # 05-00019-00-PV)	HPP, S	16,035,000	BRIDGE (NEW)	8-88880-0000
		(,			INITIAL CONSTRUCTION - BRID	GES
I 255 DUPO	ST. CLAIR	AT IMBS STATION RD & DAVIS ST FERRY RD IN DUPO (Bridges: 082-0274) (Sec. # 05-00019-00-PV)	STP, S	26,400,000	BRIDGE (NEW)	8-88880-0010
					INITIAL CONSTRUCTION - BRID	GES
1ST ST GRANITE CITY	MADISON	C ST TO E ST IN GRANITE CITY (Sec. # 18-00003-00-PV)	NHFP, L	2,600,000	RECONSTRUCTION 0.62 Miles	8-10685-0000
					RECONSTRUCTION - PAVEMEN	ITS
3RD ST MADISON	MADISON	EWING AVE TO MCCAMBRIDGE AVE IN MADISON (Sec. # 18-00063-00-RS)	STP, L	608,000	STANDARD OVERLAY 0.27 Miles	8-10697-0000
					REHABILITATION - PAVEMENTS	5
ALBERS LN BETHALTO	MADISON	AT ROCKY BRANCH CREEK AT NCL OF BETHALTO (Bridges: 060-3078)	STP, L	1,170,000	BRIDGE REPLACEMENT	8-10662-0000

STP, L

(Sec. # 17-00032-00-BR)

(Bridges: 067-6009) (Sec. # 18-00055-00-BR)

MONROE

AT WILSON CREEK S OF ILL 3

Page 8 - 11

8-10705-0000

**RECONSTRUCTION - BRIDGES** 

RECONSTRUCTION - BRIDGES

500,000 BRIDGE REPLACEMENT

**District 8** 

		District 0				
Route/ City	County	Location	Type Of Funds	Estimated Cost (Dollars)	Type of Work / TAMP	Project Nbr
CH 2 CH 5 WINE HILL RD / ROCKWOOD RD ROCKWOOD	RANDOLPH	ROCKCASTLE RD (CH 19) TO ILL 3 (Sec. # 17-00039-08-RS)	STP, L	2,000,000	STANDARD OVERLAY 8.82 Miles	8-10707-0000
					<b>REHABILITATION - PAVEMENTS</b>	
CH 10	WASHINGTON	4 MI W OF OAKDALE WCL TO OAKDALE WCL (Sec. # 18-00094-00-RS)	STP, L	1,300,000	STANDARD OVERLAY 4.00 Miles	8-10715-0000
					REHABILITATION - PAVEMENTS	
CLAY ST TROY	MADISON	N MAIN ST TO N HICKORY ST / STAUNTON RD IN TROY (Sec. # 18-00031-02-PV)	STP, L	317,000	STANDARD OVERLAY 0.09 Miles	8-10700-0000
		(666. # 10 00001 02 1 0)			REHABILITATION - PAVEMENTS	
CLAY ST TROY	MADISON	N HICKORY ST / STAUNTON RD TO N DEWEY ST IN TROY (Sec. # 17-00031-01-PV)	STP, L	585,000	STANDARD OVERLAY 0.26 Miles	8-10667-0000
					<b>REHABILITATION - PAVEMENTS</b>	
COLLINSVILLE AVE EAST ST. LOUIS	ST. CLAIR	ST CLAIR AVE TO SUMMIT AVE IN EAST ST. LOUIS (Sec. # 18-00213-02-RS)	STP, L	619,000	STANDARD OVERLAY 0.31 Miles	8-10709-0000
		(, , , , , , , , , , , , , , , , ,			REHABILITATION - PAVEMENTS	
FRANK SCOTT PKWY O'FALLON SWANSEA SHILOH	ST. CLAIR	W OF OLD COLLINSVILLE RD IN SWANSEA TO W OF GREEN MOUNT RD IN SHILOH (Bridges: 082-3095) (Sec. # 13-00301-15-PW)	STP, L	5,101,000	ADDITIONAL LANES 2.02 Miles	8-10675-0000
					INITIAL CONSTRUCTION - PAVE	MENTS
GERMANTOWN RD BREESE GERMANTOWN	CLINTON	0.3 MI S OF CSX RR IN BREESE TO HENRY ST IN GERMANTOWN (Sec. # 19-00106-00-RS)	STP, L	1,250,000	STANDARD OVERLAY 3.45 Miles	8-10721-0000
					<b>REHABILITATION - PAVEMENTS</b>	
GRAGG ST CENTRALIA	MARION	LINCOLN BLVD TO COUNTRY CLUB RD IN CENTRALIA (Sec. # 18-00106-00-PV)	STP, L	950,000	RECONSTRUCTION 1.62 Miles	8-10690-0000
		````			RECONSTRUCTION - PAVEMEN	ITS
HEINZMANN RD KELL	MARION	ILL 161 TO KELL RD (Sec. # 18-00139-00-RS)	STP, L	1,250,000	STANDARD OVERLAY 1.99 Miles	8-10702-0000
					REHABILITATION - PAVEMENTS	

**District 8** 

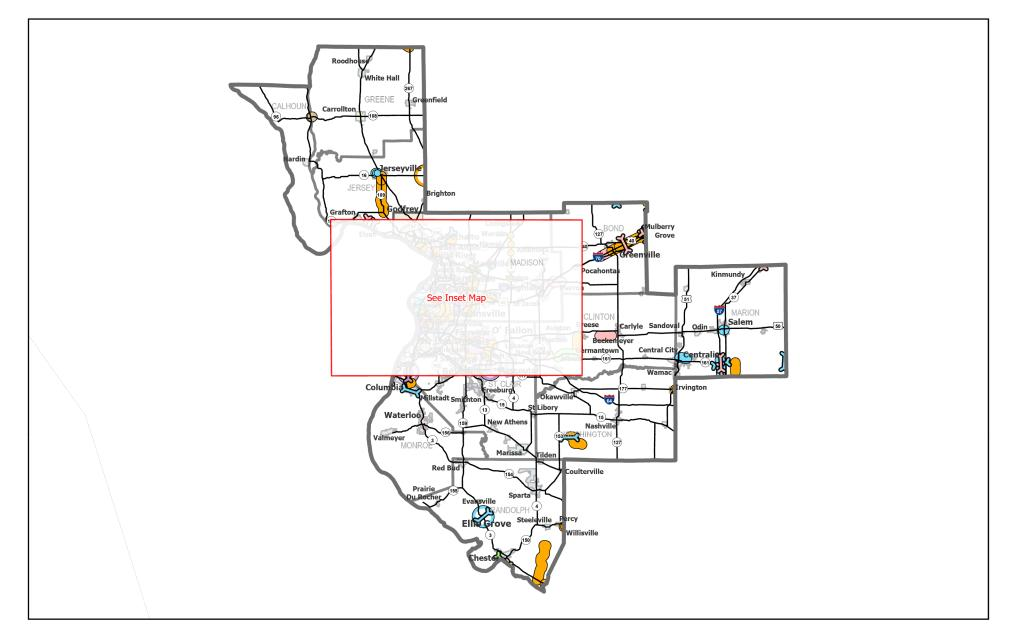
Route/ City	County	Location	Type Of	Estimated Cost	Type of Work / TAMP	Project Nbr
ony			Funds	(Dollars)		
HOLLOW AVE JERSEYVILLE	JERSEY	JERSEYVILLE WCL TO BAXTER AVE IN JERSEYVILLE (Sec. # 20-00040-00-PV)	OTH, L	1,098,000	RECONSTRUCTION 0.37 Miles	8-10745-0000
		(000.# 20 000 10 00 1 0)			RECONSTRUCTION - PAVEMEN	TS
HOOVER RD	WASHINGTON	AT ARCHIE CREEK SW OF ELKTON (Bridges: 095-3044) (Sec. # 18-11122-00-BR)	STP, L	400,000	BRIDGE REPLACEMENT	8-10714-0000
		· · ·			<b>RECONSTRUCTION - BRIDGES</b>	
JOHNSON RD GRANITE CITY	MADISON	TERRACE LN TO WABASH AVE IN GRANITE CITY (Sec. # 18-00197-01-RS)	STP, L	619,000	STANDARD OVERLAY 0.33 Miles	8-10696-0000
					REHABILITATION - PAVEMENTS	
KEEBLER RD MARYVILLE	MADISON	0.1 MI S OF ILL 162 TO OLD KEEBLER RD (Sec. # 17-00018-00-RS)	STP, L	415,000	STANDARD OVERLAY 0.34 Miles	8-10666-0000
					<b>REHABILITATION - PAVEMENTS</b>	7
LEBANON AVE BELLEVILLE	ST. CLAIR	F ST TO S OF ELMWOOD DR & BRISTOW ST TO ILL 161 IN BELLEVILLE (Sec. # 17-00169-02-RS)	STP, L	503,000	STANDARD OVERLAY 0.90 Miles	8-10670-0000
					REHABILITATION - PAVEMENTS	
MARKET PL FAIRVIEW HEIGHTS	ST. CLAIR	E OF COMMERCE LN TO W OF LANAGHAN DR IN FAIRVIEW HEIGHTS (Sec. # 17-00042-02-RS)	STP, L	427,000	STANDARD OVERLAY 0.14 Miles	8-10672-0000
		(360. # 17-000+2-02-1(3)			REHABILITATION - PAVEMENTS	
N BUCHANAN ST EDWARDSVILLE	MADISON	E UNION ST TO HILLSBORO AVE IN EDWARDSVILLE (Sec. # 17-00110-00-RS)	STP, L	547,000	STANDARD OVERLAY 0.34 Miles	8-10664-0000
					<b>REHABILITATION - PAVEMENTS</b>	7
N PRAIRIE ST BETHALTO	MADISON	CORBIN ST TO DOROTHY ST IN BETHALTO (Sec. # 17-00022-01-WR)	STP, L	1,154,000	STANDARD OVERLAY 0.28 Miles	8-10661-0000
					<b>REHABILITATION - PAVEMENTS</b>	
NORTH RD ILL 161 EXT	MARION	AT POPLAR CREEK 0.5 MI N OF HELM (Bridges: 061-3012) (Sec. # 18-00140-01-BR)	STP, L	1,250,000	BRIDGE REPLACEMENT	8-10723-0000
					RECONSTRUCTION - BRIDGES	
					L	1

**District 8** 

		District o				
Route/ City	County	Location	Type Of Funds	Estimated Cost (Dollars)	Type of Work / TAMP	Project Nbr
OLD COLLINSVILLE RD FAIRVIEW HEIGHTS SWANSEA	ST. CLAIR	ASHLAND AVE IN FAIRVIEW HEIGHTS TO LEBANON AVE IN SWANSEA (Sec. # 18-00276-06-PP)	STP, L	503,000	STANDARD OVERLAY 3.51 Miles	8-10713-0000
					REHABILITATION - PAVEMENTS	
QUARRY RD COLUMBIA	MONROE	PALMER CREEK DR TO RUECK RD IN COLUMBIA (Sec. # 19-00054-02-RS)	STP, L	531,000	STANDARD OVERLAY 0.45 Miles	8-10738-0000
		, , , , , , , , , , , , , , , , , , ,			REHABILITATION - PAVEMENTS	
QUEENY AVE SAUGET	ST. CLAIR	AT ILL 003 (Sec. # 15-00015-00-PV)	S	858,000	INTERSECTION IMPROVEMENT	8-10747-0000
					MISCELLANEOUS IMPROVEME	NTS
QUEENY AVE SAUGET	ST. CLAIR	AT ILL 003 (Sec. # 15-00015-00-PV)	L	77,000		8-10747-0010
					MISCELLANEOUS IMPROVEME	NTS
SAUGET INDUSTRIAL PKWY SAUGET BUSINESS BLVD SAUGET	ST. CLAIR	SAUGET INDUSTRIAL PKWY: CURTIS STEINBERG DR TO SAUGET BUSINESS BLVD & 0.1 MI W OF MOUSETTE LN TO MOUSETTE LN ; SAUGET BUSINESS BLVD: SAUGET INDUSTRIAL PKWY 0.2 MI E OF CURTIS STEINBERG DR TO SAUGET INDUSTRIAL PKWY 0.1 MI W OF MOUSETTE LN (ALL IN SAUGET) (Sec. # 18-00009-05-SP)	STP, L	795,000	GUARDRAIL LIGHTING	8-10711-0000
					MISCELLANEOUS IMPROVEME	NTS
SHILOH STATION RD SHILOH	ST. CLAIR	0.4 MI N OF JOHNSON RD TO 0.2 MI N OF JOHNSON RD IN SHILOH (Sec. # 18-00011-08-PV)	STP, L	445,000	STANDARD OVERLAY 0.15 Miles	8-10712-0000
					REHABILITATION - PAVEMENTS	7
ST. LOUIS ST EDWARDSVILLE	MADISON	N MAIN ST TO W VANDALIA ST IN EDWARDSVILLE (Sec. # 18-00112-00-RS)	STP, L	337,000	STANDARD OVERLAY 0.16 Miles	8-10688-0000
					REHABILITATION - PAVEMENTS	7
VARIOUS	DISTRICT-WIDE	DISTRICTWIDE CMAQ PROJECTS	CMAQ, L	6,806,000	MISCELLANEOUS	8-11022-0000
					RECONSTRUCTION - PAVEMEN	TS
WHITTAKER ST SALEM	MARION	S COLLEGE AVE TO ILL 37 IN SALEM (Sec. # 18-00047-03-PV)	STP, L	1,035,000	RECONSTRUCTION 0.21 Miles	8-10703-0000
					RECONSTRUCTION - PAVEMEN	TS

**District 8** 

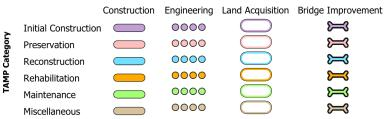
Route/ City	County	Location	Type Of Funds	Estimated Cost (Dollars)	Type of Work / TAMP	Project Nbr
WOOD RIVER AVE WOOD RIVER EAST ALTON	MADISON	WOOD RIVER NCL TO S OF ECKHARD AVE (Sec. # 17-00048-00-RS)	STP, L	575,000	STANDARD OVERLAY 0.53 Miles	8-10668-0000
					REHABILITATION - PAVEMENTS	3
WOOD RIVER AVE WOOD RIVER	MADISON	S OF ECKHARD AVE TO FERGUSON AVE (Sec. # 18-00048-01-RS)	STP, L	451,000	STANDARD OVERLAY 0.47 Miles	8-10701-0000
					REHABILITATION - PAVEMENTS	6
		LOCAL ENGINEERING	PROJEC	TS		
I 255 DUPO	ST. CLAIR	AT IMBS STATION RD & DAVIS ST FERRY RD IN DUPO (Bridges: 082-0274) (Sec. # 05-00019-00-PV)	STP, S	3,000,000	CONSTRUCTION ENGINEERING	8-88880-0003
		(000,			INITIAL CONSTRUCTION - BRIE	OGES
HOLLOW AVE JERSEYVILLE	JERSEY	JERSEYVILLE WCL TO BAXTER AVE IN JERSEYVILLE (Sec. # 20-00040-00-PV)	OTH	122,000	CONSTRUCTION ENGINEERING	8-10745-0003
					RECONSTRUCTION - PAVEMEN	ITS
		LOCAL LAND ACQUISITIC	N PROJI	ECTS		
I 255 DUPO	ST. CLAIR	AT IMBS STATION RD & DAVIS ST FERRY RD IN DUPO	S	1,800,000	LAND ACQUISITION	8-88880-0004
		(Bridges: 082-0274) (Sec. # 05-00019-00-PV)				
					INITIAL CONSTRUCTION - BRID	OGES

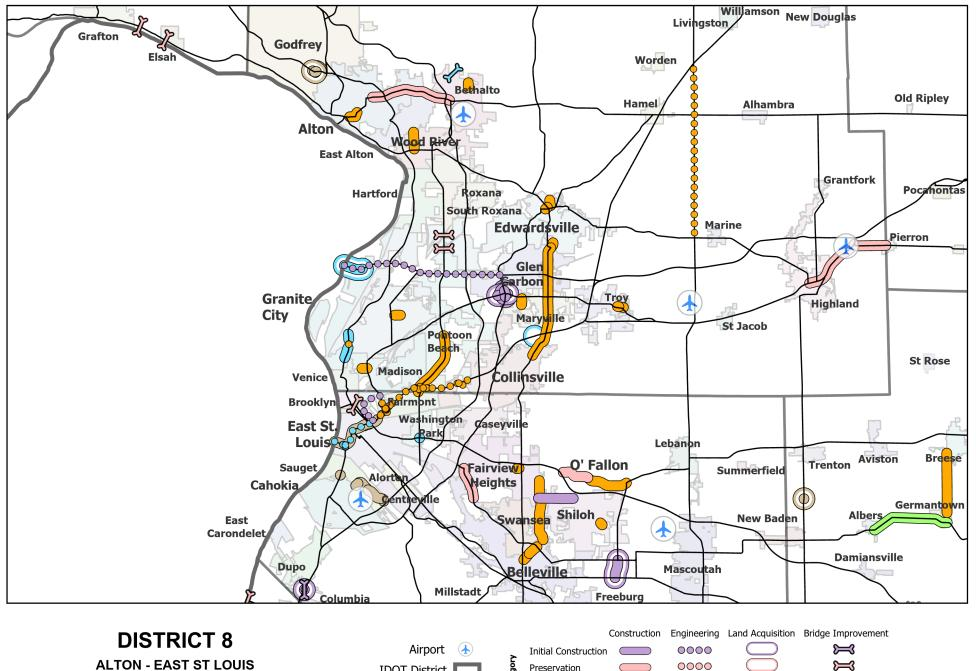




## **DISTRICT 8**

Region 5 Engineer, Keith Roberts (Acting) 1102 Eastport Plaza Collinsville, Illinois 62234-6198





AND VICINITY Region 5 Engineer, Keith Roberts (Acting) 1102 Eastport Plaza

Collinsville, Illinois 62234-6198

IDOT District County Reconstruction Rehabilitation

Maintenance

Miscellaneous

0000

0000

 $\square$ 

ĩ

# REGION 5 DISTRICT 9

#### **District 9**

Route/ City	County	Location	Type Of Funds	Estimated Cost (Dollars)	Type of Work / TAMP	Project Nbr
		STATE CONSTRUCTION	PROJEC	TS		
Interstates						
I 24 VIENNA	JOHNSON	US 45 N OF VIENNA TO MASSAC CO LINE	NHPP, S	13,550,000	SMART OVERLAY 9.95 Miles	9-00557-0000
					PRESERVATION - PAVEMENTS	]
I 24 VIENNA	JOHNSON	US 45 N OF VIENNA TO MASSAC CO LINE (Bridges: 044-0041, 044-0042, 044-0047, 044-0048, 044-0049, 044-0050, 044-0043, 044-0044, 044-0045, 044-0046)	NHPP, S	5,000,000	BRIDGE DECK OVERLAY	9-00557-0200
		,			PRESERVATION - BRIDGES	
I 24	JOHNSON	2.6 MI N OF MASSAC CO LINE (Bridges: 044-7091)	S	150,000	CULVERT REPAIR	9-00860-0000
					MAINTENANCE - BRIDGES	
I 24	MASSAC	4 MI S OF JOHNSON CO LINE (Bridges: 064-0017, 064-0018)	NHPP, S	7,200,000	BRIDGE REPLACEMENT	9-00681-0000
					RECONSTRUCTION - BRIDGES	
I 57 US 51 (NORTHBOUND)	PULASKI UNION	PERKS RD 1.2 MI S OF UNION CO LINE TO 3 MI S OF ILL 146	NHPP, S	900,000	MICROSURFACING 1 PASS 5.01 Miles	9-00713-2210
(					PRESERVATION - PAVEMENTS	]
I 57	WILLIAMSON	GRASSY RD 1.9 MI N OF ILL 148 (Bridges: 100-0044)	NHPP, S	3,250,000	BRIDGE REPLACEMENT	9-00201-0000
		、 <b>、</b> ,			<b>RECONSTRUCTION - BRIDGES</b>	]
I 57 MARION	WILLIAMSON	WESTMINSTER DR 0.7 MI S OF OLD ILL 13 IN MARION (Bridges: 100-0055)	NHPP, S	3,250,000	BRIDGE REPLACEMENT	9-98480-0000
		(			<b>RECONSTRUCTION - BRIDGES</b>	]
I 57 MARION	WILLIAMSON	WESTMINSTER DR 0.7 MI S OF OLD ILL 13 IN MARION (Bridges: 100-0055)	S	150,000	UTILITY ADJUSTMENT	9-98480-0104
		· - /				1

RECONSTRUCTION - BRIDGES

District 9

Route/ City	County	Location	Type Of Funds	Estimated Cost (Dollars)	Type of Work / TAMP	Project Nbr
I 57 BENTON WEST CITY	FRANKLIN	MIDDLE FORK BIG MUDDY RIVER N OF WEST FRANKFORT TO 2.5 MI S OF ILL 154	NHPP, S	53,700,000	ADDITIONAL LANES 8.50 Miles	9-00147-2000
					INITIAL CONSTRUCTION - PAVE	MENTS
I 57	FRANKLIN	MIDDLE FORK BIG MUDDY RIVER N OF WEST FRANKFORT (Bridges: 028-0006, 028-0007)	HIP, S	11,955,000	BRIDGE REPLACEMENT	9-00147-2010
					RECONSTRUCTION - BRIDGES	]
57	JEFFERSON	AT DIX INTCHG (Bridges: 041-0014, 041-0015)	NHPP, S	7,600,000	BRIDGE REPLACEMENT	9-00632-0000
					RECONSTRUCTION - BRIDGES	
1 57	JEFFERSON	0.2 MI N OF DIX INTCHG (Bridges: 041-0016, 041-0017)	HIP, S	8,100,000		9-00552-0000
					RECONSTRUCTION - BRIDGES	]
I 64	JEFFERSON	2.8 MI E OF ILL 142 TO WAYNE CO LINE	HIP	7,000,000	STANDARD OVERLAY RESURFACING (INT-2ND) 5.78 Miles	9-00883-0000
					REHABILITATION - PAVEMENTS	;
U.S. Routes						
US 45 ENFIELD	WHITE	OVER L&N RR IN ENFIELD (Bridges: 097-0024)	STP, S	300,000	BRIDGE DECK OVERLAY	9-00714-2210
					PRESERVATION - BRIDGES	
US 45	SALINE	N FORK SALINE RIVER 1 MI N OF TEXAS CITY (Bridges: 083-0001)	NHPP, S	2,500,000	BRIDGE REPLACEMENT	9-98920-0000
					RECONSTRUCTION - BRIDGES	]
US 45	SALINE	N FORK SALINE RIVER 0.5 MI N OF TEXAS CITY (Bridges: 083-0002)	NHPP, S	2,500,000	BRIDGE REPLACEMENT	9-98930-0000
					<b>RECONSTRUCTION - BRIDGES</b>	]
US 45 VIENNA	JOHNSON	0.7 MI NE OF I-24 TO 1 MI SW OF I-24; ILL 146 IN VIENNA TO 1.8 MI S	STP, S	1,500,000	STANDARD OVERLAY 3.52 Miles	9-00846-0000
					REHABILITATION - PAVEMENTS	
US 51 DU QUOIN	PERRY	S OF GRANTWAY ST TO S OF ILL 14 IN DUQUOIN	NHPP, S	750,000	SMART OVERLAY 1.98 Miles	9-00713-2230
					PRESERVATION - PAVEMENTS	]

Page 9-3

District 9

		2.00.000				
Route/ City	County	Location	Type Of Funds	Estimated Cost (Dollars)	Type of Work / TAMP	Project Nbr
US 51	PERRY	JACKSON CO LINE TO 0.2 MI S OF ILL 14 S OF DUQUOIN	NHPP, S	500,000	STANDARD OVERLAY 1.33 Miles	9-00519-0000
					<b>REHABILITATION - PAVEMENTS</b>	
US 51 ELKVILLE DOWELL	JACKSON	PERRY CO LINE TO HALLIDAYBORO RD S OF ELKVILLE	NHPP, S	900,000	STANDARD OVERLAY 4.51 Miles	9-00843-0000
DOWLEL					<b>REHABILITATION - PAVEMENTS</b>	
US 51 ELKVILLE	JACKSON	STREAM N OF KIMMEL ST IN ELKVILLE (Bridges: 039-0002)	HIP	1,000,000	BRIDGE REPLACEMENT	9-98580-0100
					RECONSTRUCTION - BRIDGES	
US 51 DE SOTO CARBONDALE	JACKSON	HALLIDAYBORO RD S OF ELKVILLE TO 0.2 MI S OF INDUSTRIAL PARK RD IN CARBONDALE	NHPP, S	3,600,000	STANDARD OVERLAY 10.02 Miles	9-00403-0000
of a Bonder LE					<b>REHABILITATION - PAVEMENTS</b>	
US 51 US 51 A ANNA	UNION	ILL 146 IN ANNA TO I-57	NHPP, S	2,800,000	STANDARD OVERLAY 7.27 Miles	9-00543-0000
					<b>REHABILITATION - PAVEMENTS</b>	
US 51 US 60 US 62	ALEXANDER	OHIO RIVER BRIDGE 1 MI S OF CAIRO (Bridges: 002-0006)	HIP	600,000	BRIDGE JOINT REPLACE/REPAIR	9-00600-2200
CAIRO					PRESERVATION - BRIDGES	
Illinois Routes						
ILL 1 CARMI	WHITE	NE OF 4TH ST IN CARMI (Bridges: 097-7045)	NHPP, S	250,000	CULVERT REPLACEMENT	9-00807-0000
		, , , , , , , , , , , , , , , , , , ,			MISCELLANEOUS IMPROVEME	NTS
ILL 3	JACKSON	RANDOLPH CO LINE TO LOGAN HOLLOW RD	NHPP, S	2,000,000	STANDARD OVERLAY 5.17 Miles	9-00598-0000
					REHABILITATION - PAVEMENTS	
ILL 3	ALEXANDER	BROWNVILLE RD TO 0.1 MI W OF PIGEON ROOST RD	STP, S	750,000	DESIGNED OVERLAY 1.80 Miles	9-00606-0000
					REHABILITATION - PAVEMENTS	
ILL 13 CARBONDALE MURPHYSBORO	JACKSON	E OF BIG MUDDY RIVER IN MURPHYSBORO TO E OF ORCHARD DR IN CARBONDALE	NHPP, S	2,100,000	SMART OVERLAY 5.95 Miles	9-00713-2240
					PRESERVATION - PAVEMENTS	]

District 9

Route/ City	County	Location	Type Of Funds	Estimated Cost (Dollars)	Type of Work / TAMP	Project Nbr
ILL 13	SALINE	WILLIAMSON CO LINE TO CARRIER MILLS RD	NHPP, S	5,500,000	STANDARD OVERLAY 4.07 Miles	9-00667-0000
					REHABILITATION - PAVEMENTS	3
ILL 13	SALINE	W OF CARRIER MILLS RD TO E OF CARRIER MILLS RD	HSIP, S	1,000,000	INTERSECTION RECONSTN	9-02200-3060
					MISCELLANEOUS IMPROVEME	NTS
ILL 13 HARRISBURG	SALINE	CARRIER MILLS RD TO POPLAR ST IN HARRISBURG	NHPP, S	5,600,000	STANDARD OVERLAY 3.98 Miles	9-00667-0100
					REHABILITATION - PAVEMENTS	3
ILL 13 POPLAR ST HARRISBURG	SALINE	ILL 13: US 45 TO 0.4 MI E IN HARRISBURG; POPLAR ST: US 45 TO ILL 13	NHPP, STP, S	350,000	STANDARD OVERLAY 0.72 Miles	9-00628-0100
HARRIODORG					REHABILITATION - PAVEMENTS	3
ILL 14	HAMILTON	FRANKLIN CO LINE TO CR 675E	HIP	2,400,000	STANDARD OVERLAY 6.98 Miles	9-00823-0100
					REHABILITATION - PAVEMENTS	3
ILL 14 MC LEANSBORO	HAMILTON	CR 675E TO MARSHALL AVE IN MCLEANSBORO	STP, S	750,000	DESIGNED OVERLAY 2.39 Miles	9-00823-0000
					REHABILITATION - PAVEMENTS	3
ILL 14 MC LEANSBORO	HAMILTON	0.2 MI W OF ILL 142 IN MCLEANSBORO (Bridges: 033-9900)	STP, S	2,000,000	VERTICAL REALIGNMENT BRIDGE REMOVAL/DEMOLITION 0.31 Miles	9-00564-0000
					RECONSTRUCTION - PAVEMEN	NTS
ILL 34 ILL 145 HARRISBURG	SALINE	US 45 TO JCT ILL 34/145	STP, S	2,400,000	STANDARD OVERLAY 5.95 Miles	9-00562-0000
HARRISDORG					REHABILITATION - PAVEMENTS	3
ILL 127 ILL 13 ILL 154	PERRY	INT AT THE PINCKNEYVILLE SQUARE	NHPP, S	4,400,000	INTERSECTION RECONSTN	9-00756-0000
PINCKNEYVILLE					MISCELLANEOUS IMPROVEME	NTS
ILL 127	PERRY	INT AT THE PINCKNEYVILLE SQUARE	S	250.000	UTILITY ADJUSTMENT	9-00756-0104
ILL 127 ILL 13 ILL 154 PINCKNEYVILLE			5	250,000		

MISCELLANEOUS IMPROVEMENTS

District 9

Route/ City	County	Location	Type Of Funds	Estimated Cost (Dollars)	Type of Work / TAMP	Project Nbr
ILL 127 ILL 13 PINCKNEYVILLE	PERRY	ILL 154 TO N OF RR UNDERPASS IN PINCKNEYVILLE	NHPP, S	450,000	STANDARD OVERLAY 0.64 Miles	9-00994-0000
					REHABILITATION - PAVEMENTS	5
ILL 127	JACKSON	0.5 MI S OF TOMCAT HILL LN S OF MURPHYSBORO	STP, S	750,000	SLOPE STABILIZATION	9-00892-0000
					MISCELLANEOUS IMPROVEME	NTS
ILL 127	UNION	0.5 MI N OF MILL CREEK (Bridges: 091-0067)	STP, S	400,000	BRIDGE DECK OVERLAY	9-00714-2221
					PRESERVATION - BRIDGES	
ILL 127	UNION	0.3 MI N OF MILL CREEK (Bridges: 091-0064)	STP, S	500,000	BRIDGE DECK OVERLAY	9-00714-2222
					PRESERVATION - BRIDGES	
ILL 142 ILL 142 A ILL 14	HAMILTON	NWCL OF MCLEANSBORO TO ILL 14	HIP	900,000	STANDARD OVERLAY 1.49 Miles	9-00826-0000
MC LEANSBORO						_
					REHABILITATION - PAVEMENTS	5
ILL 145	MASSAC	2.1 MI N OF ROSEBUD RD (Bridges: 064-7027)	STP, S	300,000	CULVERT REPLACEMENT	9-00806-0000
					MISCELLANEOUS IMPROVEME	NTS
ILL 148	WILLIAMSON	2.8 MI S OF ILL 13 AT CRAB ORCHARD LAKE (Bridges: 100-0069)	HIP	500,000	BRIDGE DECK OVERLAY	9-00714-2220
					PRESERVATION - BRIDGES	
ILL 149 DE SOTO MURPHYSBORO	JACKSON	ILL 13/127 IN MURPHYSBORO TO US 51 IN DESOTO	STP, S	1,900,000	STANDARD OVERLAY 6.16 Miles	9-00358-0000
					REHABILITATION - PAVEMENTS	5
ILL 149	FRANKLIN	BIG MUDDY RIVER 1.6 MI E OF ZEIGLER (Bridges: 028-0037)	HIP	1,000,000	BRIDGE DECK OVERLAY BRIDGE REPAIR	9-00636-0000
					PRESERVATION - BRIDGES	
ILL 149 ILL 184	FRANKLIN	INT ILL 149 & ILL 184 N OF ROYALTON	STP, S	2,000,000	INTERSECTION RECONSTN	9-00626-0000
ROYALTON					MISCELLANEOUS IMPROVEME	NTS

District 9

Route/ City	County	Location	Type Of Funds	Estimated Cost (Dollars)	Type of Work / TAMP	Project Nbr
Other Roads & Stree	<u>ets</u>					
OLD ILL 3	ALEXANDER	MILLER CREEK 1 MI N OF THEBES (Bridges: 002-0010)	STP, S	1,600,000	BRIDGE REPLACEMENT	9-97300-0100
					<b>RECONSTRUCTION - BRIDGES</b>	]
OLD US 51 COBDEN	JACKSON UNION	US 51 CONNECTOR IN MAKANDA TO CN RR BRIDGE IN COBDEN	STP, S	2,000,000	STANDARD OVERLAY 5.75 Miles	9-00030-0200
					REHABILITATION - PAVEMENTS	;
OLD US 51 COBDEN ANNA	UNION	CN RR BRIDGE IN COBDEN TO ILL 146 IN ANNA	STP, S	2,200,000	DESIGNED OVERLAY 5.61 Miles	9-00283-0000
					REHABILITATION - PAVEMENTS	;
POPLAR ST HARRISBURG	SALINE	E OF ILL 13 TO US 45 IN HARRISBURG	STP, S	800,000	STANDARD OVERLAY 1.41 Miles	9-00628-0000
					REHABILITATION - PAVEMENTS	;
POPLAR ST HARRISBURG	SALINE	ILL 13 TO 0.5 MI E IN HARRISBURG	STP, S	100,000	SMART OVERLAY 0.42 Miles	9-00628-0200
					PRESERVATION - PAVEMENTS	]
VARIOUS	DISTRICT-WIDE	BRIDGE DECK SEALING	S	250,000	BRIDGE DECK SEALING	9-00410-2200
					PRESERVATION - BRIDGES	
VARIOUS	DISTRICT-WIDE	DISTRICT MISCELLANEOUS	S	250,000	MISCELLANEOUS PROJECTS	9-00706-2200
					MISCELLANEOUS IMPROVEME	NTS
VARIOUS	DISTRICT-WIDE	DISTRICTWIDE GUARDRAIL HIT AND RUN	S	200,000	GUARDRAIL	9-00405-2200
					MISCELLANEOUS IMPROVEME	NTS
VARIOUS	DISTRICT-WIDE	MISCELLANEOUS UTILITY ADJUSTMENTS	S	250,000	UTILITY ADJUSTMENT	9-00072-2200
					MISCELLANEOUS IMPROVEME	NTS
VARIOUS	DISTRICT-WIDE	ADA IMPROVEMENTS	STP, S	150,000	ADA IMPROVEMENTS	9-00553-2200
					MISCELLANEOUS IMPROVEME	NTS
VARIOUS	DISTRICT-WIDE	HIGHWAY SAFETY IMPROVEMENT PROGRAM PROJECTS	HSIP, S	665,000	SAFETY IMPROVEMENTS	9-02200-3200
					MISCELLANEOUS IMPROVEME	NTS

**District 9** 

Route/ City	County	Location	Type Of Funds	Estimated Cost (Dollars)	Type of Work / TAMP	Project Nbr
SBI 147 2 10.000 OLMSTED	PULASKI	ILL 37 TO FRONT ST IN OLMSTEAD	S	250,000	STANDARD OVERLAY GUARDRAIL 0.22 Miles REHABILITATION - PAVEMENTS	9-00855-0100
		STATE ENGINEERING	PROJECT	ſS		
Interstates						
I 57 BENTON WEST CITY INA BONNIE	FRANKLIN JEFFERSON	MIDDLE FORK BIG MUDDY RIVER N OF WEST FRANKFORT TO I-64 S TRI-LEVEL INTCHG IN MT VERNON	NHPP, S	4,000,000	CONSTRUCTION ENGINEERING	9-00147-2105
BONNE					INITIAL CONSTRUCTION - PAVE	EMENTS
I 57 BENTON WEST CITY INA	FRANKLIN JEFFERSON	MIDDLE FORK BIG MUDDY RIVER N OF WEST FRANKFORT TO I-64 S TRI-LEVEL INTCHG IN MT VERNON	NHPP, S	5,000,000	CONSTRUCTION ENGINEERING	9-00147-2205
BONNIE					INITIAL CONSTRUCTION - PAVE	EMENTS
U.S. Routes						
US 51 US 60 US 62	ALEXANDER	OHIO RIVER BRIDGE 1 MI S OF CAIRO (Bridges: 002-0006)	NHPP, S	3,250,000	P.E. (PHASE II)	9-00600-1002
CAIRO					<b>RECONSTRUCTION - BRIDGES</b>	
Illinois Routes						
ILL 13	WILLIAMSON	SPILLWAY RD TO SHAWNEE TRAIL	NHPP, S	3,000,000	PRELIMINARY ENGINEERING	9-00475-2001 EMENTS

#### District 9

	Route/ City	County	Location	Type Of Funds	Estimated Cost (Dollars)	Type of Work / TAMP	Project Nbr
	Other Roads & Stree	e <u>ts</u>					
,	VARIOUS	DISTRICT-WIDE	RIGHT-OF-WAY SURVEYS	S	200,000	P.E. SURVEYS (ROW) MISCELLANEOUS IMPROVEME	9-00703-2200 NTS
,	VARIOUS	DISTRICT-WIDE	ON-CALL ENGINEERING	S	2,500,000	PRELIMINARY ENGINEERING MISCELLANEOUS IMPROVEME	9-00704-2200 NTS
,	VARIOUS	DISTRICT-WIDE	VARIOUS CONSTRUCTION ENGINEERING	S	1,500,000	CONSTRUCTION ENGINEERING MISCELLANEOUS IMPROVEME	9-00719-2201 NTS
,	VARIOUS	DISTRICT-WIDE	BRIDGE ENGINEERING	S	2,000,000	PRELIMINARY ENGINEERING	9-00718-2200 NTS
,	VARIOUS	DISTRICT-WIDE	BRIDGE ENGINEERING	S	2,000,000	PRELIMINARY ENGINEERING	9-00718-2201 NTS

#### STATE LAND ACQUISITION PROJECTS

	Illinois	Routes
--	----------	--------

ILL 14 MC LEANSBORO	HAMILTON	0.2 MI W OF ILL 142 IN MCLEANSBORO	S 500,000	LAND ACQUISITION 9-00564-	0103
				RECONSTRUCTION - PAVEMENTS	
ILL 37 BENTON	FRANKLIN	FRANKLIN CO LINE TO ILL 14 IN BENTON	STP, S 2,200,000	LAND ACQUISITION 9-00648-	0103
				REHABILITATION - PAVEMENTS	
ILL 37 MARION	WILLIAMSON	0.1 MI N OF WILDCAT DR TO ILL 148	STP, S 2,200,000	LAND ACQUISITION 9-00649-	0103
				REHABILITATION - PAVEMENTS	
Other Roads & Stre	<u>ets</u>				
VARIOUS	DISTRICT-WIDE	POST-LAND ACQUISITION ACTIVITY	S 100,000	POST-ACQUISITION ACTIVITY 9-00142-	2200
				MISCELLANEOUS IMPROVEMENTS	
VARIOUS	DISTRICT-WIDE	MISCELLANEOUS LAND ACQUISITION	S 240,000	LAND ACQUISITION 9-92240- MISCELLANEOUS IMPROVEMENTS	2200

District 9

Route/ City	County DISTRICT-WIDE	Location	Type Of Funds	Estimated Cost (Dollars)	Type of Work / TAMP	Project Nbr 9-00702-2201
	DISTRICT-WIDE	MISCELLANEOUS LAND ACQUISITION	5	750,000	MISCELLANEOUS IMPROVEME	
		LOCAL CONSTRUCTION	I PROJEC	CTS		
CH 2 LOG CABIN RD	FRANKLIN	JEFFERSON CO LINE TO ILL 14 (Sec. # 20-00189-00-RS)	STP, L	650,000	STANDARD OVERLAY 5.64 Miles	9-10649-0000
					REHABILITATION - PAVEMENTS	
CH 27 _AKE OF EGYPT RD	WILLIAMSON	S MARKET RD TO ILL 166 (Sec. # 18-00089-01-RS)	STP, L	950,000	STANDARD OVERLAY 4.85 Miles	9-10611-0000
					REHABILITATION - PAVEMENTS	
DIX IRVINGTON RD	JEFFERSON	US 51 RAMPS (NB) TO BOYD RD (Sec. # 17-00217-00-RS)	STP, L	1,500,000	STANDARD OVERLAY 7.17 Miles	9-10574-0000
					REHABILITATION - PAVEMENTS	
E DIVIDE RD	JEFFERSON	HARMONY LN TO N PAPERTOWN LN (Sec. # 18-00221-00-PV)	STP, L	1,000,000	RECONSTRUCTION 4.36 Miles	9-10609-0000
					RECONSTRUCTION - PAVEMEN	ITS
ELDORADO BLKTP RD	GALLATIN	AT N FORK SALINE RIVER 1.8 MI W OF ILL 1 (Bridges: 030-3007) (Sec. # 14-00080-00-BR)	STP, S, L	3,023,000	BRIDGE REPLACEMENT	9-10513-0000
					<b>RECONSTRUCTION - BRIDGES</b>	
ELKVILLE RD VERGENNES	JACKSON	ILL 127 TO HAULAGE RD (Sec. # 17-00178-00-RS)	STP, L	800,000	STANDARD OVERLAY 2.91 Miles	9-10582-0000
					<b>REHABILITATION - PAVEMENTS</b>	
FOREST RD	SALINE GALLATIN	AT LITTLE EAGLE CREEK 8 MI W OF ILL 1 (Bridges: 083-3011) (Sec. # 17-00157-00-BR)	FL, S	455,000	BRIDGE REPLACEMENT	9-10575-0000
		(360. # 11-00101-00-bit)			<b>RECONSTRUCTION - BRIDGES</b>	1
JOHNSTON CITY RD	SALINE	WILLIAMSON CO LINE TO HARCO RD (Sec. # 19-00160-00-RS)	STP, L	1,000,000	STANDARD OVERLAY 3.36 Miles	9-10617-0000
					<b>REHABILITATION - PAVEMENTS</b>	
MILLER RD	UNION	AT MILL CREEK TRIB 2.5 MI NE OF MILL CREEK (Bridges: 091-3189) (Sec. # 14-01207-00-BR)	STP, L	200,000	BRIDGE REPLACEMENT	9-10524-0000
						1

Page 9-9

**RECONSTRUCTION - BRIDGES** 

Page 9 - 10

District 9

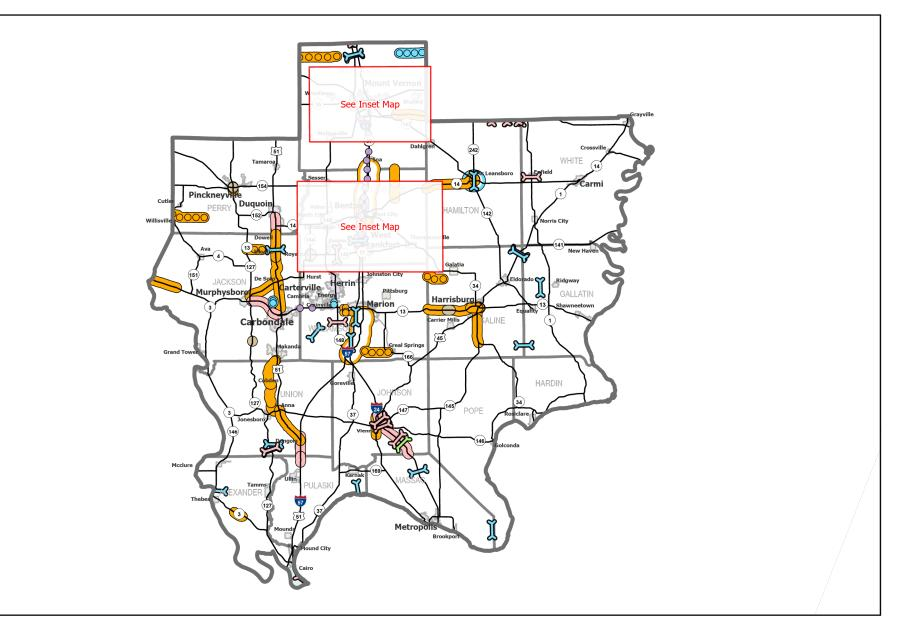
		District 5				
Route/ City	County	Location	Type Of Funds	Estimated Cost (Dollars)	Type of Work / TAMP	Project Nbr
NEW ERA RD CARBONDALE	JACKSON	RELOCATED AIRPORT RD TO S OF GLENN RD (Sec. # 18-00138-00-FP)	STP, L	485,000	RECONSTRUCTION 0.39 Miles	9-10607-0000
					RECONSTRUCTION - PAVEMEN	ITS
PYATT-CUTLER RD	PERRY	ILL 4 TO UNION SCHOOL RD (Sec. # 11-00137-00-RS)	STP, S	1,300,000	STANDARD OVERLAY 6.25 Miles	9-10456-0000
					<b>REHABILITATION - PAVEMENTS</b>	
SPILLWAY RD	WILLIAMSON	AT LITTLE GRASSY CREEK 4 MI S OF CARTERVILLE (Bridges: 100-3087) (Sec. # 19-00158-00-BR)	STP, L	450,000	BRIDGE REPLACEMENT	9-10628-0000
					<b>RECONSTRUCTION - BRIDGES</b>	]
TICK RIDGE RD	PULASKI	AT POST CREEK CUT-OFF 4 MI E OF GRAND CHAIN (Bridges: 077-3000) (Sec. # 12-00071-00-BR)	STP, S	2,831,000	BRIDGE REPLACEMENT	9-10552-0000
					<b>RECONSTRUCTION - BRIDGES</b>	]
UNIONVILLE RD	MASSAC	AT MUD CREEK 2.9 MI E OF UNIONVILLE (Bridges: 064-3006) (Sec. # 19-00100-00-BR)	STP, L	260,000	BRIDGE REPLACEMENT	9-10626-0000
					<b>RECONSTRUCTION - BRIDGES</b>	1
WASTENA ST BENTON	FRANKLIN	ILL 37 TO S MCLEANSBORO ST (Sec. # 11-00064-00-FP)	STP, L	1,250,000	DESIGNED OVERLAY WIDENING EXISTING PAVEMENT 0.55 Miles	9-10559-0000
					REHABILITATION - PAVEMENTS	
		LOCAL ENGINEERING	PROJEC <sup>-</sup>	тѕ		
CH 7 SHAWNEE COLLEGE RD	PULASKI	AT UNNAMED CREEK 2 MI SE OF ULLIN (Bridges: 077-5000) (Sec. # 18-00077-00-BR)	STP	24,000	P.E. (PHASE II)	9-10595-0002
		····· /			MISCELLANEOUS IMPROVEME	NTS
CH 27 LAKE OF EGYPT RD	WILLIAMSON	S MARKET RD TO ILL 166 (Sec. # 18-00089-01-RS)	STP	24,000	CONSTRUCTION ENGINEERING REHABILITATION - PAVEMENTS	9-10611-0003
					INCHABILITATION - PAVEIMENTS	

**District 9** 

Route/ City	County	Location	Type Of Funds	Estimated Cost (Dollars)	Type of Work / TAMP	Project Nbr
DIX IRVINGTON RD	JEFFERSON	US 51 RAMPS (NB) TO BOYD RD (Sec. # 17-00217-00-RS)	STP	40,000	CONSTRUCTION ENGINEERING REHABILITATION - PAVEMENTS	9-10574-0003
E DIVIDE RD	JEFFERSON	HARMONY LN TO N PAPERTOWN LN (Sec. # 18-00221-00-PV)	STP	8,000	CONSTRUCTION ENGINEERING RECONSTRUCTION - PAVEMEN	9-10609-0003
ELDORADO BLKTP RD	GALLATIN	AT N FORK SALINE RIVER 1.8 MI W OF ILL 1 (Bridges: 030-3007) (Sec. # 14-00080-00-BR)	STP	111,000	CONSTRUCTION ENGINEERING	9-10513-0003
					RECONSTRUCTION - BRIDGES	]
ELKVILLE RD VERGENNES	JACKSON	ILL 127 TO HAULAGE RD (Sec. # 17-00178-00-RS)	STP	8,000	CONSTRUCTION ENGINEERING REHABILITATION - PAVEMENTS	9-10582-0003
FOREST RD	SALINE GALLATIN	AT LITTLE EAGLE CREEK 8 MI W OF ILL 1 (Bridges: 083-3011) (Sec. # 17-00157-00-BR)	FL	20,000	CONSTRUCTION ENGINEERING	9-10575-0003
		(Sec. # 17-00157-00-BR)			RECONSTRUCTION - BRIDGES	]
JOHNSTON CITY RD	SALINE	WILLIAMSON CO LINE TO HARCO RD (Sec. # 19-00160-00-RS)	STP	16,000	CONSTRUCTION ENGINEERING	9-10617-0003
					REHABILITATION - PAVEMENTS	
MILLER RD	UNION	AT MILL CREEK TRIB 2.5 MI NE OF MILL CREEK (Bridges: 091-3189) (Sec. # 14-01207-00-BR)	STP	8,000	CONSTRUCTION ENGINEERING	9-10524-0003
					RECONSTRUCTION - BRIDGES	
NEW ERA RD CARBONDALE	JACKSON	RELOCATED AIRPORT RD TO S OF GLENN RD (Sec. # 18-00138-00-FP)	STP	32,000	CONSTRUCTION ENGINEERING	9-10607-0003
					RECONSTRUCTION - PAVEMEN	TS
PENTECOST RD OLD BAINBRIDGE TRAIL W MAIN ST/ OLD ROUTE 13 MARION	WILLIAMSON	PENTECOST RD: S OF W DEYOUNG ST TO OLD ROUTE 13; OLD BAINBRIDGE TRAIL: S OF W DEYOUNG ST TO OLD ROUTE 13; W MAIN ST / OLD ROUTE 13: N PLAINS AVE TO BOSWELL RD (Sec. # 19-00125-00-RS)	STP	32,000	P.E. (PHASE II)	9-10627-0002
					REHABILITATION - PAVEMENTS	
PYATT-CUTLER RD	PERRY	ILL 4 TO UNION SCHOOL RD (Sec. # 11-00137-00-RS)	STP	8,000	CONSTRUCTION ENGINEERING	9-10456-0003
					REHABILITATION - PAVEMENTS	

District 9

Route/ City	County	Location	Type Of Funds	Estimated Cost (Dollars)	Type of Work / TAMP	Project Nbr
S ACCESS RD HERRIN	WILLIAMSON	GRAND AVE TO 0.5 MI S IN HERRIN (Sec. # 14-00054-01-PV)	HPP, L	125,000	P.E. (PHASE I) P.E. (PHASE II) RECONSTRUCTION - PAVEMEN	9-10150-0011 TS
SPILLWAY RD	WILLIAMSON	AT LITTLE GRASSY CREEK 4 MI S OF CARTERVILLE (Bridges: 100-3087) (Sec. # 19-00158-00-BR)	STP	24,000	CONSTRUCTION ENGINEERING RECONSTRUCTION - BRIDGES	9-10628-0003
TICK RIDGE RD	PULASKI	AT POST CREEK CUT-OFF 4 MI E OF GRAND CHAIN (Bridges: 077-3000) (Sec. # 12-00071-00-BR)	STP, S	283,000		9-10552-0003
WASTENA ST BENTON	FRANKLIN	ILL 37 TO S MCLEANSBORO ST (Sec. # 11-00064-00-FP)	STP	120,000	RECONSTRUCTION - BRIDGES CONSTRUCTION ENGINEERING REHABILITATION - PAVEMENTS	9-10559-0003

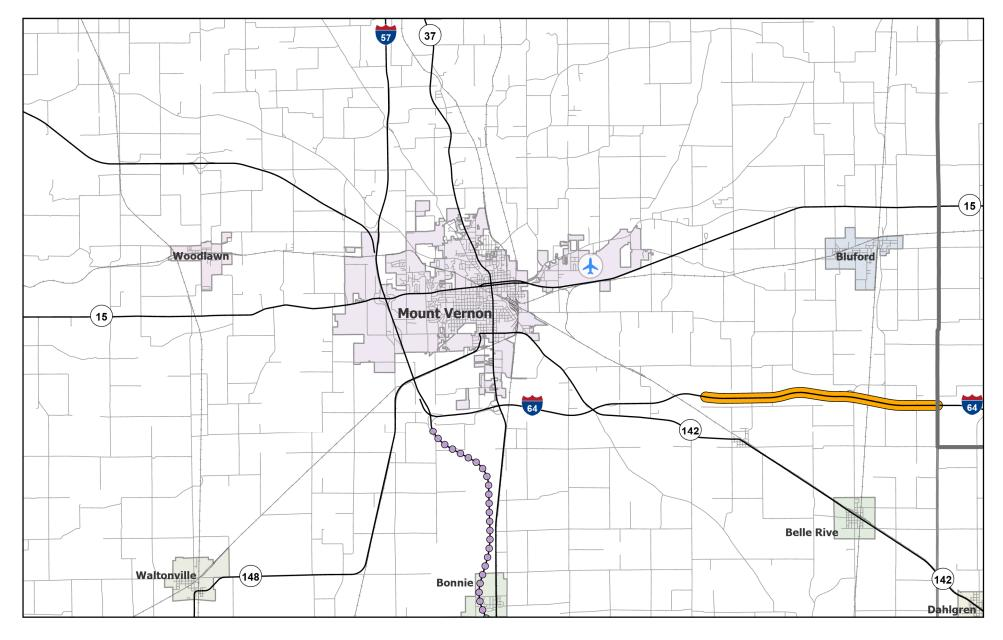




## **DISTRICT 9**

Region 5 Engineer, Keith Roberts (Acting) State Transportation Building 2801 W Murphysboro PO Box 100 Carbondale, IL 62903-0100

	Construction	Engineering	Land Acquisition	Bridge Improvement
Initial Construction		0000		¥
Preservation		0000		¥
Reconstruction		0000	$\bigcirc$	<b>&gt;</b>
Rehabilitation		0000	$\bigcirc$	<b>&gt;&gt;</b>
Maintenance		0000	$\bigcirc$	¥
Miscellaneous		0000	$\bigcirc$	¥
	Initial Construction Preservation Reconstruction Rehabilitation Maintenance	Initial ConstructionImage: ConstructionPreservationImage: ConstructionReconstructionImage: ConstructionRehabilitationImage: ConstructionMaintenanceImage: Construction	Initial Construction OCO Preservation OCO Reconstruction OCO Rehabilitation OCO Maintenance OCO	Initial Construction



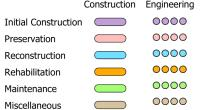
### DISTRICT 9

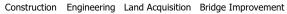
MT VERNON AND VICINITY

Region 5 Engineer, Keith Roberts (Acting) State Transportation Building 2801 W Murphysboro PO Box 100 Carbondale, IL 62903-0100

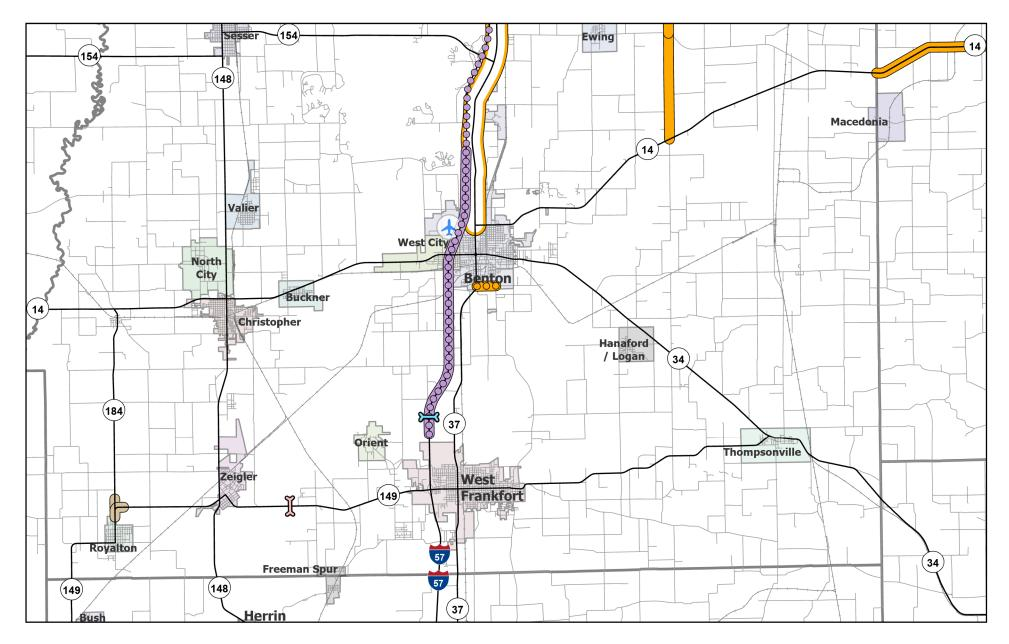


TAMP Category





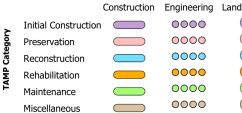






Region 5 Engineer, Keith Roberts (Acting) State Transportation Building 2801 W Murphysboro PO Box 100 Carbondale, IL 62903-0100





Construction Engineering Land Acquisition Bridge Improvement

