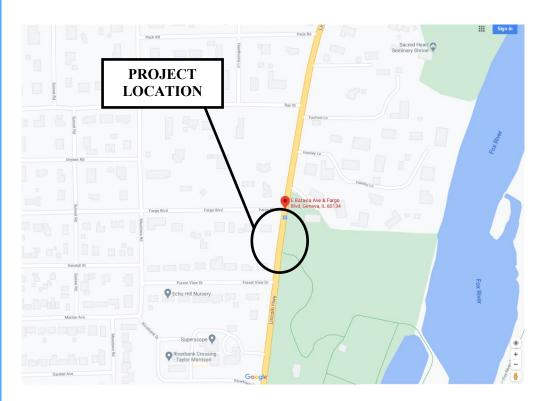
linois Department of Transportation

Section 4(f)/106 De Minimis Documentation

IL 31 0.05 MILES SOUTH OF FARGO BLVD



City of Geneva Kane County, Illinois

Illinois Department of Transportation Office of Highways, Project Implementation District 1/Region 1 February 2023

TABLE OF CONTENTS

ITEM

DE MINIMIS DOCUMENTATION

1.	Project Description	3
2.	Section 4(f) Resources	3
3.	Description and Intended Section 4(f) Resource Use	4
4.	Description of Efforts to Avoid, Minimize & Mitigate or Enhance Resource	6
5.	Evidence of Opportunity for Public Review and Comment	7
6.	Evidence of Coordination with Official(s) with Jurisdiction (OWJ)	7
7.	Supporting Documentation	8

ATTACHMENTS

Project Location Map	A-1
Existing Aerial	A-2
Preliminary Proposed Plan and Profile & Cross Sections	A-3
Photographs of Resource	A-4
Newspaper Public Comment Display Ad & Public Outreach	A-5
Forest Preserve District of Kane County Correspondence	A-6
IDOT, FPDKC, & City of Geneva Coordination Meetings	A-7
Other Resource Information	A-8

1. Project Description

- a. Project Number: P-91-048-18
- b. Project Name: IL 31 over Ditch, 0.05 miles south of Fargo Boulevard
- c. Location: City of Geneva (City), Kane County
- d. Project Type: Culvert Replacement
- e. Project Length: 0.096 miles (505 feet)
- f. NEPA Class of Action: Federal Approved Categorical Exclusion
- **g. Purpose and Need of the Project:** The purpose of this project is to replace the masonry arch culvert beneath IL 31, approximately 0.05 miles south of Fargo Blvd. This is needed in order to address the structural deficiencies and hydraulic capacity issues of the existing culvert. (See Attachment A-1 for location of improvements)
- **h. Project Status:** The Illinois Department of Transportation (IDOT) is nearing completion of a preliminary engineering and environmental study (Phase I). This improvement is included in the Department's FY 2023-2028 Proposed Highway Improvement Program. Current engineering efforts are targeted to enable a contract letting in the middle years of our current multi-year program contingent upon plan readiness, land acquisition, and funding availability through our future annual legislative appropriations.

2. Section 4(f) Resource

- a. Name of Resource: Fabyan Forest Preserve
- **b. Type of Resource:** Recreational and Cultural Center, Public Park/Recreational Area
- **c.** Official with Jurisdiction (OWJ): Forest Preserve District of Kane County (FPDKC)
- d. Description of role/significance in the community: Fabyan Forest Preserve is located just north of Fabyan Parkway on the southern end of Geneva on the Fox River. There are entrances to the Forest Preserve on both IL 25 and IL 31. Fabyan Forest Preserve is a heavily used preserve, owing to its location on the Fox River and its numerous natural and historic features. Visitors spend time fishing along its river shores while others jog and bike along the trails and across the river bridge. Other visitors explore the historic elements remaining in the preserve, especially the Fabyan Villa Museum, the Japanese Tea Garden, and the

Fabyan Windmill.

Fabyan Forest Preserve was once part of the large country estate of George and Nelle Fabyan. In the early 1900's the Fabyans bought a farmhouse and ten acres of land south of Geneva. Over the years they acquired 300-plus acres and developed the property into an estate called "Riverbank". Riverbank was composed of a farm, greenhouses, a windmill, Japanese Gardens, arbors and grotto, and pools and ponds. In 1907, the Fabyans contracted Frank Lloyd Wright to redesign the farmhouse into a larger home they called "The Villa". After the Fabyans passed in 1936 and 1939, the Forest Preserve District of Kane County purchased 235 acres of the estate and created the preserve. In 1979 The Dutch Windmill was listed on the National Register of Historic Places and in 1984 The Villa was also listed. The Fabyans and their Riverbank estate. The museum and Japanese Garden are open from May through mid-October.

3. Description of Intended Section 4(f) Resource Use

a. Type and Acres of Impact:

Section 4(f) Public Park and Recreational Areas:

There are 0.045 acres of temporary easement and 0.232 acres of permanent easement of the 31.65 acres of Fabyan Forest Preserve parcel with the Property Index Number (PIN) 12-10-476-003 required to replace the existing masonry culvert located beneath IL Route 31, 0.05 miles South of Fargo Blvd. The proposed 5'x4' box culvert is approximately 92' in length with a 0.4% slope. The culvert replacement will require a temporary easement from the Fabyan Forest Preserve property to provide construction access to the structure. The culvert replacement will also require a permanent easement from the Fabyan Forest Preserve property for the construction of the proposed culvert, for future maintenance of the proposed culvert, to provide access for construction equipment, to grade along the new culvert, and for the construction of the rip rap apron.

There is an existing stone wall along the Fabyan Forest Preserve along IL 31 that is presumed to have been built by Colonel Fabyan according to FPDKC staff. The wall does not serve a recreational purpose for the property. The wall sits on top of a FPDKC culvert that connects to IDOT's culvert. The wall is currently slanted and falling due to settlement on the Forest Preserve's property as well as due to the wall's own deterioration. The FPDKC has requested to replace the culvert on their property to improve drainage and reduce erosion along the creek on their property. This will require the replacement of the stone wall over the culvert. See Attachment A-3 for the proposed improvement plans.

Section 106 Historic Preservation Act:

IDOT reviewed State Historic Preservation Officer's (SHPO) Historic Architectural Resources Geographic Information System (HARGIS), IDOT's Illinois Historic Bridge Inventory, and the National Register of Historic Places (NRHP) database for historic properties within the project study area. The existing culvert structure is not listed in these databases; however, there is one property listed in the NRHP in the Area of Potential Effect (APE) within our project study limits:

• Fabyan Villa / Fabyan Museum at 1511 S. Batavia (NRHP Listed Ref. # 84001128)

Along with the Fabyan Villa / Fabyan Museum, The Dutch Windmill is listed in the NRHP. Although it is a part of the Fabyan Villa and Museum property, it is outside of the Area of Potential Effect and as such, no impacts are expected.

The driveway south of the culvert replacement provides access to employees and as needed, serves to provide an ADA accessible entrance for patrons entering the Fabyan Museum by allowing driving to the museum's back entrance. Throughout construction, IDOT expects this driveway to remain open for the majority of construction activities to continue to allow employee and ADA accessibility into the Museum.

There is an existing stone wall along the Fabyan Forest Preserve along IL 31 that is presumed to have been built by Colonel Fabyan according to FPDKC staff. The wall sits on top of a FPDKC culvert that connects to IDOT's culvert. The wall is currently slanted and falling due to settlement on the Forest Preserve's property as well as due to the wall's own deterioration. The FPDKC has requested to replace the culvert on their property to improve drainage and reduce erosion along the creek on their property. This will require the replacement of the stone wall over the culvert. See Attachment A-3 for the proposed improvement plans.

IDOT was able to make modifications to the proposed scope of work to avoid any permanent property acquisitions or impacts to the contributing elements of the landscape of the Fabyan Museum, as such no impacts or effects are expected to this resource.

b. Existing Function of Impacted Acres: The Fabyan Forest Preserve property needed for the permanent and temporary easements on the east side of IL 31 is currently wooded area with no recreational use. According to a tree survey conducted by IDOT, approximately twenty-one trees (4" dbh or greater) exist on FPDKC property within the proposed permanent and temporary easements. Approximately seventeen of the twenty-one trees will be impacted for the proposed

improvement and construction access. There is a staff/ADA driveway entrance to the Fabyan Forest Preserve on the east side of IL 31 between Fargo Boulevard and Forest View Drive. There are no anticipated negative impacts to the operations and recreational use of the Fabyan Forest Preserve based on the proposed easements.

The east section of the existing culvert beneath IL 31 lies inside the Fabyan Forest Preserve and as such avoidance of the resource is not feasible. The proposed culvert will be constructed in the same location as the existing culvert. The proposed culvert will be consistent with the function and significance of the current land use. The existing limestone wall surrounding Fabyan Villa runs parallel to IL 31 on the east side (west side of the Fabyan Forest Preserve). The east sections of the existing and proposed culverts run beneath the existing limestone wall and avoidance of the resource is not feasible. Therefore, a portion of the wall will need to be removed during construction and replaced afterwards in accordance with its historic features.

It is anticipated that IL 31 over ditch will require a detour in order to remove and replace the culvert. Access to the staff driveway entrance will be maintained during construction; however, traffic will likely be detoured southbound only.

4. Description of Efforts to Avoid, Minimize, and Mitigate/Enhance the Resource

- **a.** The east section of the existing culvert beneath IL 31 lies within the Fabyan Forest Preserve property and the proposed culvert will be constructed in the same location as the existing culvert. As such avoidance of the resource nor acquisition of a permanent easement from the Forest Preserve property are feasible.
- **b.** The existing and proposed culverts lie beneath the existing limestone wall and avoidance of the resource is not feasible. Approximately 20 feet of the limestone wall will need to be removed and replaced in accordance with its historic features by corresponding specialists.
- c. IDOT has minimized additional impacts to the limestone wall by selecting the storm sewer alternative on the west side of IL 31 rather than on the east side to not impact additional segments of the wall. Two storm sewer alternatives were analyzed. The first alternative consists of replacing a small portion of the 36" storm sewer on the west side of IL 31. The second alternative proposed that the 36" storm sewer be redirected to cross underneath IL 31 to the east side of the road at the intersection with Fargo Blvd. The storm sewer on the east side of the road would be increased to 36" heading south until it reached the proposed culvert at the downstream end. The latter alternative was rejected because it was more expensive, would impact significantly more

of the masonry wall, and likely require additional right-of-way from the Fabyan Forest Preserve.

- **d.** The utilization of a detour for construction will also minimize impacts to the Fabyan Forest Preserve property. By closing the roadway, construction crews may utilize a smaller temporary easement area. This closure will allow the contractor to access the structure from IL 31 and minimize impacts to the Fabyan Forest Preserve and surrounding masonry wall. Construction time will also be significantly reduced through the use of a detour which will minimize the length of time patrons of the Fabyan Forest Preserve and Fabyan Museum are impacted.
- e. Access to the staff/ADA driveway entrance to the Fabyan Estate will be maintained throughout the entire duration of construction so long as no driveway work is taking place. In order to facilitate the structure and storm sewer replacements, the easements of the remaining properties could not be avoided. Construction access to these properties will be maintained throughout the entire length of construction.
- **f.** The project will benefit the Fabyan Forest Preserve, Fabyan Villa Museum, and its surrounding residents by improving drainage, maintaining a safe roadway, replacing the structurally deficient culvert, replacing the deteriorated stone wall, and providing an ADA compliant sidewalk for pedestrians on the west side of IL 31. The project also relocates the existing sidewalk to provide additional room for a future shared-use path on the west side of IL 31.
- **g.** In order to facilitate the improvements to the FPDKC culvert as well as the repairs to the stone wall, the FPDKC staff will look to have the necessary easements donated to IDOT.
- h. Commitments for mitigation or enhancement:
 - Staff/ADA driveway access will be maintained during construction.
 - The limestone wall will need to be replaced and restored in accordance with its historic features.

5. Evidence of Opportunity for Public Review and Comment:

a. A newspaper ad was posted in the Daily Herald and Kane County Chronicle on May 26th, 2022 and June 9th, 2022 to encourage the public to review the Section 4(f) documents. Copies of the documents were posted on the IDOT website and hard copies were made available for review at the IDOT and FPDKC regional offices to allow the public an opportunity to review and comment on the Section 4(f) impacts (see Attachment A-5). No comments have been received to date.

6. Evidence of Coordination with Official(s) with Jurisdiction

Correspondence:

- a. IDOT Initial Letter to FPDKC dated October 23, 2018 (see Attachment A-6)
- **b.** FPDKC Response to IDOT dated December 14, 2018 (see Attachment A-6)
- **c.** IDOT Letter to FPDKC Requesting Review of the Section 4(f) De Minimus dated April 13, 2022 (see Attachment A-6)
- **d.** IDOT Letter of Intent to FPDKC dated October 25, 2022 (see Attachment A-6)

Meetings:

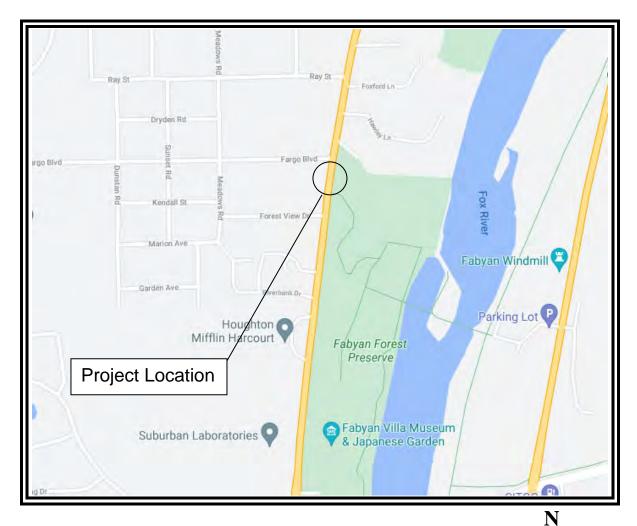
- e. Meeting Minutes from IDOT/City of Geneva Proposed Improvement Presentation Meeting dated May 28, 2018 (see Attachment A-7)
- f. Meeting Minutes from IDOT/FPDKC Site Visit Meeting dated May 30, 2019 (see Attachment A-7)
- **g.** Meeting Minutes from IDOT/City of Geneva/FPDKC Cost Participation and Maintenance Responsibilities Meeting dated September 19, 2022 (see Attachment A-7)
- **h.** Meeting Minutes from IDOT/FPDKC Letter of Intent and Section 4(f) Meeting dated December 13, 2022 (see Attachment A-7)

7. <u>Supporting Documentation</u>

a.	Project Location Map A-1
b.	Aerial View
c.	Preliminary Plan & Profile and Cross Section Sheets A-3
d.	Photographs of Resources
e.	Newspaper Public Comment Display Ad A-5
f.	Forest Preserve District of Kane County Correspondence A-6
g.	IDOT, FPDKC & City of Geneva Coordination Meetings A-7
h.	Other Resource Information

A-1 PROJECT LOCATION MAP

LOCATION MAP



Route:

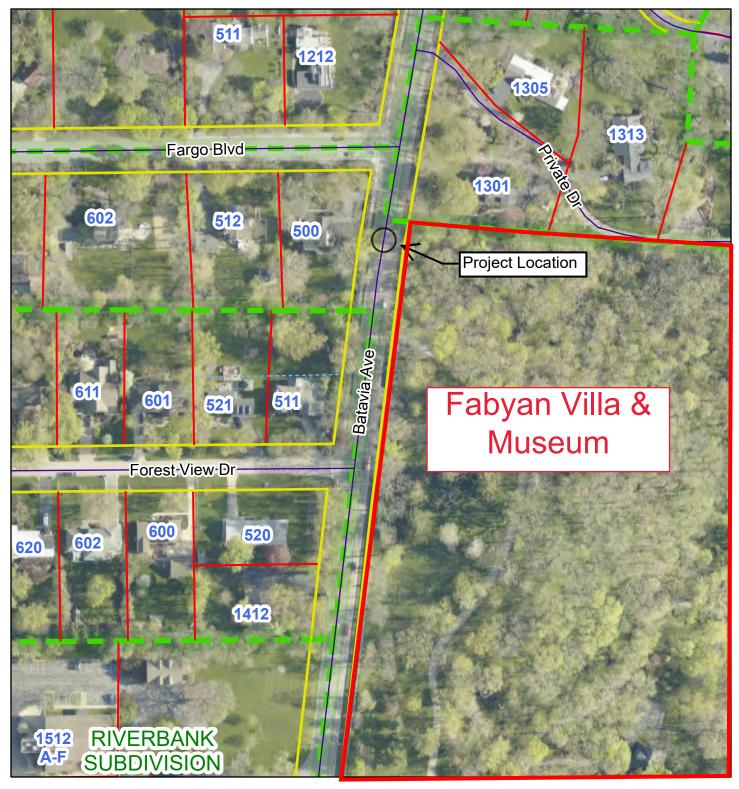
Limits: Municipality: County: IL Route 31 (S Batavia Ave) FAU 3887 0.05 mi south of Fargo Blvd City of Geneva Kane




P-91-048-18

A-2 AERIAL VIEW

IL 31 Culvert Aerial View



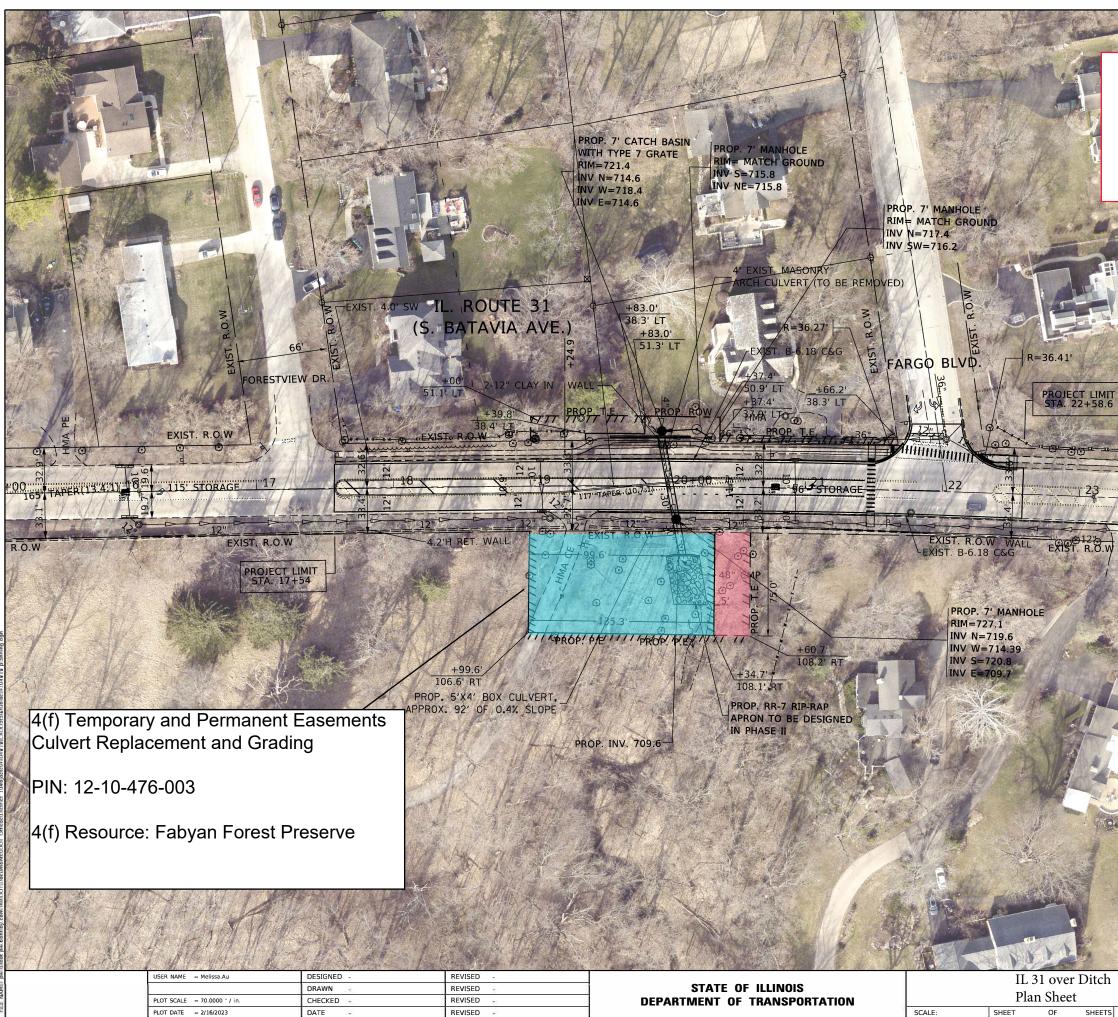




Sources: Esri, Airbus DS, USGS, NGA, NASA, CGIAR, N Robinson, NCEAS, NLS, OS, NMA, Geodatastyrelsen, Rijkswaterstaat, GSA, Geoland, FEMA, Intermap and the GIS user community, Esri Community Maps Contributors, County of Kane, BuildingFootprintUSA, Esri Canada,

A-2

A-3 PRELIMINARY PLAN & PROFILE AND CROSS SECTION SHEETS



LEGEND

Red = Temporary Easement Blue = Permanent Easement

EXIST. 4.

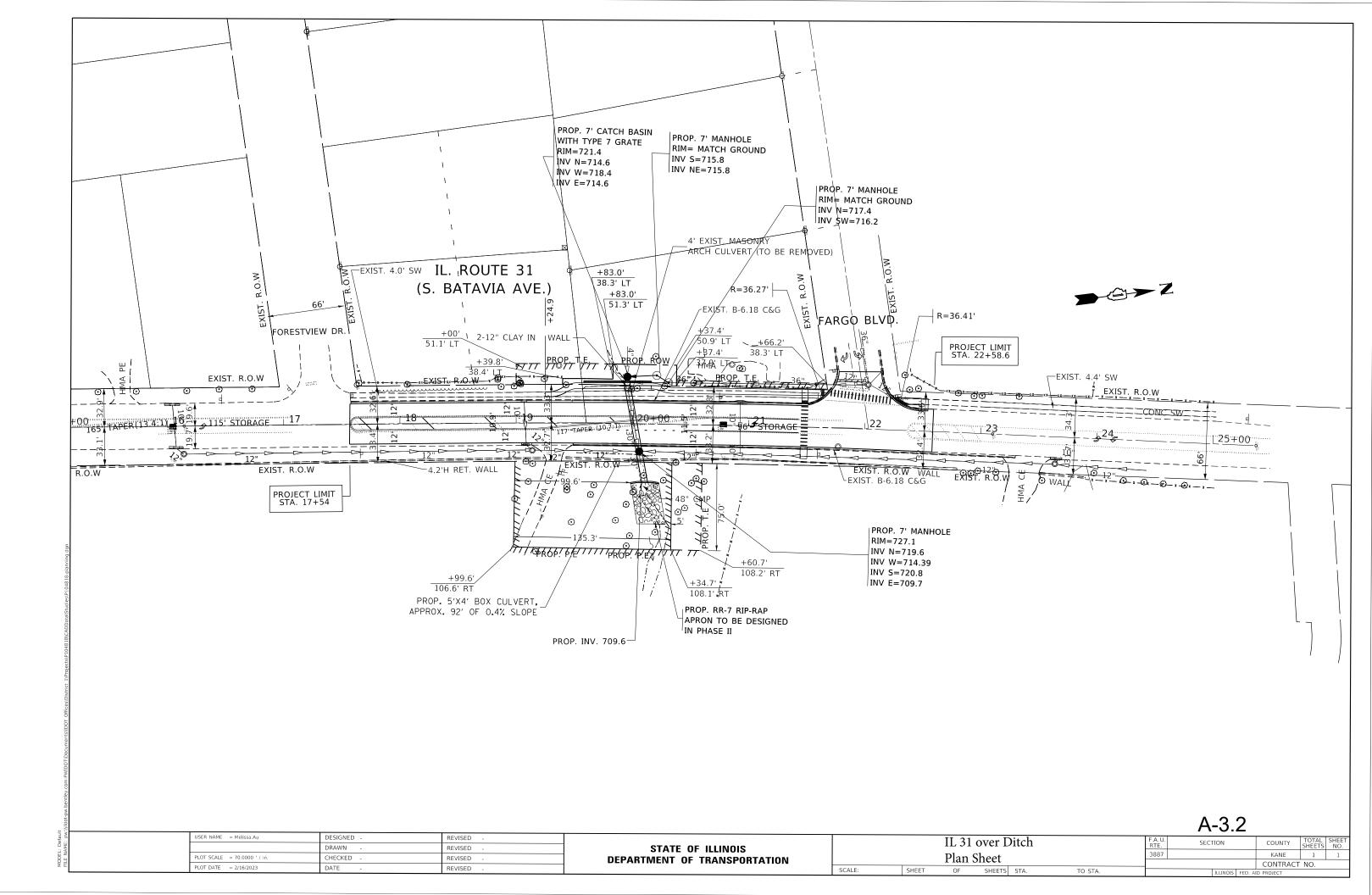
O WALL

EXIST. R.O.V


25+00

124

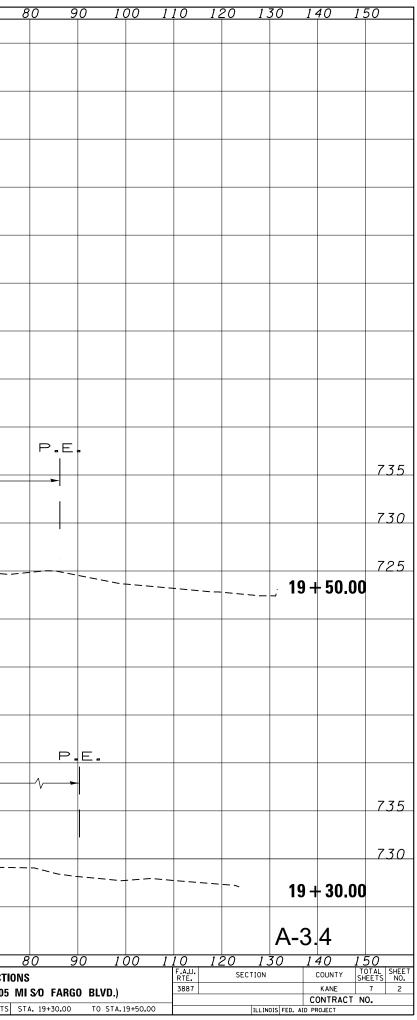
	and the second second	2 Mitz		Entra,		4	
h		F.A. L RTE.	. SEC	TION	COUNTY	TOTAL SHEETS	SHEET NO.
		3887			KANE	1	1
					CONTRACT	NO.	
TS	STA. TO STA	. (<u>)</u>		ILLINOIS FED). AID PROJECT		



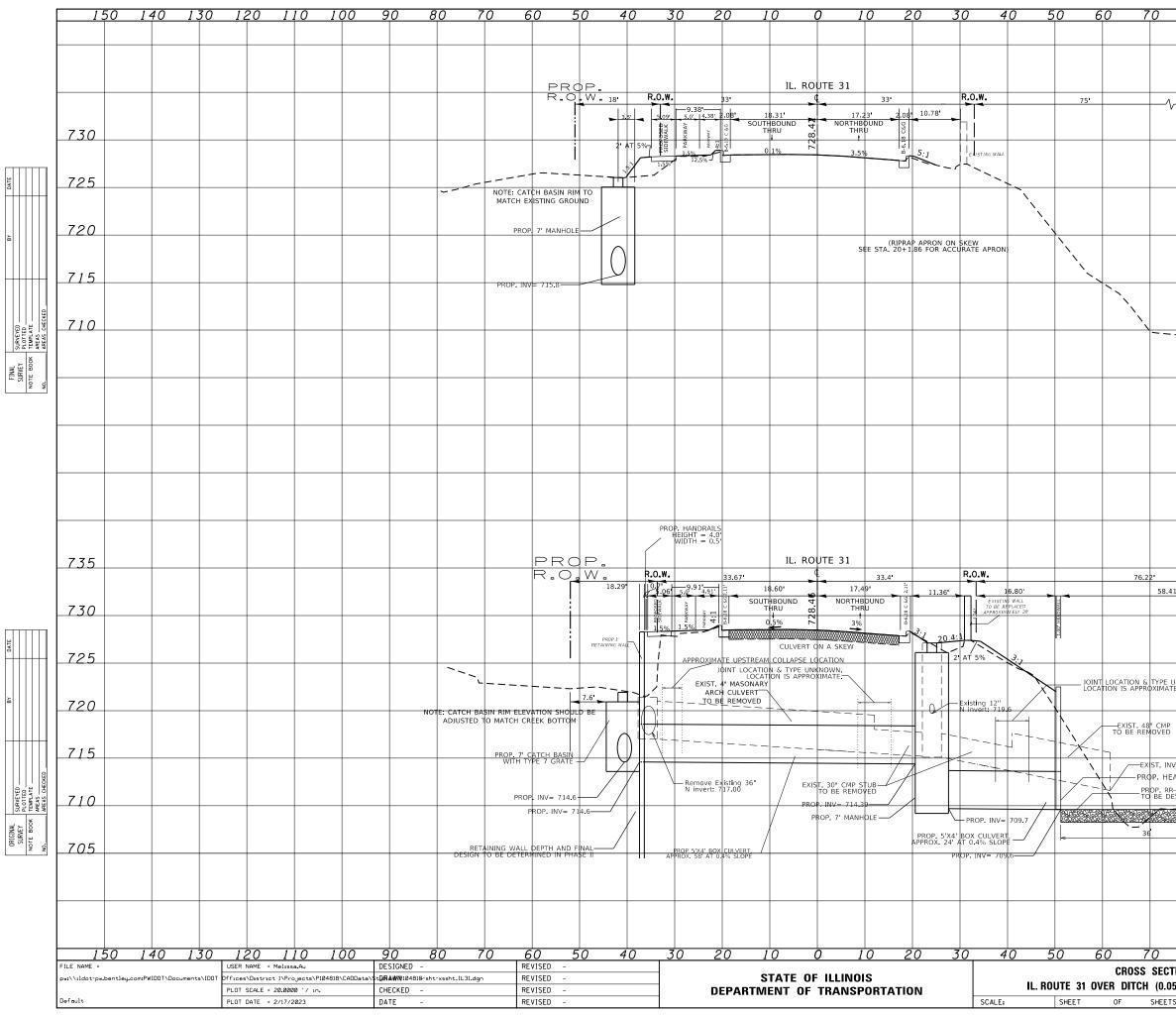
	1	<u>50 1</u>	40 1	30	120	110	100	90	8	07	0	50	50	40	30) 2	0	! 0	0	10	20	30	40	50	60	70	
	740												Ē.		.0.W.			IL. P	OUTE 31			R.O.W.					
DATE	735												-	.00'		3 76 8	NI 17	90'		32.88	12.93					75'	
B	730															LL & SIDEWALK	<u> </u>	5%	729.4	THBOUND THRU 3.5%							
													<u> </u>														
SURVEYED PLOTTED TEMPLATE AREAS AREAS CHECKED																											
FINAL SURVEY NOTE BOOK NO. ARE																											
	740													F	R.O.W.		32.6' —	IL. R		33.40'		R.O.W.					
	735														İ	EXISTING SIDEWALK PARKWAY 6.	70 7 7 7 7 7 7 7 7 7 7 7 7 7 7 7 7 7 7		NOP 69	17.37 THBOUND THRU	13.69		VG WALL				
	730															UIS 1.2%	<u>іші</u> •	.5%	730	2.5%							
DATE																											
à																											
CKED																				33.32		R.O.W.					
ORICINAL SURVEY NOTE BOOK NOTE BOOK REAS AREAS CHECHED NO.	735													<		SC	WITH FORE UTHBOUND THRU I		31.39	19.41 THBOUND THRU	-						
ORIG SUR NOTE NO.	730														1.5%			γ.5%		3.0%							
	FILE NAME :	:	240 1 PWIDOT \Documen	USE	R NAME = Me		100 04818\CADDet		GNED -	0 7	R	50 EVISED - EVISED -	50	40	<u> </u>) 2		10 TATE (O O DF ILLIN	<u>10</u>	20	30	40	50		70 Cross sec	
	Default			PLO	DT SCALE = 20 DT DATE = 2/	.0000 ′⁄ in.			KED –		R	EVISED - EVISED - EVISED -			-	DI	EPARTN	ENT O	TRANS	SPORTA	TION	sc	ALE:		E 31 OVER HEET C	DITCH (O. DF SHEE	



	1	<u>50 1</u>	40 1	30	<u>120 1</u>	10 1	<u>00 90</u>	80	70	60	50	40 3	30 2	20	10	<u> </u>	0 2	<u>20 .</u>	30	40	50	60	70
			-															-					
DATE																							
BY																							
D HECKED																							
SURVEYE SURVEYE PLOTTEC PLOTTEC AREAS																							
F INAL SURVEY NOTE BOOK NOTE BOOK AREAS CHECKE																							
										-		ROP.											
	735											R.O.W.		33.48'			<u>32.52</u> 8	11	R.O.W.		+~	7	5.0
	730											0.0 0.0 0.0 0.0 0.0 0.0 0.0 0.0 0.0 0.0	9.62 5.0 4.62	SOL	17.99' ITHBOUND THRU J C			10.04'	EXISTING WALL				
													1.5% 12.55% 1' AT		1%				// 				
	725											1' AT 5%	6					1' AŤ 5%				<u> </u>	
μ																							
DATE																							
B																							
											T.E.				IL. RO	UTE 31							
ORIGINAL SURVEY SURVEYED SURVEY PLOTTED NOTE BOOK TEMPLATE AREAS NO. AREAS CHECKED	775										18.00	R.O.W.		33.34 —			32.66' —		R.O.W.				75'
4AL EY BLOI 300K TEME AREA	735										 			SOUT	7.92' HBOUND HRU ௴		.03 IBOUND IRU		+ +				
ORIGI SURV NOTE 1	730									_			2.7 PROPOSED	EXISTING	+ 6 0.5%		1						
																		r 	-				
															_								
		50 1	40 1	30	120 1	10 1	00 90	80	70	60	50	40 3	30 2	20	10	0 1	0 2	20 .	30	40	50	60	70
	FILE NAME =			USE hts∖IDOT Offi	ER NAME = Melis ces\District l\P	sa.Au rojects\P104818	DESIC	GNED – №104818-sht-xssht_IL	31.dgn	REVISED REVISED	-				STATE OI	F ILLINO	IS					CROS	S SECTIO Ch (0.05
	Default				OT SCALE = 20.00 OT DATE = 2/17,		CHECI	KED - -		REVISED REVISED	-		D	EPARTI	MENT OF	IKANSF	υκιατί	UN	SCALE		SHEET	OF	SHEETS

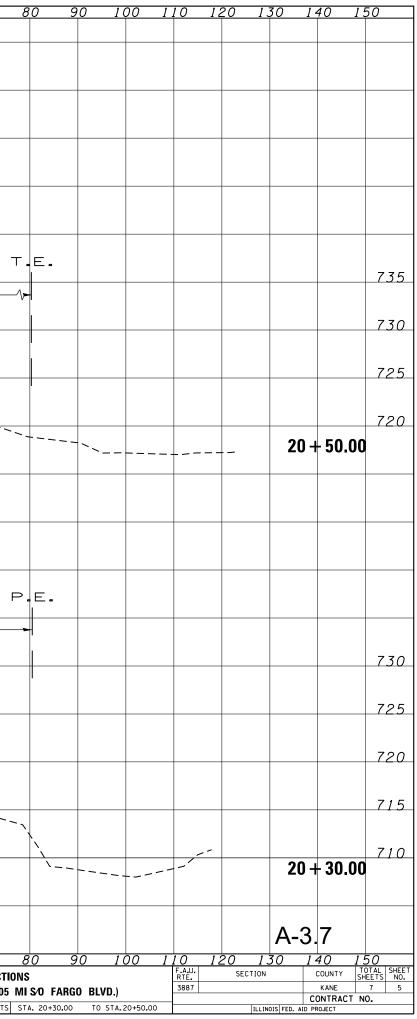


	15	0 14	40 1.	<u>30 1</u>	20	110	100	90	80	70	60	50	40	30	20	10	0	10 2	20	30	40	50 (60	70	80	<u>90 1</u>	100 11	0 120	130 1	40 1	50
_																															
5															_																
5																															
CKED																															
CURVEYED PLOTTED FEMPLATE REAS																															
FINAL SURVEY NOTE BOOK REALATE AREAS NOAREAS CHEC																															
FIN SUR NOTE NO.																															
											_			PROP. HANDRA HEIGHT = 4 WIDTH = (HLS 4.0 0.5																
																	OUTE 31								P	E.					
	735										R.	ROP. O.W.	R.0.1	W. 33.15'				8 32.85 ∾		R.O.W.			7	5'	,						735
DATE	770													0 5.0 4.77		18.34 OUTHBOUND THRU	17.2 NORTHE		11.38		17.52'			56.48	,	► ►					770
	730										_	PROP. RETAINING		All X 12.5%	7	THRU 0 0.5%	20 THF 2 1 39	9	5.,		EXISTING WALL TO BE REPLACED APPROXIMATELY 20	0. HEADWA									730
ā												RETAINING		1' AT	- 5- 8000000																705
	725								·	_			RELIEN		cu	JLVERT UNDER H T STA 20+1.86 F CULVERT	ERE. SEE CROS	55 SECTION	1' AT 5%	2' AT 5%											725
	700															CULVERT	IS ON A SKEV	V				1									700
	720																					\parallel									720
ORIGINAL SURVEY SURVEY NOTE BOOK TEMPLATE AREAS NO. AREAS CHECKED										RETAINING W	VALL DEPTH	AND FINAL										l i	(RIPRAP A	PRON ON SI	KEW						7.5
SURVE PLOT AREAS AREAS	715								DES	IGN TO BE DE	ETERMINED	IN PHASE II										SEE S	TA 20+1.86 PROP. RR TO BE DE	FOR ACCUR 7 RIPRAP AP 516NED IN P	KEW ATE APRON) PRON PHASE II						715
DRIGINAL SURVEY DTE BOO																				PROP. IN	/= 712.27		5.7	\							740
y y y	710																						-								710
																													20	+ 00.00	
													+						+	_											
																													A-3	.5	
	15	0 14	40 1.				100		80		<u>60</u>	50	40	30	20	10	0	10 2	20	30	40	50 0				90 1		<u>10 120</u>	130 1	40 1	50 DTAL SHEET
	FILE NAME = pw:\\ildot-pw.be	antley.com:PW]	DOT\Document:	s∖IDOT Office		\Projects\P10		DESIGNED -	nt-xssht_lL31.d	gn f	REVISED	-		_		STATE O	F ILLINO		0.04		IL. B	DUTE 31 0		S SECTIO H (0.05	NS MIS⁄0 Far(GO BLVD.)		F.A.U. RTE. 3887		KANE	OTAL SHEET IEETS NO. 7 3
	Default				SCALE = 20. DATE = 2/1	.0000 ′/ in. 17/2023		CHECKED - DATE -			REVISED REVISED	-			JEPAR	TMENT OF	IKANS	UKIATI	UN	sc	ALE:	SHEET	OF		STA. 20+00.00				ILLINOIS FED. AID	CONTRACT N PROJECT	0.




8	0 9	0 10	00 1	10 12	20 13	30 14	40 15	50
	<u> </u>							-
P	E.							
·								
								730
!								
								725
								720
								715
								710
			~.					
			· · · .			20 -	- 20.00	
						207	20.00	
	_	_						
	Ρ.	E.						735
	_1							
1'	-\ -							
	V							730
								_/ _/
								705
								725
JNKNOW	/N.							
É.								
								720
								_
	-							715
V= 711 ADWAL								
	AP APRON IN PHASE II							
		+						710
		1 ^{2.7} µ	· ` ` ` `					
		Ŷ	``	-				
						20-	- 01.86	705
						A-3.	6	
		-						
8	<u>0 9</u>	0 10	00 1	<u>10 12</u> FAUL			40 15	50 Ital Sheet
IONS				F.A.U. RTE.	SECTION			TAL SHEET
	S⁄O FARG	D BLVD.)		3887		C.(NTRACT NO	7 4 D.
S STA.	20+01.86	TO STA.2	0+20.00		ILLIN	DIS FED. AID PF		


	1	50	140	1.	30	12	0	110	1	00	90)	80	7	70	60)	50	4	0	30	20	10)	<u>o</u>	10	2	0	30	4	0	50	60	0 70
																					+								+					
																					+								_					
																					-								_					
	735																			.E.			IL	RC		31								
ED																				R.0	.W.	32.86 -6.24 5.0 2.08 -6.24 -7.08	18.3 SOUTHB	33'		33. 17.17 THBOUND THRU	2.08	9.86'		O.W.			75.0'	
REMPLATE	730																				Le PROPOSE	2007 1 20	THR 0.3	33' OUND ~~ U ~~ %		THRU 4%	6	8:1		<u> </u> 				
NOTE BOOK TEMPLATE	725													~	.				-~~	1' AT	5%	0.7:1 1' AT 5%				4%		<u> </u>						
ON NO.																				I														
	720																																	
																		_																
																					_													
																	PR								UTE 31									
																	R	OP. .w.	18'	R.0.	W.	33 6.51 2.08	18.3	_	¢	33		10.46		o.w.			75'	
	730												_					i		3.5	PROPOSED SIDEWALK	1.5%	SOUTHB THR		í	17.22 THBOUND THRU 1 3.5%	B-6.18 C&G			X STING WALL				
	725																	·			✓ <u>−</u>	12.5%		/0		3.5%		<u> </u>	· ~ ⊥	· `				
														/		NOT MA	E: CATCH TCH EXIS	I BASIN R TING GRC	RIM TO DUND												```			
	720																ROP. 7'	MANHOLE	_										_			<u> </u>		
TEMPLATE AREAS AREAS CHECKED	715																			\bigcup														
NOTE BOOK TEI ARE NO. ARE																PRC) p. INV=-	/ 10.2																
NOTE NO.	710																				+								_					
																			_								_							
		50	140	1.	30	12		110	1	00	90		80	7	70	60		50	4	0	30	20	10)	0	10	2	0	30		10	50	60	
	FILE NAME = pw:\\ildot-pw	.bentley.	com:PWIDOT	\Document	:s∖IDOT 0)ffices\l	District	elissa.Au 1\Projects 0.0000 ′/		CADData	\\$t DRA₩	GNED – MP10/4818 KED –		t_IL31.dgr	٢	REVIS REVIS	SED -					DEPAR		ATE O			ΔΤΙΟ	N			IL. F	ROUTE	31 OVE	CROSS SECT R DITCH (0.0
	Default				-			/17/2023			DATE					REVIS										J. 9111				SCALE:		SHEE	Т	OF SHEET



				<u>120 110 100 90 80 70 60 50 40 30 20 10 0 10 20 30</u>	
				IL. ROUTE 31 IL. ROUTE 31 IL. ROUTE 31 IL. ROUTE 31 IL. ROUTE 31 IL. ROUTE 31	INTERSECTION OF IL 31 & FARGO 2 32.43' R.O.W.
				INTERSECTION OF IL SOUTHBOUND 0 17.18 0 10.87 1 31 & FARGO HRU 0 THRU 0 1 <td< td=""><td>INTERSECTION OF IL SOUTHBOUND 0 17.18' 10.87' INTERSECTION OF IL SOUTHBOUND 0 10.87' 10.87' 31 & FARGO H 0 1 05% 3.5% 9 10 10 1</td></td<>	INTERSECTION OF IL SOUTHBOUND 0 17.18' 10.87' INTERSECTION OF IL SOUTHBOUND 0 10.87' 10.87' 31 & FARGO H 0 1 05% 3.5% 9 10 10 1
_				IL. ROUTE 31	
-				SOUTHBOUND THRU SOUTHBOUND THRU SUS PAD I	
			1' AT 5%		
_					
			Т.Е.		
			R.O.W. 32.85'	R.O.W. 32.85' 33.15' R. 5.0' 5.0' 6.25' 18.57' 16.92' 9.45'	IL. ROULE 31 R.O.W. $32.85'$ $33.15'$ R.O.W. $5.0'$ $5.0'$ $5.0'$ $5.0'$ $5.0'$ $5.0'$ $5.0'$ $5.0'$ $5.0'$ $6.25'$ $18.57'$ $16.92'$ $9.45'$
10	0	00 90 80 70	00 90 80 70 60 50 40 30 20		
\P104818\CADData	D ∍\\$tDt)ESIGNED - JRAWW104818-sht-xssht.lL31.dgn CHECKED -	DESIGNED - REVISED - REVIS	DESIGNED - REVISED - DRAWN0104088-sht-xssht.lL31.dgn REVISED - STATE OF ILLINOIS DEPARTMENT OF TRANSPORTATION	DESIGNED - REVISED - STATE OF ILLINOIS



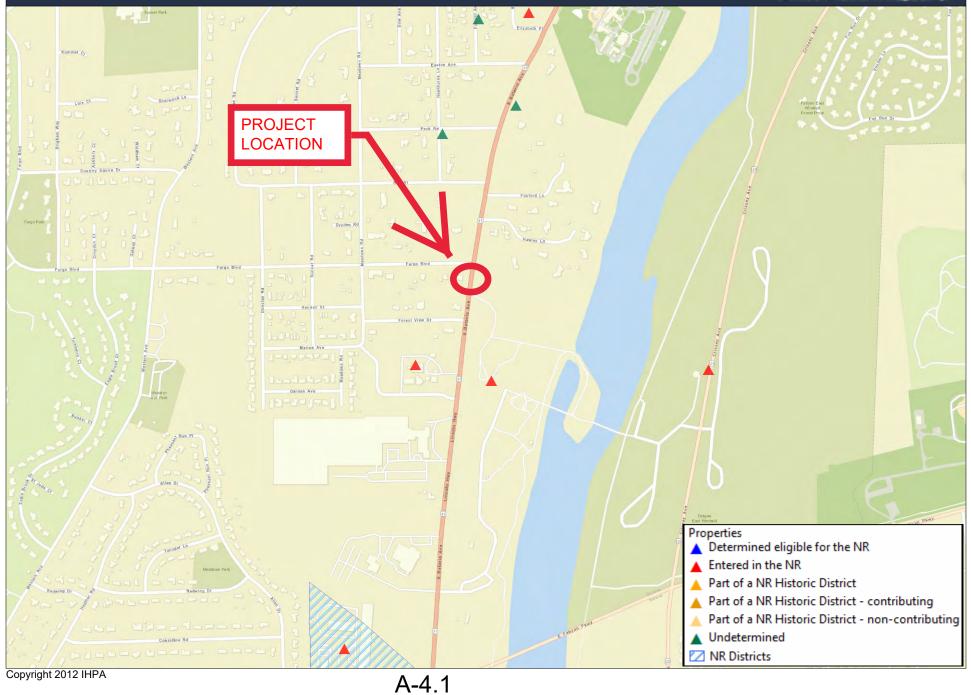
	[1	50	140	130	12	<u>201</u>	10 1	00	90	80	70	60	50	4()	30 .	20	10	0	10	20	3	04	40	50	60	70
	\square																											
		730																										
	CHECKED																											
FINAL SURVEY NOTE BOOK TEMPLATE	AREAS																											
F INAL URVEY E BOOK																												
TON TON	NO																											
																						-8						
		735														R.O.W.	33.62	1.58	IL. R	орте 31		¢G 2.0	F	R.O.W.				
																		17.5			32.38 17.56		0.81	EXISTING WAL	L			
		730															BUS PA			0 NORT⊢ 8 3.0% TH	BOUND IRU 1	X B.						
		150											-+-	+		د لـ ۱	AT 5%					8-1-		L				
5																												
	+																											
																				_								
ORIGINAL SURVEY SURVEYED NOTE BOOK TEMPLATE	CHECKE																		IL. R	OUTE 31								
SURVE PLOTI	AREAS	735														-	TERSECTION		ARGO		32.36	2.07	7'	3.0.₩. ►				
RIGINAL SURVEY TE BOOM																	B1 & FARGO			O NORTH	121 IBOUND IRU	18.	0.91'	ENISTING WALL				
2 g	N	730									-							_		N	1	ING B-6.						
																								±	+			
		1 :	50	140	130	12	20 1	10 1	00	90	80	70	60) 50	4() _	30 .	20	10	0	10	20	3	0 4	40	50	60	7
		FILE NAME =				USER	NAME = Melıs			DESIGNED	-		REVI: REVI:	SED –		\square			STATE O								CROS	S
				#1001 /DOCI		PLOT	SCALE = 20.00	100 ′ / in.		CHECKED	-	conogn	REVI	SED -			C		IENT OF			TION					OVER DIT	CH
	l	Default				PLOT	DATE = 2/17,	2023		DATE	-		REVI	SED -										SCALE:		SHEET	OF	Ś



A-4 PHOTOGRAPHS OF RESOURCE

IL 31 0.05 mile S of Fargo Blvd Created 12/29/20 4:36 PM

Illinois Historic Preservation Agency



	Picture Lo	og	
Project:	IL 31 (Batavia Ave)	County:	Kane
Limits:	0.05 Mile south of Fargo Blvd	DA Target:	12/31/21
Project Number:	P-91-048-18	Target Letting:	01CY25

Location: West Structure.



Location: Steel plate, west side.


A-4.2



Location: East Structure.



Location: At west looking west.



Location: Masonry Wall along IL 31 looking north



Location: Masonry Wall along IL 31 looking north



Location: Masonry Wall looking south



Location: Masonry Wall looking east



Location: Fabyan Villa Museum driveway



Location: Fabyan Villa Museum - home designed by Frank Lloyd Wright

A-5 NEWSPAPER PUBLIC COMMENT DISPLAY AD

IDOT is seeking public comments on impacts that the IL 31 over Ditch (0.05 mi south of Fargo Boulevard) project will have on Fabyan Forest Preserve. This forest preserve is owned and operated by the Forest Preserve District of Kane County.

IDOT requires the acquisition of permanent and temporary easements on the east side of IL 31 in order to accommodate the complete removal and replacement of the existing culvert that carries IL Route 31 over Ditch in the City of Geneva, Kane County. The existing sidewalk along the structure and up to Fargo Boulevard will be replaced with 5-foot sidewalks. The improvements also include bus pads and the addition of an uncontrolled crossing at IL 31 and Fargo Boulevard. This is the first opportunity for the public to comment on the additional public land needed for this project.

Hard copies of the Section 4 (f) de minimis documentation will be provided at the following locations during normal business hours.

DATE: May 26, 2022 TIME: 8:00 AM to 4:00 PM, Monday thru Friday PLACE: Illinois Department of Transportation Bureau of Programming 201 West Center Court Schaumburg, IL 60196 OR Forest Preserve District of Kane County 1996 South Kirk Road, Suite 320 Geneva, IL 60134

The Section 4 (f) De Minimis Documentation is available on the Department's website at: <u>http://www.idot.illinois.gov/transportation-</u> system/environment/index (Click on Section 4(f) tab)

Electronic copies can be provided by emailing a request to **melissa.au@illinois.gov**

Written comments can be submitted at the IDOT office, mailed to the IDOT office, or submitted electronically to **melissa.au@illinois.gov.** Comments must be received by June 24, 2022, to be considered part of the public record.

This documentation will be accessible to handicapped individuals. Anyone needing special assistance should contact Carlos Feliciano at (847)705-4106. Persons planning to visit either site to review the documents and who need a sign language interpreter or other similar accommodations should notify the Department's TDD number (847)705-4710 at least five days prior to their visit.

All correspondence regarding this project should be sent to:

Illinois Department of Transportation Bureau of Programming Attn: Carlos Feliciano 201 West Center Court Schaumburg, IL 60196-1096

IDOT is seeking public comments on impacts that the IL 31 over Ditch (0.05 mi south of Fargo Boulevard) project will have on Fabyan Forest Preserve. This forest preserve is owned and operated by the Forest Preserve District of Kane County.
IDOT requires the acquisition of permanent and temporary easements on the east side of L. 31 in order to accommodate the complete removal and replacement of the existing culvert that carries IL Rotue 31 over Ditch in the City of Geneva, Kane County. The existing sidewalk along the structure and up to Fargo Boulevard will be replaced with 5-hot sidewalks. The improvements also include bus pads and the addition of an uncontrolled crossing at IL 31 and Fargo Boulevard. This is the first opportunity for the public to comment on the additional public land needed for this project.
Hard copies of the Section 4 (f) de minimis documentation will be provided at the following locations during normal business hours.
DATE: May 26, 2022 to June 24, 2022 TIME: 8:00 AM to 4:00 PM, Monday thru Friday PLACE: Illinois Department of Transportation Bureau of Programming 201 West Center Court Schaumburg, IL 60196 08
Forest Preserve District of Kane County 1996 South Kirk Road, Suite 320 Geneva, IL 60134
The Section 4 (f) De Minimis Documentation is available on the Department's website at: http://www.idot.illinois.gov/transportation-system/environment/index (Click on Section 4(f) tab)
Electronic copies can be provided by emailing a request to melissa.au@illinois.gov
Written comments can be submitted at the IDOT office, mailed to the IDOT office, or submitted electronically to melissa.au@illinois.gov . Comments must be received by June 24, 2022, to be considered part of the public record.
This documentation will be accessible to handicapped individuals. Anyone needing special assistance should contact Carlos Feliciano at (847)705-4106. Persons planning to visit either site to review the documents and who need a sign language interpreter or other similar accommodations should notify the Department's TDD number (847)705-4710 at least five days prior to their visit.
All correspondence regarding this project should be sent to: Illinois Department of Transportation Bureau of Programming

Bureau of Programming Attn: Carlos Feliciano 201 West Center Court Schaumburg, IL 60196-1096

Public Comment of Transportation

PUBLIC NOTICES PUBLIC NOTICES

13194997

(Published in Kane County Chronicle, May 26, 2022 June 2, 9, 2022)

PUBLIC NOTICE IN THE CIRCUIT COURT OF THE SIXTEENTH JUDICIAL CIRCUIT KANE COUNTY, ILLINOIS Case No. 2022DC30 YOANA BANUELOS Plaintiff/Petitioner FRANCISCO AGUAS Defendant/Respondent

PUBLICATION NOTICE The requisite affidavit(s) ving been duly filed rein, NOTICE IS HEREBY having herein GIVEN TO ALL DEFENDANTS IN THE ABOVE ENTITLED ACTION, that said action has been commenced in said Court by the plaintiff(s), naming you as defendant(s) therein and praying INVALIDITY OF MARRIAGE

and for other relief; that summons has been issued out of this Court against you as provided by law, and, that this action is still pending and undetermined pending and in said Court.

NOW, THEREFORE, unless you file your answer or otherwise make your ap-pearance in said action in this Court, by filing the same in the office of the Clerk of The Circuit Court on or before July 9, 2022, AN ORDER OF DEFAULT MAY BE EN-TERED AGAINST YOU. IN TESTIMONY WHEREOF. I have hereunto set my hand and affixed the Seal of said Court on 6/3/2022. /s/Theresa E. Barreiro

Clerk of Circuit Court (SEAL) Nicole Joseph Attorney for: Petitioner Atty Registration No.:

6329885 31W001 E. North Avenue. Ste 200 West Chicago, IL 60185 Phone: (630) 690-2130

(Published in the Kane County Chronicle on June 9, 16, 23, 2022) 1990576

PUBLIC NOTICE IN THE CIRCUIT COURT FOR THE 16TH JUDICIAL CIRCUIT KANE COUNTY -GENEVA, ILLINOIS RESIDENTIAL US Bank Trust National US Bains ... Association, Not in -training Capacity -- Trustr Not In But

Solely As Owner Trustee For VRMTG Asset Trust PLAINTIFF

Bob W. Burton; Catherine Burton: Bob W Burton and Catherine Burton, Trustees the Burton Living Trust dated January 6. 2005: U.S. Bank Trust National Association, as Trustee, for ABS Loan Trust V. United States of America; State of Illinois Department of Revenue; Unknown Owners and Nonrecord Claimants DEFENDANTS

2022-FC-000137 NOTICE BY PUBLICATION NOTICE IS GIVEN TO YOU: and

Unknown Owners Nonrecord Claimants That this case has been

commenced in this Court against you and other defendants, praying for the foreclosure of a certain Mortgage conveying the premises described as follows, to-wit: COMMONLY KNOWN AS

35W904 Valley View Rd

West Dundee, IL 60118 and which said Mortgage was made by: Burton and Bob W

Catherine Burton, Trustees of the Burton Living Trust dated January 6, 2005 the Mortgagor(s), Bank of America NA as Mortgagee, and recorded in the Office of the Recorder of Deeds of Kane County Illinois, as Document No. 2013K024311; and for other relief; that summons was duly issued out of said Court against you as provided by law and that the

said suit is now pending. NOW, THEREFORE, UNLESS YOU file your answer or otherwise file your appearance in this case in the Office of the Clerk of this Court.

, Theresa F Barreiro 540 S. Randall Road St Charles II 60174 on or before June 27, 2022, ENTERED AGAINST YOU AT ANY TIME AFTER THAT AND A JUDGMENT MAY BE ENTERED IN ACCORDANCE WITH THE PRAYER OF SAID

CODILIS & ASSOCIATES, PC Attorneys for Plaintiff 15W030 North Frontage Road, Suite 100 Burr Ridge, IL 60527 (630) 794-5300 DuPage # 15170 Winnebago # 531 Our File No. 14-22-01759 NOTE: This law firm is a debt collector 13195054

Herald May 26, 2022 June 2. 9, 2022) **PUBLIC NOTICE**

IN THE CIRCUIT COURT FOR THE 16TH JUDICIAL CIRCUIT

RESIDENTIAL Neighborhood Services, Inc. **PI AINTIFF**

Martin Flores Michelle Silva Trejo; City of Elgin; Unknown Owners and Nonrecord Claimants DEFENDANTS

NOTICE BY PUBLICATION NOTICE IS GIVEN TO YOU: Martin Flores Ferrevra Michelle Silva Trejo

That this case has commenced in this Court ncea . you ana ints. praying nf a c other against defendants, the foreclosure of a certain Mortgage conveying

follows to-wit COMMONLY KNOWN AS: Elgin, IL 60120

Michelle Silva Treio the Mortgagor(s),

Kane County, Illinois, Document No. as Docume 2010K048216 modified with 2017K003467; and for other relief; that

summons was duly issued

PUBLIC NOTICES

the Office of the Clerk of this

, Theresa E. Barreiro

540 S. Randall Road St. Charles, IL 60174

on or before July 11, 2022, A DEFAULT MAY BE

ENTERED AGAINST YOU AT ANY TIME AFTER THAT DAY

AND A IUDGMENT MAY BE

ENTERED IN ACCORDANCE

WITH THE PRAYER OF SAID

COMPLAINT. CODILIS & ASSOCIATES,

15W030 North Frontage Road, Suite 100 Burr Ridge, IL 60527

Winnebago # 531 Our File No. 14-22-01087

NOTE: This law firm is a debt

(Published in Kane County

Chronicle June 9, 16, 23,

PUBLIC NOTICE

IN THE CIRCUIT COURT

FOR THE 16TH

JUDICIAL CIRCUIT

KANE COUNTY

GENEVA, ILLINOIS

RESIDENTIAL

Mellon F/K/A The Bank of New York as successor trustee to JPMorgan Chase

Bank, N.A., as Trustee First Franklin Mortgage Loan

Trust 2005-FF1, Mortagae-

Backed Pass-Through Certificates, Series 2005-FF1

Colleen M. Zeller: Vernon

Zeller; Unknown Owners and

2022-FC-000188

NOTICE BY PUBLICATION

That this case has been commenced in this Court

against you and other

defendants, praying for the

foreclosure of a certain Mort-

agae conveying the premises

Scribed as follows, to-wit: COMMONLY KNOWN AS:

53 North Grove Street Carpentersville, IL 60110

and which said Mortgage

City Bank of Indiana, as Mortgagee, and recorded in

the Office of the Recorder

of Deeds of Kane County

Illinois, as Document No.

2004K127510 and for

other relief; that summons

said Court against you as provided by law and that the

NOW, THEREFORM, NUFSS YOU file your

answer or otherwise file your

appearance in this case in

said suit is now pending.

duly issued out of

was made by

Colleen M. Zeller

. Owners

and

Court

NOTICE IS GIVEN TO YOU:

Nonrecord Claimants

DEFENDANTS

Colleen M. Zeller

Unknown Owners Nonrecord Claimants

Vernon Zeller

Bank of New York

Attorneys for Plaintiff

(630) 794-5300

DuPage # 15170

collector.

2022)

The

PI AINTIFE

13195959

out of said Court against you as provided by law and that the said suit is now pending THEREFORE, YOU file your UNLESS answer or otherwise file your appearance in this case in

Court

PC

DEFAULT MAY BE

COMPLAINT.

(Published in Elburn

KANE COUNTY -

GENEVA, ILLINOIS Lending

Ferreyra;

2022-FC-000165

Unknown Owners and Nonrecord Claimants been

for premises described as

409 Alaona Avenue

and which said Mortgage was made by Martin Flores Ferreyra

to Neighborhood Lending Services Inc, as Mortgagee, and recorded in the Office of the Recorder of Deeds of

the Office of the Clerk of this Court ,, Theresa E. Barreiro

was

UNLESS

PUBLIC NOTICES

540 S. Randall Road St. Charles, IL 60174 on or before June 27, 2022, A DEFAULT MAY BE RF ENTERED AGAINST YOU AT ANY TIME AFTER THAT DAY AND A JUDGMENT MAY BE ENTERED IN ACCORDANCE WITH THE PRAYER OF SAID COMPLAINT.

CODILIS & ASSOCIATES, PC Attorneys for Plaintiff 15W030 North Frontage Road, Suite 100 Burr Ridge, IL 60527 (630) 794-5300 DuPage # 15170 Winnebago # 531 Our File No 14-22-02852 NOTE: This law firm is a debt collector 13194987

(Published in Elburn Herald May 26, 2022 June 2, 9, 2022)

PUBLIC NOTICE IN THE CIRCUIT COURT OF THE SIXTEENTH JUDICIAL CIRCUIT COUNTY OF KANE STATE OF ILLINOIS ם ו0 SECOND NATIONAL BANK

Plaintiff(s),

ASHLEY WENDLING AS PLENARY GUARDIAN FOR THE PERSON AND ESTATE OF JAMES L. WENDLING IINKNOWN OWNERS AND NON-RECORD CLAIMANTS, Defendant(s).

22 FC 192 PUBLICATION NOTICE

The requisite Affidavit for Publication having been filed, notice is hereby given to you: ASHLEY WENDLING AS PLENARY GUARDIAN FOR THE PERSON AND ESTATE OF JAMES L. WENDLING, NONRECORD CLAIMANTS and UNKNOWN OWNERS. Defendants in the above entitled suit, that said suit has been commenced in the Circuit Court of Kane County Chancery Division, by the said Plaintiff, against you and other Defendants, praying for foreclosure of a certain Real Estate Mortgage conveying the premises described as follows, to with LOT 1 IN ARBOR COURTS KANE COUNTY, IN THE CITY OF AURORA, STATE OF ILLINOIS; EXCEPTING THEREFROM THE FOLLOW-ING: THAT PART OF LOT 1, ARBOR COURTS, CITY OF AURORA, KANE COUNTY, ILLINOIS, DESCRIBED AS FOLLOWS-COMMENCING THE NORTHEAST COR NER OF SAID LOT: THENCE SOUTH 88 DEGREES 43 MINUTES 55 SECONDS WEST ALONG A NORTHERLY the Mortgagor(s), to First Franklin Financial Corp., subsidiary of National LINE OF SAID LOT ON AN ASSUMED BEARING 157.22 FEET FOR A POINT OF BEGINNING; THENCE CONTINUING SOUTH 88 DEGREES 43 MINUTES 55 SECONDS WEST ALONG SAID NORTHERLY LINE 8 90 FEET TO A POINT OF A CUR VATURE THEREIN; THENCI THENCE WESTERLY SOUTHWESTER LY AND SOUTHERLY 48.34 FEET ALONG A NORTHERLY, NORTHWESTERI Y AND WESTERLY LINE OF SAID LOT BEING A CURVE TO THE LEFT HAVING A RADIUS OF 31.00 FEET; THE CHORD OF SAID CURVE BEARS SOUTH DEGREES 03 MINUTES

PUBLIC NOTICES 46 SECONDS WEST, 43.59

FEET TO A POINT OF TAN-GENCY IN THE WESTERLY LINE OF SAID LOT: THENCE SOUTH OO DEGREES 36 MINUTES 23 SECONDS EAST ALONG SAID WESTER-KD # 22-00804 LY LINE 8.90 FEET; THENCE NORTHERLY NORTHEAST-13196183 FRLY AND FASTERLY 62.37 FEET ALONG A CURVE TO THE RIGHT HAVING A RADIUS OF 40.00 FEET, THE CHORD OF SAID CURVE **BEARS NORTH 44 DEGREES** 03 MINUTES 46 SECONDS EAST 56.24 FEET TO THE POINT OF BEGINNING Tax Number: 15-14-201-079 commonly known as 1183 - 1185 N OHIO ST

AURORA IL 60505 and which said Real Estate Mortgage was made by JAMES L. WENDLING, and recorded in the Office of the Kane County Recorder as Document Numbe 2018K001902; that Summons was duly issued out of the said Court against you as provided by law, and that the said suit is now pending. Now, therefore, unless you, the said named Defendant, file your answer to the Complaint in the said suit or otherwise make your

appearance therein, in the ce of the Circuit Court of Kane County, located at 100 SOUTH 3RD STREET. GENEVA, IL 60134, on or before July 11, 2022, default may be entered against you at any time after that day and a judgment entered in accordance with the prayer of said Complaint. LAW OFFICES OF RA T. NEVEL, LLC Attorney for Plaintiff Ira T Nevel ARDC #6185808 Timothy R. Yueill -ARDC #6192172 Grea Elsnic -ARDC #6242847

Aaron Nevel -ARDC #6322724 Daniel Diamond PUBLIC NOTICES

Fransportation

ď

ent

partm

De

llinois

3

Unknown

PUBLIC NOTICES

ARDC #6323815 175 North Franklin St Suite 201 Chicago Illinois 60606 (312) 357-1125 Pleadinas@nevellaw.com

(Published in Kane County Chronicle June 9, 16, 23, 2022)

PUBLIC NOTICE IN THE CIRCUIT COURT FOR THE 16TH JUDICIAL CIRCUIT **KANE COUNTY -**GENEVA, ILLINOIS RESIDENTIAL

Mortgage Assets Management, LLC PLAINTIFF Vs Debra Simpson; Unknown Heirs and Legatees of Phyllis A. Mitchell; United States of America - Secretary of

Housing and Urban Development; Theresa Assell; Robin Stemmet; Pamela Williams; Connie Mitchell; Unknown Owners Nonrecord Claimants and DEFENDANTS

2022-FC-000221 NOTICE BY PUBLICATION NOTICE IS GIVEN TO YOU:

Unknown Heirs and Legatees of Phyllis A. Mitchell and Owners Nonrecord Claimants That this case has been commenced in this Court against you and other

defendants, praying for the foreclosure of a certain Mortgage conveying the premises described as follows, to-wit: COMMONLY KNOWN AS 761 George Avenue Aurora, IL 60505 and which said Mortgage was made by: Phyllis A. Mitchell mas L. Mitchell Mortagaor(s), the to

Liberty Reverse Mortgage, Inc., as Mortgagee, and recorded in the Office of the W2; . Plaintiff Recorder of Deeds of Kane

the said suit is now pending. NOW, THEREFORE, UNLESS YOU file your

Court, Theresa E. Barreiro DEFAULT MAY

COMPLAINT. P.C. Attorneys for Plaintiff Road, Suite 100 Burr Ridge, IL 60527 (630) 794-5300 DuPage # 15170 Winnebago # 531 Our File No. 14-22-02278 collector

(Published in Kane County Chronicle May 26, 2022 June 2, 9, 2022)

PUBLIC NOTICE "THIS IS AN ATTEMPT TO COLLECT A DEBT AND ANY INFORMATION OBTAINED WILL BE USED FOR THAT PURPOSE" IN THE CIRCUIT COURT OF THE 16TH

JUDICIAL CIRCUIT KANE COUNTY, ILLINOIS with Deutsche Bank National Trust Company, as Trustee for Argent Securities Inc., Argent Asset-Backed Pass-Through Certificates, Series 2005-

IDOT is seeking public comments on impacts that the IL 31 over Ditch (0.05 mi south of Fargo Boulevard) project will have on Fabyan Forest Preserve. This forest preserve is owned and operated by the Forest Preserve District of Kane County.

IDOT requires the acquisition of permanent and temporary easements on the east side of IL 31 in order to accommodate the complete removal and replacement of the existing culvert that carries IL Route 31 over Ditch in the City of Geneva, Kane County. The existing sidewalk along the structure and up to Fargo Boulevard will be replaced with 5-foot sidewalks. The improvements also include bus pads and the addition of an uncontrolled crossing at IL 31 and Fargo Boulevard. This is the first opportunity for the public to comment on the additional public land needed for this project. Hard copies of the Section 4 (f) de minimis documentation will be provided at the following locations during normal business hours. DATE: May 26, 2022 to June 24, 2022 TIME: 8:00 AM to 4:00 PM. Monday thru Friday PLACE: Illinois Dept. of Transportation Bureau of Programming OR Forest Preserve District of Kane County 1996 South Kirk Road, Suite 320 201 West Center Court Schaumburg, IL 60196 Geneva. IL 60134

Comment The Section 4 (f) De Minimis Documentation is available on the Department's website at: http:// www.idot.illinois.gov/transportation-system/environment/index (Click on Section 4(f) tab) Electronic copies can be provided by emailing a request to melissa.au@illinois.gov Written comments can be submitted at the IDOT office, mailed to the IDOT office, or

submitted electronically to melissa.au@illinois.gov. Comments must be received by Public June 24, 2022, to be considered part of the public record. This documentation will be accessible to handicapped individuals. Anyone needing special

assistance should contact Carlos Feliciano at (847)705-4106. Persons planning to visit eithe site to review the documents and who need a sign language interpreter or other similar accommodations should notify the Department's TDD number (847)705-4710 at least five days prior to their visit. All correspondence regarding this project should be sent to:

Illinois Department of Transportation Bureau of Programming

Attn: Carlos Feliciano 201 West Center Court Schaumburg, IL 60196-1096

PUBLIC NOTICES PUBLIC NOTICES

County, Illinois, as Document No. 2007K076392; and for other relief; that summons was duly issued out of said Court against you as provided by law and that answer or otherwise file your appearance in this case in the Office of the Clerk of this

540 S Randall Road St. Charles, IL 60174 on or before June 27, 2022. RF ENTERED AGAINST YOU AT ANY TIME AFTER THAT DAY AND A JUDGMENT MAY BE ENTERED IN ACCORDANCE WITH THE PRAYER OF SAID CODILIS & ASSOCIATES. 15W030 North Frontage NOTE: This law firm is a debt 13105313

said Mortgage was given by Jose Avila a/k/a Jose Juan Avila Calderon Hernandez and

Erasmo Martinez, Mortgagor (s), to Argent Mortaga Company, LLC, Mortgagee and recorded in the Office as

for documents in civil cases limited exemptions To e-file, you must first create an account with an e-filing service provider. Visit https://efile.illinoiscourts.gov/ service-providers.htm to learn more and to select

of the Recorder of Deeds of Kane County, Illinois Document 2005K100940. E-Filing is now mandatory a service provider. If you PUBLIC NOTICES PUBLIC NOTICES

37

PUBLIC NOTICES

Jose Avila a/k/a Jose Juan

Martinez: U.S. Bank National

Association as s/i/i to First Bank National Association

Bank National Association;

Unknown Owners and

22 FC 82

NOTICE BY PUBLICATION

The requisite affidavit for publication having been

filed notice is hereby given

to you: -Remedios Calderon

Unknown Owners and

that Plaintiff has commenced this case in the Circuit Court

of Kane County against you and other defendants,

for foreclosure of a certain

the

THE NORTH 64 FEFT OF

THE EAST 80 FEET OF LOT

& SHEDDS ADDITION TO AURORA, IN THE CITY OF

AURORA, KANE COUNTY

Aurora, IL 60505 PIN: 15-23-156-036

and

C/K/A: 324 Beach Street,

IN BLOCK 6 OF BEACH

described as follows

lien recorded

premises

Remedios

No

2022

Non Record Claimants

idge Divya Sarang

s/i/i to

Non Record Claimants;

Remedios Calderon

Erasmo

Boulevard

Avila;

as

Hernandez;

Defendants.

Hernandez

Mortgage

against

ILLINOIS.

A-5.3

A-6 FOREST PRESERVE DISTRICT OF KANE COUNTY CORRESPONDENCE



Illinois Department of Transportation

Office of Highways Project Implementation / Region 1 / District 1 201 West Center Court / Schaumburg, Illinois 60196-1096

Project and Environmental Studies Illinois Route 31 Over Ditch 0.05 M S of Fargo Blvd Kane County

October 23, 2018

Mr. John Goreth Director of Operations Forest Preserve District of Kane County 1996 S. Kirk Road, Suite 320 Geneva, IL 60134

Dear Mr. Goreth:

The Illinois Department of Transportation (Department) has recently initiated preliminary engineering and environmental studies (Phase I) on Illinois Route 31 over the Ditch South of Fargo Boulevard in the City of Geneva in Kane County. A location map is enclosed for your reference. This improvement is included in the Department's Fiscal Year 2019-2024 Proposed Highway Improvement Program. Our current engineering efforts are targeted to enable a contract letting in the latter years of our current multi-year program contingent upon plan readiness, land acquisition, and funding availability through our future annual legislative appropriations. The proposed project is anticipated to consist of culvert repair.

The subject improvement is in the vicinity of the Fabyan Villa of the Fabyan Forest Preserve. At this early stage in project development, the Department requests that you provide some background information concerning these holdings. The following information would be of particular interest to the Department:

- 1. Is this property publicly owned?
- Is it publicly used as a park, recreational area, wildlife and/or waterfowl refuge?
- 3. Is it on, or eligible for, the National Register of Historic Places (NRHP)?
- 4. Size in acres, as well as a right-of-way plat and/or site plan
- 5. Common name and type of facility (recreation, historic, etc.)
- 6. Available recreational activities (fishing, swimming, bike trails, etc.)
- 7. Facilities, existing and planned (description and location)
- 8. Usage (approximate number of users for each activity)
- 9. Relationship to other similarly used lands in the vicinity
- 10. Access (pedestrian, bicycle, equestrian, and vehicular)
- Ownership and applicable clauses affecting title, such as covenants, restrictions or conditions including forfeiture or federal encumbrances (i.e., LAWCON funds)
- 12. Unusual characteristics of the property (flooding, vegetation, terrain conditions, or any other future plans)
- 13. A map identifying the extent of your holdings in the area of the proposed improvement

A-6.1

Mr. John Goreth October 23, 2018 Page two

If you have any questions or need additional information, please contact Shadab Ansari, Project Manager, at (847) 705-4676.

Very truly yours,

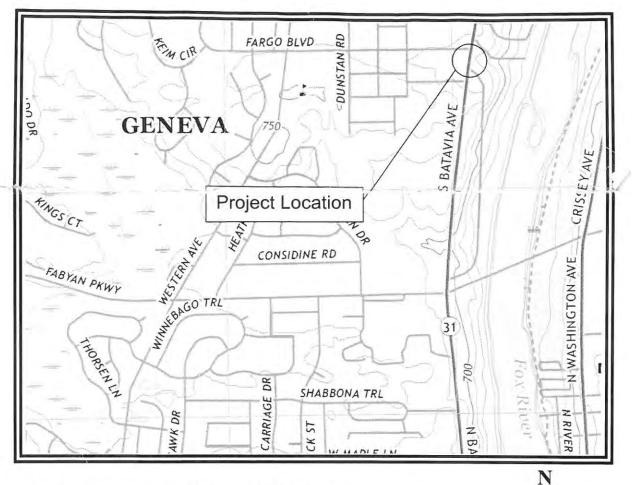
Anthony J. Quigley, P.E. Region One Engineer

By: 1

Steven E. Schilke, P.E. Project and Environmental Studies Section Chief

Enclosures

LOCATION MAP



Route:	IL Route 31 (S Batavia Ave)
	FAU 3887
Limits:	0.05 mi south of Fargo Blvd
Municipality:	City of Geneva
County:	Kane



P-91-048-18

Scope: Culvert Repair

IDOT Project and Environmental Studies Illinois Route 31 Over Ditch 0.05 miles south of Fargo Blvd. Fabyan Villa

- 1. Is this property publicly owned?
 - a. Publicly owned by the Forest Preserve District of Kane County
- 2. Is it publicly used as a park, recreational area, wild life and/or waterfowl refuge?
 - a. Fabyan Villa Museum is open to the public from May 15 October 15, and used as a recreational and cultural center. It was designed by Frank Lloyd Wright, thus giving it historical significance.
- 3. Is it on, or eligible for, the National Register of Historic Places (NRHP)?
 - a. Yes, listed on 2/9/84. Reference #84001128.
- 4. Size in acres, as well as a right-of-way plat and/or site plan.
 - a. Fabyan Forest Preserve is approximately 208 acres. Fabyan Villa Museum is approximately 6,500 square feet.
- 5. Common name and type of facility (recreation, historic, etc.)
 - a. Fabyan Villa Museum
 - b. Museum and Tours
- 6. Available recreational activities
 - a. See 2a.
- 7. Facilities, existing and planned
 - a. Causeway connecting the west side of the preserve to the middle ground planned for removal in 2019-2020. Exact location shown on exhibit 'Fabyan Villa Exhibit'.
- 8. Usage (approx. numbers of users per year?)
 - a. Not available.
- 9. Relationship to other similarly used lands in vicinity
 - a. George Fabyan, original owner of the lands, also built a Japanese Garden to the southeast and imported a Dutch windmill that currently resides on the east side of the Fox River.
- 10. Access (pedestrian, bicycle, equestrian, vehicular)
 - a. Vehicular access is available from Route 31. Pedestrian access is available from walking trails to the south and northeast of building.
- 11. Ownership and applicable clauses affecting title, such as covenants, restrictions or conditions including forfeiture or federal encumbrances.
 - a. The Fabyan Villa's HVAC system was updated in 2012, in part by grant money supplied by the Illinois Clean Energy Community Foundation.
- 12. Unusual characteristics of the property (flooding, vegetation, terrain, future plans)
 - a. The failing culvert in question is negatively affecting the structure of one of the limestone walls surrounding the Fabyan Villa.
- 13. A map identifying the extent of your holding in the area of the proposed improvement
 - a. Refer to exhibit 'Fabyan Villa Exhibit'.

Shadab Ansari, Project Manager 847-705-4676 IDOT Shadab.ansari@illinois.gov



Illinois Department of Transportation

Office of Communications / Bureau of Program, Project & Safety Outreach 2300 South Dirksen Parkway / Springfield, Illinois / 62764

Project and Environmental Studies IL 31 Over Ditch (0.05 miles south of Fargo Boulevard) Kane County

April 13, 2022

CERTIFIED MAIL

Mr. John Goreth Director of Operations Forest Preserve District of Kane County 1996 S. Kirk Road, Suite 320 Geneva, IL 60134

Dear Mr. Goreth:

The Illinois Department of Transportation (Department) is nearing completion of preliminary engineering and environmental studies (Phase I) for the proposed improvement of IL 31 over an unnamed ditch approximately 0.05 miles south of Fargo Boulevard in the City of Geneva, Kane County. A location map is enclosed for your reference (See Attachment A-1). This improvement is included in the Department's FY 2022-2027 Proposed Highway Improvement Program. Current engineering efforts are targeted to enable a contract letting in the middle years of the multi-year program contingent upon plan readiness, land acquisition, and funding availability through future annual legislative appropriations. The proposed scope of work for this improvement consists of culvert replacement.

As discussed in meetings with the City of Geneva and the Forest Preserve District of Kane County (FPDKC) on May 28, 2019 and May 30, 2019, the culvert replacement will impact FPDKC property. The proposed project will impact Fabyan Forest Preserve, located on the east side of IL 31 between Fargo Boulevard and Forest View Drive. The Department will be acquiring approximately 0.07 acres of right-of-way in permanent easements and 0.128 acres of temporary easements for the construction of the proposed culvert, for future maintenance of the proposed culvert, to provide access for construction equipment, to grade along the new culvert, and for the construction of the rip rap apron. See Attachment A-2 for the plan view. As this project is being processed to utilize federal funds, the FPDKC property is eligible for protection under federal regulations 23 U.S.C. 138 and 49 U.S.C. 303, which were originally enacted as Section 4(f) of the Department of Transportation Act of 1966 and are still commonly referred to as "Section 4(f)." Section 4(f), now implemented under 23 CFR 774, is the federal act that protects publicly owned parks, recreational areas, and wildlife and waterfowl refuges.

Mr. John Goreth April 13, 2022 Page 2

The Department anticipates a *de minimis* impact finding for the FPDKC property, based on the determination that the project will not adversely affect the features, attributes, or activities qualifying the property for protection under Section 4(f). The Federal Highway Administration has evaluated the impacts and has determined that the impacts qualify for a *de minimis* processing. The purpose of this letter is to provide documentation that supports a *de minimis* finding. After your review and concurrence with the documentation, the Department will place a newspaper ad to allow the public to review and comment on the effects of the project on the Section 4(f) property. The notice will allow the public to review the documentation at our offices or review the copy of the documentation being transmitted to you at this time or a revised version, as needed, in the FPDKC office. The *de minimis* documentation will also be made available on the Department's website during the comment period. A copy of the Section 4(f) *de minimis* documentation can be found on the Department's website at:

http://www.idot.illinois.gov/Assets/uploads/files/Transportation-System/Pamphlets-&-Brochures/Environment/P-104818%20IL%20Rte%2031%20at%20S%20Fargo%20Blvd%20Culvert%20R eplacement%20RoadSection4f.pdf

Based on the May 30, 2019 meeting, in order to expedite the implementation of the proposed improvements which would benefit the FPDKC, the Department requests the FPDKC to consider the donation of the necessary land acquisition. After the comment period has ended, the Department will notify the FPDKC of any comments received and submit the final Section 4(f) *de minimis* documentation for your concurrence.

Please review the enclosed Section 4(f) *de minimis* documentation for a more detailed description of Section 4(f) properties that will be affected. The Department requests a response within 60 days of receipt of this letter in order to maintain its project schedule.

Mr. John Goreth April 13, 2022 Page 3

If you have any questions or need additional information, please contact Melissa Au, Project Manager, at (847) 705-4717 or via email <u>melissa.au@illinois.gov.</u>

Very truly yours,

Jose Rios, P.E. Region One Engineer

Ath

By: Steven E. Schilke, P.E. Project and Environmental Studies Section Chief

Enclosure

cc: Elton C. Orozco, City of Geneva Richard Babica, City of Geneva

A-6.7



Illinois Department of Transportation

Office of Highways Project Implementation / Region 1 / District 1 201 West Center Court / Schaumburg, Illinois 60196-1096

October 25, 2022

Ms. Jennifer-Rooks Lopez Chief of Planning and Land Management Forest Preserve District of Kane County 1996 S. Kirk Road, Suite 320 Geneva, IL 60134

Dear Ms. Lopez:

The Illinois Department of Transportation (Department) is in the process of finalizing preliminary engineering and environmental studies (Phase I) for the improvement of IL 31 over an unnamed ditch, south of Fargo Boulevard, in the City of Geneva, Kane County. This improvement is included in the Department's FY 2023-2028 Proposed Highway Improvement Program. Current engineering efforts are targeted to enable a contract letting in the middle years of the multi-year program contingent upon plan readiness, land acquisition, and funding availability through future annual legislative appropriations. This will serve as a Letter of Intent between the Forest Preserve District of Kane County (FPDKC) and the Department confirming your concurrence with the proposed improvement plan and the maintenance responsibilities for the subject project.

The general scope of work for this improvement consists of culvert replacement. The proposed improvements also include bus pads, sidewalk improvements, ADA curb ramps, and the addition of a midblock crossing at IL 31 and Fargo Boulevard. The proposed roadway geometry is enclosed for your information.

Based on previous coordination with the FPDKC, specific items identified by the Department requiring future maintenance by the FPDKC include the eastern culvert connection and the masonry wall.

Culvert, Headwall, and Masonry Wall Maintenance

The FPDKC has an existing culvert that extends from a junction chamber on the east side of IL 31 under the parkway to inside the Fabyan Villa Forest Preserve. As part of the replacement of the Department's culvert under IL 31, the FPDKC has requested the Department replace their culvert to improve drainage and reduce erosion on their property. The Department has agreed to replace the FPDKC's culvert to meet the drainage needs, minimize erosion, and to address the condition of the failing masonry wall on top of the culvert, at the Department's cost. In exchange, the easements needed for the project are to be donated to the Department. The FPDKC will continue to assume long-term responsibility for the administration, control, reconstruction, and maintenance of the eastern culvert and masonry wall. The existing and proposed culvert lies beneath an existing limestone wall and avoidance of the resource is not feasible.

A-6.8

Ms. Jennifer-Rooks Lopez October 25, 2022 Page 2

To facilitate the improvements, the Department will remove and replace approximately 20 feet of the limestone wall in accordance with its historic features to the extent possible. The rebuilt section of the stone wall will reuse the existing limestone blocks to match the existing wall. Any necessary replacement blocks must be reviewed and approved by the State Historic Preservation Officer. Should the FPDKC have any information available that can assist the Department to ensure the replaced wall maintains the current features, receipt of this information would be greatly appreciated.

Land Acquisition

The proposed improvements will require the acquisition of 0.2321 acres of permanent easement and 0.0446 acres of temporary easement on the east side of IL 31 from the Fabyan Villa Forest Preserve, which is an FPDKC property (See attached exhibits). This will result in the removal of approximately 5 trees on FPDKC property within the proposed permanent and temporary easements. The easements are required for proposed drainage work, grading work, removal and replacement of the existing culvert, construction access, and future maintenance access to the culvert.

Per our coordination meetings on May 30, 2019, and September 19, 2022, and letter dated April 13, 2022, in order to facilitate and expedite the implementation of the proposed improvements which would benefit the Fabyan Villa Forest Preserve, the Department requests the FPDKC donate the necessary easements.

Summary of Estimated Costs

Based on the available information and coordination during the Phase I process, there is no cost to the FPDKC for the proposed culvert replacement and masonry wall removal and replacement. At the end of this Letter of Intent, there is an area where you can state your concurrence to the participation items outlined above. This Letter of Intent will be used as a basis during Phase II, contract plan preparation, to develop a project agreement between the Forest Preserve District of Kane County and the Department. Please return an original signed copy of this letter within 90 days so that the Department may maintain its project schedule.

If you have any questions or need additional information, please contact me or Carlos Feliciano, Consultant Studies Unit Head, at (847) 705-4106 or via email <u>carlos.feliciano@illinois.gov</u>.

Very truky yours P.E. Jose Region One Engineer Attachments

Project and Environmental Studies	
IL 31 over ditch (0.05 miles s/o Fargo Blvd.)
Kane County	

Concur with project scope: ___Yes ___No

Concur with eastern culvert connection and masonry wall scope and long-term maintenance:

__Yes __No

Concur with the donations of the easements needed for the replacement of the FPDKC's culvert and masonry wall: ____Yes

___ No

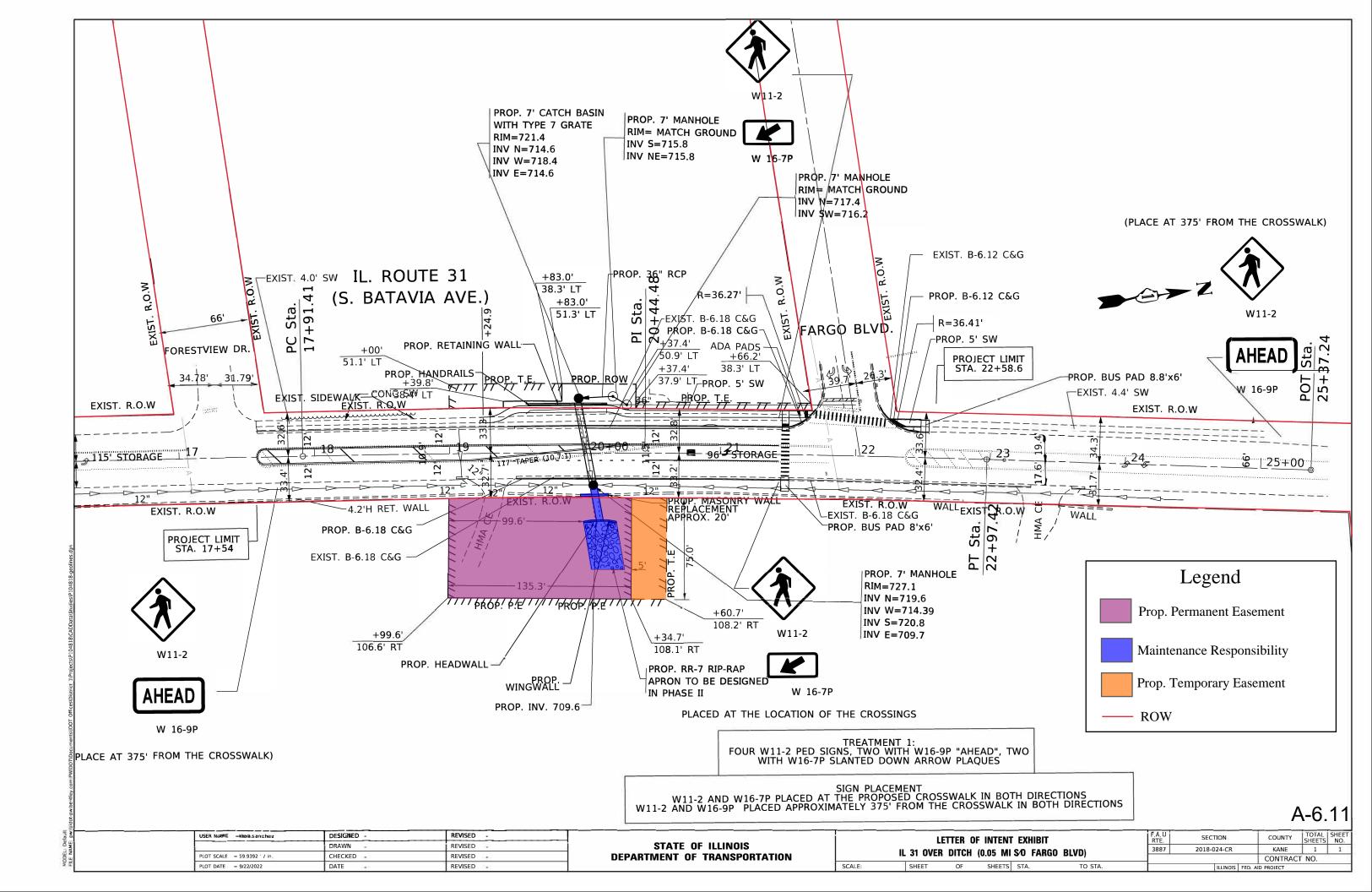
Name:	

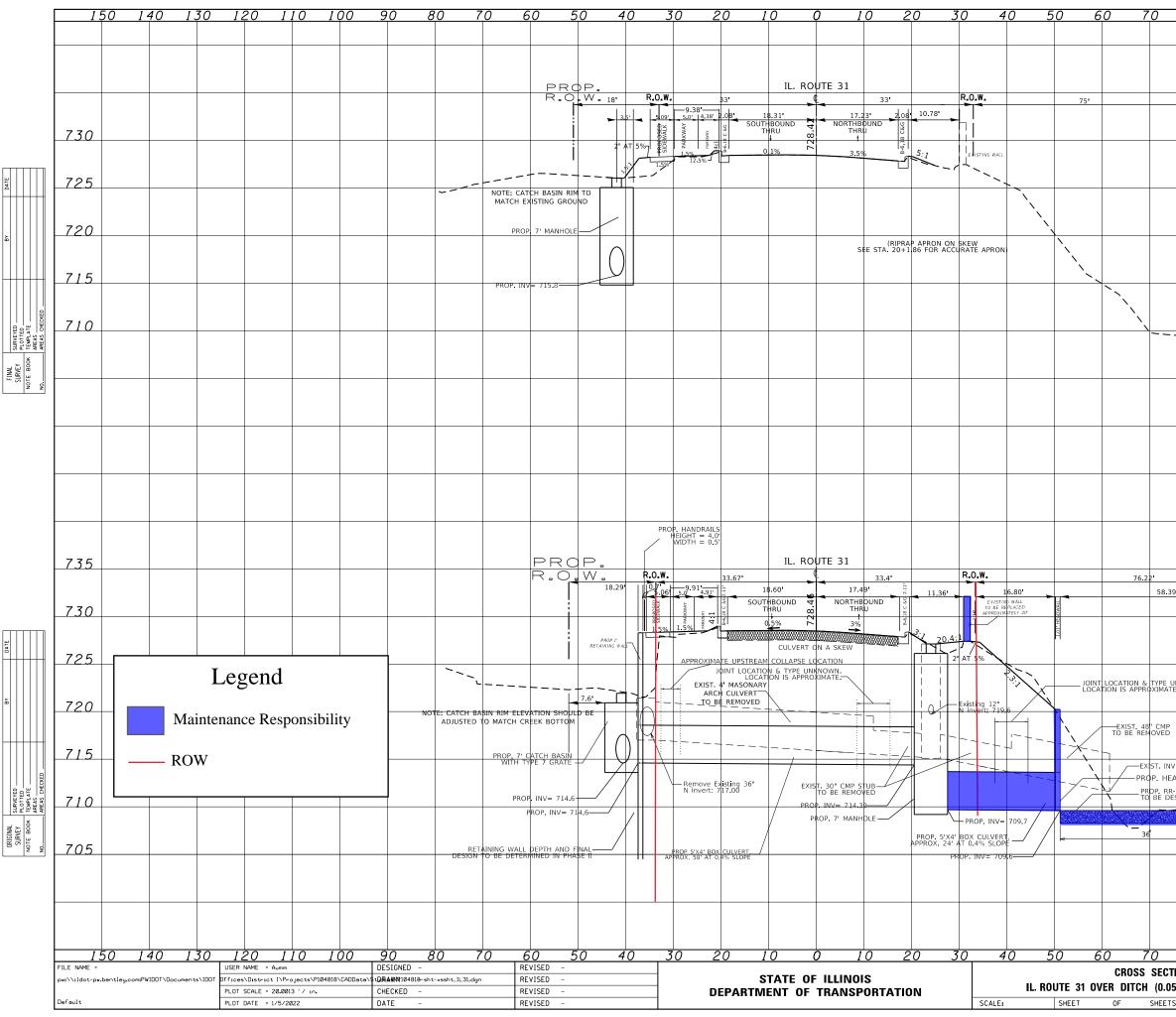
Signature:

Title:

Date: _____

Comments:





8	0 9	90	100	1.	10	12	20 1.	30 1	40 1	50
P.	E.									
_/>										
	•									
										730
										130
	•									
										305
										725
										720
										715
										710
		+	-							710
				``\				20	20 0	n
								20-	+ 20.0	v
	P	E.								
	•									735
-		-								
9'	┝╲──►	+1								
		4								730
		1								
										725
JNKNOV E.	VN.									
-•										700
										720
										_
	6									715
/= 711 ADWAI										
SIGNE	AP APRON D IN PHASE I	¦ <u>+</u>								710
		2.7	_	· ~ .						
		T.		`~	-					
	>							20	+ 01.8	6 705
								-20	1 01.0	
									Λ	6 10
									A-	6.12
8	0	90	100	1	10	12	20 1	30 1	40 1	50
IONS				-	F.A.U. RTE		SECTION		COUNTY	TOTAL SHEET SHEETS NO.
	S⁄O FARG	O BLVD	.)		3887				KANE	7 4
	. 20+01.86		-, [A.20+20	0.00				OIS FED. AID I	CONTRACT	NO.
			24				perior.			

FABYAN FOREST PRESERVE

IDOT Fabyan Villa Exhibit





Document Path: M:\Planning and Development\Acad Projects\Fabyan\Fabyan Villa Exhibit.mxd

A-6.13

IL 31 over Ditch 0.05 mi s/o Fargo Boulevard City of Geneva Kane County, IL

A-7 IDOT, FPDKC & CITY OF GENEVA COORDINATION MEETINGS

MINUTES OF MEETING

Subject:	Illinois Route 31 (Batavia Ave.) over Ditch 0.05 mi s/o Fargo Blvd.				
Date:	Tuesday, May 28, 2019				
Time:	2:30 P.M 3:30 P.M.				
Place:	Illinois Department of Transportation Programming Conference Room / 4 th floor 201 W Center Court Schaumburg, IL 60196				
Attendees:	Carlos Feliciano Melissa Au Moe Kawash Perry Masouridis Ahmad Rashidianfar Brian Schiber Richard Babica	IDOT Bureau of Programming – P&ES IDOT Bureau of Programming – P&ES IDOT Bureau of Programming – P&ES IDOT Bureau of Programming – Hydraulic IDOT Bureau of Programming – Hydraulic City of Geneva City of Geneva			

The purpose of the meeting was to present IDOT's proposed improvement at Illinois Route 31 (Batavia Avenue) over Ditch, 0.05 miles south of Fargo Boulevard., located in the City of Geneva in Kane County.

The area surrounding the improvement is mostly composed of residential and commercial properties to the west and north. The Fabyan Forest Preserve is located to the east and is composed of a farm, greenhouses, windmill, Japanese Gardens, arbors and grotto, and pools and ponds. The Fabyan Forest Preserve was once part of the large country estate of George and Nelle Fabyan in the early 1900's developed into an estate called "Riverbank". In 1907, the Fabyans contracted Frank Lloyd Wright to redesign the farmhouse into a larger home they called "The Villa". After the Fabyans passed in 1936 and 1939, the Forest Preserve District of Kane County purchased 235 acres of the estate and created the preserve. In 1979 The Windmill was listed on the National Register of Historic Places and in 1984 The Villa was also listed.

Illinois Route 31 (Batavia Ave) is functionally classified as a Minor Arterial under the jurisdiction of the Illinois Department of Transportation (IDOT), is not designated as a Strategic Regional Arterial Route (SRA) and is not part of the National Highway System (NHS). Illinois Route 31 is not a designated truck route, and it is not recommended as a bicycle route on neither the Illinois Official Bicycle Map nor Chicagoland Bicycle Federation Map.

Illinois Route 31 has a cross section of one lane in each direction with a painted median and a northbound left turn lane to Fargo Blvd. The posted speed limit is 40 mph. The existing ADT along IL Route 31 is 9,550 (2017). There is existing sidewalk along the west side of IL Route 31, continuous curb and gutter on the west side, and intermittent curb and gutter on the east side.

A-7.1

Meeting Minutes May 28, 2019 Page 2

The existing structure carrying Illinois Route 31 over an unnamed ditch (0.05 miles south of Fargo Blvd) is a 36" – 48" masonry arch culvert. The culvert is estimated to be 100-125 years old. The existing culvert's last inspection in 2017 noted that it was in reasonably good shape underneath IL Route 31 but the west end underneath the sidewalk, west of the roadway, has completely collapsed. According to the property owner adjacent to the culvert, the collapse of the end of the masonry arch culvert occurred over 17 years ago. The collapse was temporarily resolved using steel plates. The sidewalk over the structure does not appear to be in imminent danger of collapse although it is being undermined and is currently in a partially vaulted condition. In addition, at some point the culvert was extended on the east end using multiple CMPs, the smallest 3' in diameter. The drainage appears adequate during normal flow events, but the property owner mentioned that overland flow conveyed by this culvert is occasionally enough to submerge the end of the culvert with several feet of water.

The proposed scope of work is anticipated to consist of culvert replacement. It was initially recommended in 2017 by IDOT's Bureau of Maintenance to replace only the western 10 feet of the culvert that collapsed under the sidewalk. However, since 2017 the culvert has continued to deteriorate and IDOT's Hydraulics Unit recently inspected the culvert and stated it was in progressing poor condition. IDOT's Hydraulics Unit also ran some hydraulic models and the culvert itself has drainage capacity issues. Therefore, a complete removal and replacement of the culvert seems to be the best solution. The scope of work also includes sidewalk removal and replacement as well as providing ADA compliant curb ramps within the project limits. Since there are no existing bicycle accommodations at this location, the City stated they were not interested in providing any with the improvement and concur with just the proposed sidewalk. An on-site meeting with IDOT, the Kane County Forest Preserve, and City of Geneva will take place on May 30, 2019.

Also mentioned in the meeting was construction staging. It is likely that a detour may be required since the existing culvert is in poor condition and stage construction may not be feasible. If a detour is utilized, Fargo Boulevard may need to be closed during this time. The City officials were in agreement with the reasons for a potential detour. Further coordination will occur as details are developed.

The City of Geneva is planning a city-wide drainage study as well, but they do not anticipate starting the study until mid-August 2019.

By: Carlos A. Feliciano / Melissa Au / Moe Kawash – IDOT



Bureau:	Programming	Section: Project & Environmental Studies			
Project/Topic:	IL 31 over Ditch (0.05 miles s/o Fargo Blv	d)			
Date:	May 28, 2019				
Time:	2:30 pm				
Location:	IDOT District 1, Programming Conference	e Room			
		The Million I			

	Attendees	Representing	Phone Number	Email Address
1.	Moe Kawash	IDOT-Programming	847-705-4086	Mohummed. Kowers @illinois
2.	Melissa An	1DOT- Programming	847-705-4074	Helissa. Ancillinois.gov
3.	RICH BABICA	CITY OF GENEUA	847-232-1501	RBABICA @ GENIVA.IL. US
4.	BRIAN SCHIBER	11	630-232-1501	BSCHIBERCGENEVA.IL.US
5.	REPERT MASOURIDIS	IDOT PROG HYD	847-705- 4474	eleftherios. MASouridis Eillinois.gov
6.	AHMAD RASHIDIANGAR	1DOT/PROG./HYD.		ahmad. rashidiantar @ illinois gov CARLOS, FELICIANO @ 1121005
7. (CARLOS FELICIANO			CARLOS, FELICIANO @ ILLING'S.
8.		, ,	10 0	
9.				
10.				
11.				
12.				
13.				
14.				
15.				
16.				
17.				
18.				
19.				
20.				
21.				
22				

MINUTES OF MEETING

Subject:	Illinois Route 31 (Batavia Ave.) over Ditch 0.05 mi s/o Fargo Blvd.			
Date:	Thursday, May 30, 2019			
Time:	2:30 P.M 4:00 P.M.			
Place:	Fabyan Villa Museum – Forest Preserve District of Kane County 1925 S. Batavia Ave. Geneva, IL 60134			
Attendees:				
	Carlos Feliciano	IDOT Bureau of Programming – P&ES		
	Melissa Au	IDOT Bureau of Programming – P&ES		
	Moe Kawash	IDOT Bureau of Programming – P&ES		
	Ahmad Rashidianfar	IDOT Bureau of Programming – Hydraulics		
	Zach Tegge	Forest Preserve District		
	John Goreth	Forest Preserve District		
	Ken Anderson	Forest Preserve District		
	Jeremy Jensen	Forest Preserve District		
	Brian Schiber City of Geneva			
	Richard Babica	City of Geneva		

The purpose of this on-site meeting was to present IDOT's proposed improvement at Illinois Route 31 (Batavia Avenue) over Ditch, 0.05 miles south of Fargo Boulevard, located in the City of Geneva in Kane County to the Kane County Forest Preserve.

The area surrounding the improvement is mostly composed of residential and commercial properties to the west and north. The Fabyan Forest Preserve is located to the east and is composed of a farm, greenhouses, windmill, Japanese Gardens, arbors and grotto, and pools and ponds. The Fabyan Forest Preserve was once part of the large country estate of George and Nelle Fabyan in the early 1900's developed into an estate called "Riverbank". In 1907, the Fabyans contracted Frank Lloyd Wright to redesign the farmhouse into a larger home they called "The Villa". After the Fabyans passed in 1936 and 1939, the Forest Preserve District of Kane County purchased 235 acres of the estate and created the preserve. In 1979 The Windmill was listed on the National Register of Historic Places and in 1984 The Villa was also listed.

Illinois Route 31 (Batavia Ave) is functionally classified as a Minor Arterial under the jurisdiction of the Illinois Department of Transportation (IDOT), is not designated as a Strategic Regional Arterial Route (SRA) and is not part of the National Highway System (NHS). Illinois Route 31 is not a designated truck route, and it is not recommended as a bicycle route on neither the Illinois Official Bicycle Map nor Chicagoland Bicycle Federation Map.

Illinois Route 31 has a cross section of one lane in each direction with a painted median and a northbound left turn lane to Fargo Blvd. The posted speed limit is 40 mph. The existing ADT along IL Route 31 is 9,550 (2017). There is existing sidewalk along the west side of IL Route 31,

A-7.4

Meeting Minutes May 30, 2019 Page 2

continuous curb and gutter on the west side, and intermittent curb and gutter on the east side. There is a driveway just south of the culvert that is for staff use only but, they mentioned that people with disabilities are directed to use this entrance to view the Villa, as the other entrance is not ADA accessible due to stairs.

The existing structure carrying Illinois Route 31 over an unnamed ditch is a $36^{\circ} - 48^{\circ}$ masonry arch culvert. The existing culvert was in reasonably good shape underneath IL Route 31 but the west end underneath the sidewalk, west of the roadway, has completely collapsed. According to the property owner adjacent to the culvert, the collapse of the end of the masonry arch culvert occurred over 17 years ago. The collapse was temporarily resolved using steel plates. The sidewalk over the structure does not appear to be in imminent danger of collapse although it is being undermined and is currently in a partially vaulted condition. There's a manhole junction box on the east side of the roadway where the stone arch culvert ties into. At some point the culvert was extended east of this structure using multiple CMPs, the smallest 3' in diameter. This extension was presumably installed by the Kane County Forest Preserve due to the deterioration of the eastern slope wall. These extensions have very steep slopes which in conjunction with the amount of water coming from the west create high speed water flow that likely leads to erosion issues downstream. It may be possible to repair the culvert up to the junction chamber on the east parkway but that would not address the stone wall that's noted by the Forest Preserve as nearing collapse or the stream erosion issues noted by the Kane County Forest Preserve on the Fabyan Villa Estate. At the meeting the Kane County Forest Preserve was open to requesting their board to donate easements needed to replace their culvert and fix the stone wall.

It was initially recommended in 2017 by IDOT's Bureau of Maintenance to repair the culvert and replace only the western 10 feet of the culvert that collapsed under the sidewalk. However, since 2017 the culvert has continued to deteriorate and IDOT's Hydraulics Unit recently inspected the culvert and stated it was in poor condition. IDOT's Hydraulics Unit also ran hydraulic models and noted that the culvert itself has capacity issues and high water velocities due to the constricted space in the eastern additions and the amount of attributable area coming into the structure. Therefore, the improvement will likely be up-scoped from culvert repair to replacement due to the deterioration and stream erosion issues. The scope of work also includes providing ADA compliant curb ramps within the project limits. It is likely that a detour will be required since the existing culvert is in poor condition and stage construction may not be feasible. If a detour is utilized, Fargo Boulevard may need to be closed during this time and there is a possibility that the driveway just south of the culvert into The Villa may need to be closed as well.

Also mentioned in the meeting was the likely need for a Section 4f DeMinimis and a Section 106 Report given that the scope of work may have impacts on the recreational features of the Forest Preserve as well as the potential land acquisition adjacent to a property registered in the National Register of Historic Places. Replacing the culvert may affect the operations of the tours through the detour, easements for the replacement, and impacts to the stone wall along the property. The Kane County Forest Preserve was not aware of a masonry expert that they could use to build the stone wall in the same way it was originally built by Col. Fabyan when he developed the estate. The Department may be able to salvage the existing stone and reuse it to build a similar wall if it doesn't collapse before the improvement goes to construction. There is a sinkhole that is compromising the integrity of the stone wall which may lead the walls collapse as the Kane County Forest Preserve noted that a tree is likely helping the wall stay up. Meeting Minutes May 30, 2019 Page 3

The Department will continue their preliminary studies to determine whether the culvert can be repaired or replaced and will coordinate with the Kane County Forest Preserve regarding easements, a Section 4f DeMinimis Report, and a Section 106 Report as they are developed.

By: Carlos A. Feliciano / Melissa Au / Moe Kawash – IDOT

MEETING MINUTES

Subject: Date: Time: Place: Attendees:	IL 31 (Batavia Ave.) over Ditch, 0.05 mi s/o Fargo Blvd September 19, 2022 12:00 PM – 1:00 PM Virtual WebEx Meeting		
	Carlos Feliciano	IDOT Bureau of Programming – P&ES	
	Melissa Au	IDOT Bureau of Programming – P&ES	
	Karla Sanchez	IDOT Bureau of Programming – P&ES	
	Perry Masouridis	IDOT Bureau of Programming – Hydraulics	
	Ahmad Rashidianfar	IDOT Bureau of Programming – Hydraulics	
	Kevin Olson	IDOT Bureau of Programming – Hydraulics	
	Steve Mastny	IDOT Bureau of Maintenance	
	Jennifer-Rooks Lopez	Kane County Forest Preserve	
	Rich Babica	City of Geneva	
	Brian Davids City of Geneva		
	Bob VanGyseghem	City of Geneva	

1. General Discussion

The purpose of the meeting was to discuss the proposed improvements, cost participation and maintenance responsibilities, and right-of-way requirements for the proposed culvert improvement in the City of Geneva (City). This was the second meeting with the City and the Forest Preserve District of Kane County (FPDKC) to discuss the IL 31 over Ditch improvement.

2. Discussed Items

i. <u>Project Overview:</u>

The Department introduced the project and discussed the preliminary scope of work which is to remove and replace the existing 4' masonry arch culvert with a 5'x4' box culvert approximately 92' in length. There is an existing masonry wall along the Fabyan Forest Preserve on IL 31 that is presumed to have been built by Colonel Fabyan. The existing and proposed culverts lie beneath the existing masonry wall and avoidance of the resource is not feasible. The wall sits on top of a FPDKC culvert that connects to IDOT's culvert. The wall is currently slanted and falling due to settlement on the Forest Preserve's property as well as due to the wall's own deterioration. The FPDKC had previously requested the replacement of their culvert to improve drainage and reduce erosion along the creek on their property. This will require the replacement of the masonry wall over the culvert. Approximately 20 feet of the limestone wall will need to be removed and replaced in accordance with its historic features by corresponding specialists. The Department asked the FPDKC if they had a specific contractor who replaces the wall according to its historic features. The FPDKC stated they did not. However, it was mentioned that the FPDKC had a wall analysis performed and a copy of the report would be forwarded to the Department.

ii. Cost Participation

The next items discussed were cost participation and maintenance responsibilities. Carlos stated that the Department would remove and replace the culverts beneath IL 31 and the masonry wall as well at the Department's cost but the eastern most culvert, headwall, and the masonry wall would be the FPDKC's maintenance responsibility after construction. The FPDKC agreed to these maintenance responsibilities.

The Department also discussed the proposed storm sewers on the west side of IL 31 which will also be installed at the Department's cost but will be the City's maintenance responsibility after construction which the City agreed to. The Department also mentioned that the proposed sidewalk on the west side of IL 31 would be the City's maintenance responsibility as well and the City agreed.

iii. Right-of-Way

The final items discussed were the right-of-way and easements the Department will require for the culvert replacement. The proposed improvements will require ROW and temporary easements (TE) from 2 parcels on the west side of IL 31 in addition to permanent easements (PE) and temporary easements (TE) on the east side of IL 31 from the FPDKC. Carlos showed the ROW plan view exhibit and mentioned that the Department would need to extend the PE as drawn on the exhibit approximately 10' past the driveway on the east side of IL 31 for construction purposes and maintenance work. The easements are required for proposed drainage work, grading work, the construction of the proposed culverts, for future maintenance of the culvert, to provide access for construction equipment, and for the construction of the rip rap apron. The FPDKC requested a copy of the updated ROW exhibits to review with their Board of Commissioners.

The Department also mentioned that they will need a formal "concept" signature as concurrence to the Section 4f by the FPDKC when the final Section 4f letter is sent. By signing, the FPDKC is not agreeing to the easement transfer but rather that the Department followed the Section 4f process under Federal regulation. This is one of the items needed to obtain Design Approval for the Department's project and to move on to obtain the Land Acquisition Plat and land documents in Phase II that would require the Commission's approval to make the transfer official.

iv. Next Steps:

The Department will prepare and send Letters of Intent (LOI) which discuss cost participation and maintenance responsibilities to the FPDKC and the City.

The FPDKC will send a copy of the masonry wall analysis to the Department.

Prepared By: IDOT – Carlos Feliciano/Melissa Au/ Karla Sanchez

MEETING MINUTES

Subject: Date: Time: Place:	IL 31 (Batavia Ave.) over Di December 13, 2022 11:00 AM – 12:00 PM Virtual WebEx Meeting	tch, 0.05 mi s/o Fargo Blvd
Attendees:	Virtual WebLA Weeting	
	Carlos Feliciano Melissa Au Karla Sanchez	IDOT Bureau of Programming – P&ES IDOT Bureau of Programming – P&ES IDOT Bureau of Programming – P&ES
	Jennifer-Rooks Lopez	Kane County Forest Preserve

1. General Discussion

This was the third meeting with the Forest Preserve District of Kane County (FPDKC) to discuss the IL 31 over Ditch improvement. The purpose of the meeting was to discuss the proposed easements along with the Letter of Intent and Section 4(f). The FPDKC also asked for clarification on their maintenance responsibilities.

2. Discussed Items

i. <u>Project Overview:</u>

The Department introduced the project and discussed the preliminary scope of work which is to remove and replace the existing 4' masonry arch culvert with a 5'x4' box culvert approximately 92' in length. There is an existing masonry wall along the Fabyan Forest Preserve on IL 31 that is presumed to have been built by Colonel Fabyan. The existing and proposed culverts lie beneath the existing masonry wall and avoidance of the resource is not feasible. The wall sits on top of a FPDKC culvert that connects to IDOT's culvert. The wall is currently slanted and falling due to settlement on the Forest Preserve's property as well as due to the wall's own deterioration. The FPDKC had previously requested the replacement of their culvert to improve drainage and reduce erosion along the creek on their property. This will require the replacement of the masonry wall over the culvert. Approximately 20 feet of the limestone wall will need to be removed and replaced in accordance with its historic features by corresponding specialists. The Department asked the FPDKC if they had a specific contractor who replaces the wall according to its historic features. The FPDKC stated they did not. However, it was mentioned that the FPDKC had a wall analysis performed and a copy of the report would be forwarded to the Department.

ii. Permanent Easement

The FPDKC requested clarification on the Department's need for the proposed permanent easement as well as the change in easement acreage. The permanent easement is needed for future access and culvert maintenance. If the FPDKC required assistance in the future for culvert maintenance or inspection, the Department would need the permanent easement in order to enter the FPDKC's property. Without this permanent

A-7.9

easement, any major issue such as blockage in the culvert would be FPDKC's responsibility. The FPDKC agreed to the proposed permanent easement.

iii. Next Steps

The level of clearance needed in the permanent easement during construction is still to be determined. The area near the culvert is fairly heavily wooded and thus the Department will have to determine what kind of access is needed.

The Department will prepare and send the final Section 4(f) Report and further assess what clearance is needed.

Prepared By:

IDOT – Carlos Feliciano/Melissa Au/ Karla Sanchez

IL 31 over Ditch 0.05 mi s/o Fargo Boulevard City of Geneva Kane County, IL

A-8 OTHER RESOURCE INFORMATION





United States Department of the Interior National Park Service

National Register of Historic Places Inventory—Nomination Form

For MPS can only received Cate entered

Continuation sheet: Geographical Data

Item number

10

and the west is 142' from the west foundation of the villa. These boundaries were selected to include the stone wall and entry gate on the west boundary which runs parallel to Illinois Rt. #31. The other boundaries were selected to permit an adequate amount of open space around this large house even after the verandas are reconstructed, while excluding most of the other structures and artifacts surrounding it on the Fabyan (Estate) Forest Preserve.



United States Department of the Interior

NATIONAL PARK SERVICE WASHINGTON, D.C. 20240

IN REPLY REFER TO:

EE | 1 |984.

The Director of the National Park Service is pleased to inform you that the following properties have been entered in the National Register of Historic Places beginning February 5, 1984 and ending February 11, 1984. For further information call (202) 343-9552.

STATE, County, Vicinity, Property, Address, (Date Listed)

CALIFORNIA, Los Angeles County, Lloyd, Harold, Estate (Greenacres), (02/09/84)

ILLINOIS, Adams County, Quincy, One Thirty North Eighth Building, 130 N. 8th St. (02/09/84) ILLINOIS, Cook County, Chicago, Conway Building, 111 W. Washington St. (02/09/84) ILLINOIS, Cook County, Chicago, Loucks, Charles N., House, 3926 N. Keeler Ave. (02/09/84) ILLINOIS, Cook County, Wilmette, Linden Avenue Terminal, 330 Linden Ave. (02/08/84) ILLINOIS, Kane County, Geneva, Fabyan Villa, 1511 S. Batavia Ave. (02/09/84) ILLINOIS, Will County, Lockport vicinity, Fitzpatrick House, IL 53 (02/09/84) IN DIANA, Hendricks County, Danville, Wilson-Courtney House, 10 Cartersburg Rd. (02/09/84) IN DIANA, Huntington County, Huntington, Hotel LaFontaine, 200 W. State St. (02/09/84) IN DIANA, Tippecanoe County, Lafayette, Waldron-Beck House and Carriage House, 829 N. 21st St. MINNESOTA, Hennepin County, Minneapolis, Chadwick, L.L., Cottages, 2617 W. 40th St. (02/09/84) MINNESOTA, Hennepin County, Minneapolis, Wesley United Methodist Church, 101 E. Grant St. (02/09/84) MINNESOTA, Ramsey County, St. Paul, Arlington Hills Library (Carnegie Libraries of St. Paul TR), MINNESOTA, Ramsey County, St. Paul, Riverview Branch Library (Carnegie Libraries of St. Paul TR), 1 E. George St. (02/10/84) MINNESOTA, Ramsey County, St. Paul, St. Anthony Park Branch Library (Carnegie Libraries of St. Paul TR), 2245 W. Como Ave. (02/10/84) MINNESOTA, St. Louis County, Duluth, Fitger Brewing Company, 600 E. Superior St. (02/09/84) MISSOURI, Atchison County, Rock Port, Dopf, John Dickinson, Mansion, 407 Cass St. (02/08/84) MONTANA, Flathead County, Apgar, Bull Head Lodge and Studio, off Going-to-the-Sun-Rd. (02/06/84) NEW JERSEY, Atlantic County, Atlantic City, Segal Building, 1200 Atlantic Ave. (02/09/84) NEW MEXICO, Bernalillo County, Albuquerque, Anaya, Gavino, House (Albuquerque North Valley NEW MEXICO, Bernalillo County, Albuquerque, Barela, Adrian, House (Albuquerque North Valley MRA), 7618 Guadalupe Trail, NW (02/09/84) NEW MEXICO, Bernalillo County, Albuquerque, Candelarias Chapel-San Antonio Chapel, 1934 NEW MEXICO, Bernalillo County, Albuquerque, Chavez, Juan de Dios, House (Albuquerque North NEW MEXICO, Bernalillo County, Albuquerque, Chavez, Juan, House (Albuquerque North Valley MRA),

NPS Form 10-900 (3-82)

United States Department of the Interior National Park Service

National Register of Historic Places Inventory—Nomination Form

JAN

For NPS use only

received

date entered

OMB No. 1024-0018 Exp. 10-31-84

- 9 1984

See instructions in How to	Complete National Register Forms
Type all entries—complete	applicable sections

1. Nam	FABYAN VI	LLA ALLA	, ground at atus	to uptill sol ovia
historic	🧹 Fabyan Vi	lla	Cents Jolie 1	Georgetten allen oor
and/or common	Fabyan Mu	seum	stivite and , star	NOTE SEPTER OF OWN
2. Loca	ation Fabyan	Forest Preserve	into all the out-	FRANCIES AND AND A
street & number	1511 S. Batavi	a Avenue, Rt. 31	(Ill. State Hyr	Not for publication
city, town	Geneva	N/A vicinity of C	ongressional Di	istrict #14
state	Illinois cod	e 0/2.county K	ane	code 089
3. Clas	sification	an Up, asbelltop	isd al saillor	shi lo elyza edT
Category district X building(s) structure site object	Ownership X public private both Public Acquisition in process being considered N/A	Status X occupied unoccupied work in progress Accessible X yes: restricted X yes: unrestricted no (see add.)	Present Use agriculture commercial educational entertainment government industrial military	_X museum park private residence religious scientific transportation other:
4. Own	er of Prope	NOTE SHEER STRAMPSON	evizences en	to then ramer and
PEAM		eserve Commission Vernment Center Ave.	Kane Coun	p Elfstrom, Pres. ty Forest Preserve Committee
city, town	Geneva	vicinity of	state	Illinois 60134
5. Loca	ation of Leg	al Descriptio	nolvin al 100	l'i buvora edT Lajiliju bus llaja
courthouse, regi	stry of deeds, etc. Kane	e County Governmen	nt Center - Rec	order's Office
street & number	1 To shadan 719	S. Batavia Ave.	adi Pioleon bi Nort obscurg	and anoiosure the
city, town	Gene		state	Illinois 60134
6. Rep	resentation	in Existing S	Surveys	On the Fire's
title Prepare	of Historic Stru d by Ill.Histor pt. of Conserva	actures in Kane Co ic Struct has this prop tion	been determined el	the second s
date Octobe	r, 1972	To moor Jialew	federal sta	te county local
depository for su	urvey records Geneva	Public Library -	listed under G	eneva in Kane County

A-8.3

state

Illinois

Geneva

7. Description

Condition		Check one	
X good to	<pre> deteriorated ruins unexposed</pre>	unaltered	

X original site moved date NA

Describe the present and original (if known) physical appearance

The Fabyan Villa is a country house designed in 1907 by Frank Lloyd Wright for George Fabyan, a prosperous Chicago cotton trader, for his extensive Fox River estate in Geneva, Illinois. Incorporating a smaller previously existing structure, the three story frame house features unique Wrightian decorative elements which stand out in a matrix of details which Wright used repeatedly during this period. Because the Villa has not suffered a long series of owners, its architectural details are in excellent condition and missing features can be repaired relatively inexpensively and authentically with the help of the extensive documentation available.

Basically cruciform in plan, this large (over 5000 sq. ft.) structure incorporates an earlier house on its north and west sides. Wright's preliminary drawings for the Villa (photos 19,20,21) delineate the previously existing structure which probably dictated the gabled roof line of the Villa. This roofline, unusual for Wright, probably inspired the highly original decorative details which distinguish the house. Very broad eaves, stuccoed and banded with several elevations of wood trim emphasize the roof form. The angle of the roofline is taken up, embellished decoratively and used throughout the house. A simple polygonal design echoing the central lines of the house is used on numerous pillars. Wright's decorative ingenuity is particularly evident in the five sets of second story windows which are based on variations of this theme (photos 15,17,18). Set in a stucco surface banded with elaborate woodwork, details in their double glazing create a different effect inside and out, as though Wright had a surplus of ideas for this house. These elegant effects were originally enhanced by an exterior color scheme wherein the windows themselves were light colored and the remainder of the decorative woodwork dark (photos 2,3,4).

Clapboard sides the exterior of the house from which verandas originally projected on the north, south and east sides (photos 2,3,4). These were anchored by massive concrete piers (the two on the east, extant) topped by rectangular planters. The foundation remains for a spindle fence wall (partially remaining) extending south from the west wing of the house (photo 2).

The ground floor is divided into five large and four small rooms for staff and utilitarian functions (photo 19). This area is in poor condition and the original exterior entrance has been hidden partially by an enclosure for a spiral fire escape staircase added in 1979. Removing the staircase and enclosure could restore the original appearance with few repairs. Recent heating duct work obscures the living quarter nature of this floor. New heaters and extra florescent lighting are visible on the first floor as well.


On the first floor, the original butler's pantry with its copper sink and fittings is intact. It adjoins the kitchen whose wooden floor is framed by red tile on the periphery. The task of refinishing the walls, floor and woodwork of the kitchen and pantry to their original condition and colors has been accomplished largely by volunteer labor. The first floor bedroom is more like other Wright rooms of the period than any other in the house. The woodwork, window seat and shape of the fireplace are similar to those in the nearby Gridley house of the same year; the walls were originally covered in a woven grass cloth of which a

(continued) A-8.4

NPS Form 10-900-4 (3-82) OMB No. 1024-0018 Exp. 10-31-84

United States Department of the Interior National Park Service

National Register of Historic Places Inventory—Nomination Form



Continuation sheet	DESCRIPTION	Item number 7	Page 2

small amount remains. Leaded diamond paned windows repeat symetrically those on the west side of the living room as well as its window seat. From the ceiling project great hooks which supported a hanging bed, a reminder of the Fabyans who had other hanging furniture. Oak furniture built for the room remains. Off this bedroom is a luxurious 1907 bathroom containing original sink, sitzbath, watercloset and an unconventional round shower surrounded by concrete walls cast with exposed mica as a decorative element. As far as we have been able to determine, the Fabyan Villa is the only place where Wright used this aggregate.

Of the four fireplaces, the two in the new wing are Frank Lloyd Wright originals, whereas the other two are Wrightian modifications (photo 13). None are of the Roman brick Wright used so extensively. Great beams decorate the ceiling of the living room. The dining room, decorated and separated from a hall formed by a low spindle screen, adjoins a large porch which overlooks the Fox River on the east.

A roofed entryway leads to a heavy oak door, split, Dutch style. The entryroom has a closet, built-in mirror and bench. Adjoining the kitchen is a less formal entryroom. Ice for the icebox was delivered directly to the kitchen through a special small door which can still be seen. The woodwork (string coursing, base boards and corner finishing), oak on the first floor and fir in the kitchen, pantry, ground and second floors,

is similar to that of other nearby Wright homes comtemporary with it, and is in excellent condition. Most of the period light fixtures are in place.

A door now encloses the main staircase to the second floor, and paneling encloses the top of the staircase which previously opened to a grand second floor hall. Combination aluminum windows (photo 12) have replaced the paned casement windows of the wood shingled second floor porch (originals, extant). All of these elements could simply be removed to accomplish restoration.

The striking windows described earlier dominate the three main rooms of the second floor, (photos 15,17,18). Beneath the east and west windows of both the north and south rooms are window seats indicated in a Wright detail drawing (#22). Additional visual interest is added by the ceiling lines which conform to the gabled roof. These rooms are both the most beautiful and original in the house.

The Villa sits high on a 245 acre site (map 2) to which George and Nelle Fabyan, the original owners, made many interesting additions, including a Dutch Windmill (a National Register listing) across the river, a Japanese garden (largely restored), houses for workers, and various structures in classical and Egyptian styles. Across Route 31 is the Riverbank Acoustical Laboratory built by Fabyan to support research in cryptography, sound and architectural acoustics.

8. Significance

Period prehistoric 1400–1499 1500–1599 1600–1699 1700–1799 1800–1899 X 1900–1907	Areas of Significance—C archeology-prehistoric archeology-historic agriculture X architecture art commerce communications	community planning conservation economics education engineering exploration/settlement industry invention	Iandscape architecture law literature military music philosophy politics/government	religion science sculpture social/ humanitarian theater transportation other (specify)
---	--	---	---	---

Specific dates March 25, 1907 Builder/Architect Frank Lloyd Wright

Statement of Significance (in one paragraph)

The Fabyan Villa was designed by Frank L. Wright at the height of his Prairie House period. The smaller previously existing structure around which it was built posed constraints upon the architect but also seemed to have inspired highly original decorative details which provide a rare opportunity to analyse Wright's creative genius at work. At the same time the Villa shares many elements with other Wright homes contemporary with it...elements which may be construed as basic fabric of a Wright Prairie House and interesting as such. Wright received this commission from George Fabyan, a colorful and interesting personality whose employment of one of the most innovative architects of the day was consistent with the wide ranging interests he pursued and supported on his large estate surrounding the Because the Villa was acquired by the Kane County Forest Preserve Villa. District in 1939 after the death of the Fabyans', it has been spared the modifications of a string of successive owners interested in modernization. It preserves the remains of a prosperous 1907 lifestyle as well as a piece of significant architecture.

Wright began the Fabyan project with a gable roofed el-shaped frame house in place. His addition created a familiar cruciform plan emphasized horizontally by three sweeping verandas. The gabled roof seemed to have inspired a new element in Wright's decorative repetoire; a collection of beautiful peaked window designs which repeat and embellish the roof line. A six sided polygonal design emerges in these windows and is repeated on the pillars throughout. Interestingly, this motif emerged more tentatively in the 1906 Beachy house, also gable roofed and incorporating an earlier structure, but housing conventional rectangular windows under the roofline. The clapboard siding, perhaps an inheritance from the earlier house, is unusual for Wright at this period, and the rectangular spindles he used on the verandas and fence wall hearken back to his works of a decade earlier such as his clapboard sided Chicago Avenue houses in Oak Park.

Within the Villa on the first floor emerge more familiar Wrightian formulae. Walls which have never had their stained plaster painted reveal an ochre color Wright often favored. The spindle pierced staircase copies that of nearby Hoyt house of a year earlier. The dropped spindle wall which creates a hallway between the kitchen and dining room is a variation on a favored format. The woodwork details are the same as those of the Gridley house and could have been produced at the same time at the same mill.

Fortunately the house preserves, complete, a luxurious 1907 bathroom whose unusual circular shower is lined with an innovative concrete aggregate. The pantry with its copper sink and fittings and servants call box gives an idea of how the Fabyans lived.

George Fabyan, who engaged Wright to construct the Villa also had Wright remodel and add to a large Italianate house on the estate to serve as the Fox Valley Country Club, a \$7000 project. This enthusiastic client hired an

9. Major Bibliographical References

Darlene Larson and Laura Hiebert, <u>Geneva</u>, <u>Illinois...A</u> <u>History of Its</u> <u>Times and Places</u>-Chapter: "The Fabyan Legacy". Geneva Public Library Geneva Public Library District-Publisher, 1977, (and sources quoted therein). (See continuation sheet)

10. Geographical Data

Quadrangle scale
Zone Easting Northing
$\begin{array}{c} \bullet \begin{bmatrix} 1 \\ 1 \end{bmatrix} \begin{bmatrix} 1 \\ 1$
acreage consists of a rectangular plo uth boundary is 61.5' from the south boundary is 43.8' from the north found y is 59.25' from the east foundation
ng state or county boundaries (lower entry (cont
county code
county code
date October 5, 1983 312-232-2378 telephone 312-232-2273
state Illinois
vation Officer Certification
s: ocal
National Historic Preservation Act of 1966 (Public Law 89- tional Register and certify that it has been evaluated tional Rark Service.
tional Register and certify that it has been evaluated
tional Register and certify that it has been evaluated tional Rark Service.
tional Register and certify that it has been evaluated tional Rark Service. date /2/30/83

NPS Form 10-900-a (3-82)			OMB No. 1024-0018 Exp. 10-31-84
National Park S	Department of the li ervice Register of Hi —Nomination	storic Place	S received date entered
Continuation sheet	SIGNIFICANCE	Item number 8	Page 2
		of the second	

architect who complimented his own progressive interests. Settling in Geneva in 1905 after earning a fortune in the textile industry, Fabyan and his wife, Nelle, developed "Riverbank", as their estate became known, into a lively, scientific, commercial and cultural community.

In 1913, Fabyan founded Riverbank Laboratories (whose buildings are across Route 31 west of the Villa) where important acoustical research began under Wallace Sabing, later Paul Sabine, and continues to this day. He supported research in cryptology, and when World War I erupted, Riverbank was the only place in the country where work on codes was being done. Patriotically, Fabyan made his facilities available to the United States government which trained at least one hundred members of the U.S. Signal Corps there. Riverbank has a claim as the birthplace of the CIA and is the institution which nurtured the early work of William Friedman, hired initially as a geneticist for the estate. Friedman left Riverbank in 1921 for Washington and in 1930 became the first head of the Signal Intelligence Service. He is credited with leading the task force which broke the Japanese PURPLE code in 1941. Other military efforts were fostered on the estate as well. Col. George Fabyan had served as a diplomat for Theodore Roosevelt during the negotiations which ended the Russo-Japanese War in 1905. He was also an Aide de Camp to Governors Yates and Dunne of Illinois, serving in various capacities.

Frank L. Wright must have been enthusiastic about a client who sought innovative ways of making concrete on the site. The Fabyans hired a fulltime sculptor to ornament the grounds with cast concrete sculptures much of which remains as testimony to their eclectic taste. Horticulture and animal husbandry were also pursued with scientific zeal. Floral greenhouses produced new breeds and were a commercial success. Mrs. Fabyan bred prize winning cattle which also provided dairy products for the entire estate whose employees varied between sixty and one hundred. They also had a poultry business and raised many varieties of pigeons. The Dutch windmill across the river was erected to provide wholesome grain as well as an impressive presence. A private zoo and aviary, Japanese garden and swimming pools added to the quality of life of this lively community where visitors from afar were frequently entertained and towns?folk were welcome, as long as they stayed off the grass!

Today the grass is no longer sacred, but because the County acquired the estate after the death of the Fabyans', the acreage is still open to all and the aura of another age and the grand designs of the Fabyans linger. The Fabyans and their legacy have sparked an interest of a group formed three years ago, "Friends of Fabyan", affiliated with a parent group, Restorations of Kane County. Presently the group is preparing for the rebuilding of the north and south verandas of the Villa which will provide the horizontal underpinnings needed to offset the broad eaved roofline of the house. The group's long range plan is to restore the Villa completely to its 1907-1910 condition and to foster the preservation of this former estate. NPS Form 10-900-a (3-82)

Continuation sheet

United States Department of the Interior National Park Service

National Register of Historic Places Inventory—Nomination Form

For NPS and only received date entered Page 2

OMB No. 1024-0018

Exp. 10-31-84

MAJOR BIBLIOGRAPHICAL REFERENCES -

L. K. Eaton, <u>Two</u> <u>Chicago</u> <u>Architects</u> and <u>Their</u> <u>Clients</u>, M.I.T. Press, Cambridge, Mass. 1969.

Ronald Clark, The Man Who Broke Purple, Little, Brown & Co., Boston, 1977.

Item number

9

James Bamford, The Puzzle Palace, Houghton-Mifflin Co., Boston, 1982.

Who Was Who in America (1897-1942), Vol. 1, p. 380, 1943.

Fox Valley Country Club, Membership Prospectus, circa 1908

National Register Inventory-Nomina	of Hist	oric Plac	es	raceived date entered	
United States Department National Park Service	of the Inte	rior		For NPS see only	
G-82)					

and the west is 142' from the west foundation of the villa. These boundaries were selected to include the stone wall and entry gate on the west boundary which runs parallel to Illinois Rt. #31. The other boundaries were selected to permit an adequate amount of open space around this large house even after the verandas are reconstructed, while excluding most of the other structures and artifacts surrounding it on the Fabyan (Estate) Forest Preserve. WASO Form - 177 ("R" June 1984)

_____ fair

boundary selection

UNITED STATES DEPARTMENT OF THE INTERIOR NATIONAL PARK SERVICE

NATIONAL REGISTER OF HISTORIC PLACES EVALUATION/RETURN SHEET

Fabyan Villa Kane County IL LIN OIS Working No. Fed. Reg. Date: Date Due: _ Action: CCEPT Entered in the RETURN resubmission Metional Register _ nomination by person or local government __REJECT owner objection Federal Agency: appeal request appeal NR decision sample Substantive Review: Reviewer's comments: Recom./Criteria_ Reviewer . Discipline. Date_ _____ see continuation sheet _ technical corrections cited below Nomination returned for: ____ substantive reasons discussed below 1. Name 2. Location 3. Classification Status **Present Use** Category Ownership Accessible **Public Acquisition** 4. Owner of Property 5. Location of Legal Description 6. Representation in Existing Surveys yes no Has this property been determined eligible? 7. Description Check one Check one Condition unaltered original site deteriorated excellent altered moved good - ruins date unexposed Describe the present and original (if known) physical appearance summary paragraph completeness clarity alterations/integrity dates

A-8.11

AL OF THE INTERIOR		
8. Significance	CANNER DAMONTANA	a war w. a.
Period Areas of Significance–Check and justify below	WATIGMAL REGISTER OF	
Specific dates Builder/Architect		
Specific dates Builder/Architect Statement of Significance (in one paragraph)		
summary paragraph		Fabyan I
completeness		Kane Co
Clarity Clarity Control of the P		
 applicable criteria justification of areas checked 		
 justification of areas checked relating significance to the resource 		
C context		
 relationship of integrity to significance justification of exception 		
other		
appeal III Recipion		
news/wsF		
9. Major Bibliographical References		
10. Geographical Data		
	wolad bath analitem to learning the below	
Acreage of nominated property Quadrangle name		
UTM References		
Verbal boundary description and justification		f. Nema
11. Form Prepared By	Gwnarship Swtu Public AcquistGen Acce	074001D
12. State Historic Preservation Officer Certification		
The evaluated significance of this property within the state is:		A. Domini a
nationalstatelocal	n of Legal Description	
Charles in Describe Office description	mation in Existing Surveys	
State Historic Preservation Officer signature		
title date		
13. Other	ang AnaDi	
istie terripine		
Maps Photographs		
□ Other		
Questions concerning this nomination may be directed to		
Signed Dat		
Signed Dat A-8.		dates
	may be continued on an attached sheet	

Missing Core Documentation

Property Name Fabyan Villa County, State Kane, IL

Reference Number 84001128

The following Core Documentation is missing from this entry:

___ Nomination Form

_X__ Photographs (Missing Photograph 19)

USGS Map



FABYAN VILLA Fabyan Forest Preserve Geneva, Illinois 60134 Unknown photographer Date - approx. 1909-1915 Archives-Friends of Fabyan 1102 Dunstan Rd., Geneva, Il.

Northwest view - Camera-SE

#1

1440000



FABYAN VILLA Fabyan Forest Preserve 2. Geneva, Il. 60134 3. Unknown photographer 4. date - approx. 1909-1915 5. archives - Friends of Fabyan 1102 Dunstan Rd., Geneva, Il. 6. West view - camera-E 7. #2



```
    FABYAN VILLA
Fabyan Forest Preserve
    Geneva, Illinois
    Photographer-unknown
    Date - approx. 1910-1920
    Archives-Friends of Fabyan
1102 Dunstan Rd., Geneva, Il.
    SE view - camera-NW
    #3
```



FABYAN VILLA

Fabyan Forest Preserve Geneva, Illinois 60134 Unknown photographer Date - approx. 1915-1925 Archives-Friends of Fabyan 1102 Dunstan Rd., Geneva, Il.

5 cml

Southeast view - Camera-NW

#4

\$



```
FABYAN VILLA
Fabyan Forest Preserve
Geneva, Il. 60134
Darlene Larson, photo.
Sept. 1983
Archives - Friends of Fabyan
1102 Dunstan Rd., Geneva, Il.
NW view - camera-SE
#5
```



FABYAN VILLA

Fabyan Forest Preserve Geneva, Illinois 60134 Staff Davis, photo. Sept. 1983 Archives-Friends of Fabyan 1102 Dunstan Rd., Geneva, Il. East view - camera-W


#6

14000







NW view - camera-SE



West view- camera-E




SW view- camera-NE #10



FABYAN VILLA Fabyan Forest Preserve Geneva, Illinois 60134 Dave Nebel, photo. March, 1980 Archives-Friends of Fabyan 1102 Dunstan Rd., Geneva, Il.

South view - camera N



East view - camera NW #12



lst floor-south bedroom Camera-SE



FABYAN VILLA Fabyan Forest Preserve Geneva, Illinois 60134 Darlene Larson, photo. Sept. 1983 Archives-Friends of Fabyan 1102 Dunstan Rd., Geneva, Il. 1st floor-south bedroom Camera-East





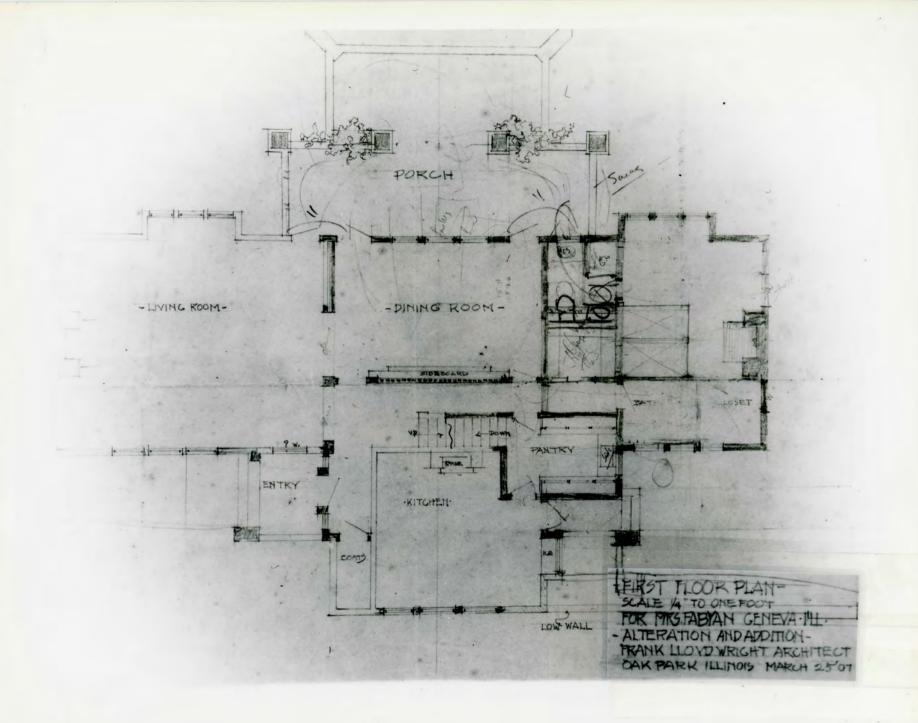
2nd floor-south bedroom Camera-West



2nd floor-south bedroom Camera-East

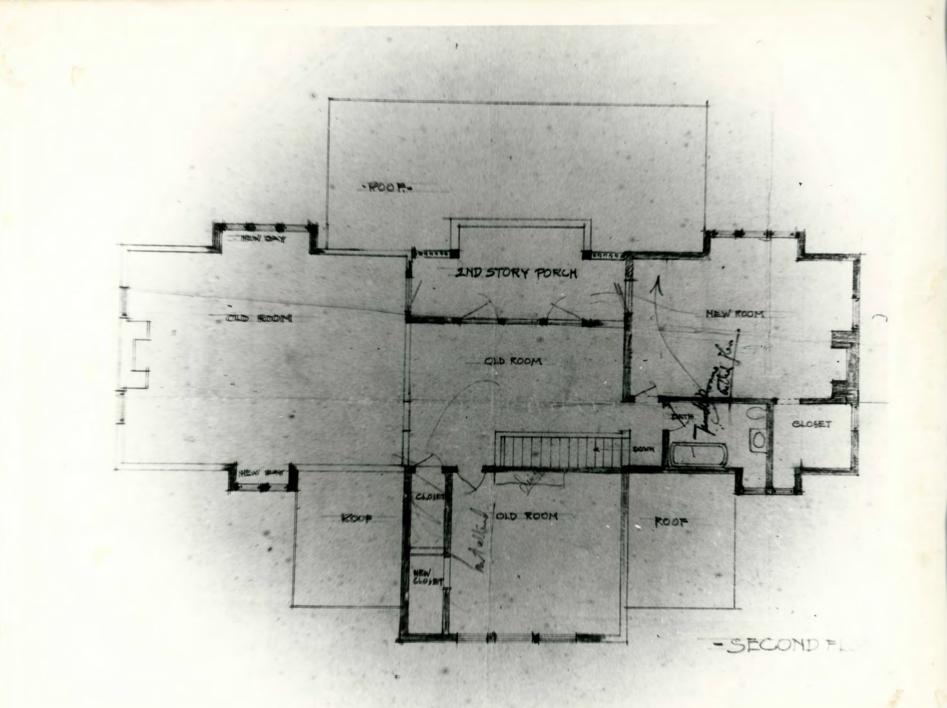


2nd floor- North bedroom Camera-East #18



FABYAN VILLA PRELIMINARY PLANS Frank L. Wright, March 25, 1907 Photographed- Talieson West Scottsdale, Az. 1981 Archives-Friends of Fabyan 1102 Dunstan Rd., Geneva, Il.

lst Floor Plan



FABYAN VILLA PRELIMINARY PLANS Frank L. Wright, March 25, 1907 Photographed - Talieson West Scottsdale, Az.

5-1-1

1981

Archives-Friends of Fabyan 1102 Dunstan Rd., Geneva, Il.

2nd floor plan

